

This is a digital copy of a book that was preserved for generations on library shelves before it was carefully scanned by Google as part of a project to make the world's books discoverable online.

It has survived long enough for the copyright to expire and the book to enter the public domain. A public domain book is one that was never subject to copyright or whose legal copyright term has expired. Whether a book is in the public domain may vary country to country. Public domain books are our gateways to the past, representing a wealth of history, culture and knowledge that's often difficult to discover.

Marks, notations and other marginalia present in the original volume will appear in this file - a reminder of this book's long journey from the publisher to a library and finally to you.

Usage guidelines

Google is proud to partner with libraries to digitize public domain materials and make them widely accessible. Public domain books belong to the public and we are merely their custodians. Nevertheless, this work is expensive, so in order to keep providing this resource, we have taken steps to prevent abuse by commercial parties, including placing technical restrictions on automated querying.

We also ask that you:


- + *Make non-commercial use of the files* We designed Google Book Search for use by individuals, and we request that you use these files for personal, non-commercial purposes.
- + Refrain from automated querying Do not send automated queries of any sort to Google's system: If you are conducting research on machine translation, optical character recognition or other areas where access to a large amount of text is helpful, please contact us. We encourage the use of public domain materials for these purposes and may be able to help.
- + *Maintain attribution* The Google "watermark" you see on each file is essential for informing people about this project and helping them find additional materials through Google Book Search. Please do not remove it.
- + *Keep it legal* Whatever your use, remember that you are responsible for ensuring that what you are doing is legal. Do not assume that just because we believe a book is in the public domain for users in the United States, that the work is also in the public domain for users in other countries. Whether a book is still in copyright varies from country to country, and we can't offer guidance on whether any specific use of any specific book is allowed. Please do not assume that a book's appearance in Google Book Search means it can be used in any manner anywhere in the world. Copyright infringement liability can be quite severe.

About Google Book Search

Google's mission is to organize the world's information and to make it universally accessible and useful. Google Book Search helps readers discover the world's books while helping authors and publishers reach new audiences. You can search through the full text of this book on the web at http://books.google.com/

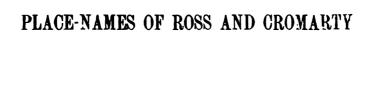
Place Names of Ross & Cromarty.














PLACE-NAMES

OF

ROSS AND CROMARTY

BY

W. J. WATSON

M.A., ABERD.; B.A., OXON.

RECTOR OF INVERNESS ROYAL ACADEMY

Enberness

THE NORTHERN COUNTIES PRINTING AND PUBLISHING COMPANY, LIMITED

EDINBURGH: NORMAN MACLEOD, 25 GEORGE IV. BRIDGE LONDON: DAVID NUTT, 57-59 LONGACRE

1904



PREFACE.

: 7

THE uncertainty and lack of precision which have characterised so much of the work attempted in connection with the study of our Scottish names of places are due chiefly to defective or imperfectly ascertained data. In Lowland districts, where the sole data for names of Celtic origin consist of modern Anglicised forms and old spellings, this uncertainty is largely inevitable: the old Celtic pronunciation, the quantity of vowels, and the quality of consonants must often be matter of But wherever Gaelic is still sheer conjecture. vernacular, or when, as often, genuine Gaelic forms of names occurring in districts once Celtic but now English are procurable, these difficulties are immensely simplified. It will be found that modern Gaelic pronunciation as handed down by unbroken tradition is in the main intensely conservative, whether the names so transmitted are Pictish, Scandinavian, or purely Gaelic in origin. With the aid of these modern Gaelic forms, either alone or supplemented by old written forms, the investigator, given knowledge and experience, should in

most cases be able to arrive at a high degree of accuracy in interpretation. The work is raised from the sphere of conjecture to that of solid scientific enquiry.

In the present work, dealing with the Place Names of Ross and Cromarty, the method thus indicated has been followed throughout. In every case the genuine native Gaelic forms of names have been ascertained with absolute accuracy. In addition, the old spellings found in charters, etc., have been given wherever such were available. The result is that the interpretations offered can be criticised by Celtic scholars in the light of a full knowledge of the data. Incidentally a large number of new and important facts are offered for the consideration of philologists, both in the shape of obsolete Gaelic words rescued from oblivion, and in the treatment in Gaelic of Norse and Pictish names.

An attempt has been made in the Introduction to focus the general results obtained. The opening historical sections, though necessarily much compressed, will, it is hoped, serve to lend perspective. The sections which deal with the formation of Gaelic names and with the Pictish and Norse elements, should afford some not unnecessary assistance to future investigators. The account given of the treatment in Gaelic of the Old Norse vowels

and consonants is a pioneer piece of work which will, I hope, be found generally trustworthy, but may at least be amplified by further research. The collection of facts adduced with regard to traces of the old Celtic Church proves the strength of the hold which that Church took in the North, and indicates the wealth of material that awaits collection. As for the Pictish language, its remains in place names are only beginning to be scientifically considered. Everything so far goes to prove its close affinity to Cymric, but we still desiderate a thorough critical examination of the place names of Dalriada on the one hand and of the Central Highlands on the other, respectively the most Gaelic and the most Pictish of Scottish districts where Gaelic is still spoken.

In collecting materials for this work I have personally traversed all parts of the County except Lewis, and therefore the number of those to whom I am indebted runs to hundreds. But I am under special obligation to Mr Kenneth Mackenzie, Shader, Barvas, both for general information on Lewis names and in particular for permission to make use of a valuable paper on that subject contributed by him to the *Highland News*. To that distinguished Celtic authority, Dr A. Macbain of Inverness, I owe much in friendly criticism and suggestions, especially

on the philological aspect of the names, and he has kindly read all my proofs. I have to acknowledge most valuable, and indeed indispensable assistance generously rendered by the Rev. Charles M. Robertson, who has freely placed at my disposal his unique knowledge of the Gaelic forms of Scottish names of places. The majority of the Gaelic forms contained in the following pages have been independently verified both by him and Valuable assistance has also been received from Mr Donald Mackenzie, Inland Revenue, Bonar-Bridge; Mr John Whyte, Inverness; and from Mr J. Mathieson, H.M. Ordnance Survey, to whose painstaking diligence we shall soon owe a map of Scotland largely purged from those erroneous and misleading forms of names which render the existing O.S. maps useless to philologists.

The complete Alphabetical Index of about 3000 names has been prepared by my colleague, Mr H. F. Robson, with the help of our pupils, and revised by myself.

W. J. WATSON.

Inverness, May, 1904.

CONTENTS.

INTRODUCTION.

SECTION I.—HISTORICAL.	
Physical Features.—Ptolemy's Account.—The Picts.—The Scots.— The Norsemen—in the Isles—on the West Coast—on the East Coast.—English Influence	Page xi.
Section II.—Divisions.	
Ross—Original extent and meaning.—Ergadia Borealis or North Argyle.—Cromarty.—Ardmeanach or Black Isle.—Ferindonald. Ferintosh.—The Five "Quarters."—Parishes.—Hebrides or Innse Gall	xxi.
Section III.—The Basis of Interpretation.	
Modern Pronunciations, English and Gaelic.—Old Written Forms.— Physical Characteristics.—Analogy	xxvii.
SECTION IV THE FORMATION OF GARLIC NAMES.	
Simple or uncompounded names.—Simple words with extension.— Compounds.—Phrase Names.—Periods represented by such.— Prefixed Adjectives and Accent.—Prefixed Nouns and Accent.— Prepositions and Accent.—Accent in Simple Names.—Accent in Phrase-names.—The Article.—Case	xxxiii.
Section V.—The Pictish Element.	
Terms used to denote "Pict."—P and Q Celts.—Pictish Names.— P-names.—Various.—Picto-Gaelic Hybrids.—Pictish Terminations.—Stream Names (a) in -n, (b) in -ie, (c) various.—Pictish prefixes	xlv.
Section VI.—The Norse Element.	
Distribution of terms.—Composition of Norse names.—Quantity of first syllable.—Crasis.—Norse-Gaelic Hybrids.—Norse Gaelic	••••
Phonetics—(a) Vowels, (b) Consonants	liii.

CONTENTS.

	SE	CTIO	v VI	I.—C	нивсн N.	anes.	•			_
neim mana term Malri Fioni	of Applecro hidh — anno uchainn — c uch — sagart s. — Dedicat uba. — Iurna n. — Brlgh. — un Catholic	omrai — cli ions to n or -Curit	cill— ch — car — Colu Iturn an. —	- clach celtair cléire mba anl	an—teampu r — crois — ach, ministe —Moluag.— Fillan.—Cor	u-ea cana ar Donna ngan	glais— naich Norse an.— Co Kenti	seipe – sgi Chu olmai igerna	il— r— urch n.—	PAGE
		SEC	TION	VII	I.—Gener	RAL.				
Flats plant Crop	r Streams. . — Hollowi s. — Anima s.—Occupati	s. — I ls.—I ions a	Heigh Dwelli and C	ts. — ngs.— ustom	Promontorio Cultivations s.—Land M	es. — s and easur	Woods Encloss.—N	s, tr sure	ees, s.—	
Com	oinations.—]	Histor	rical I	Events	.—Miscellan	eous	•	•	٠	lxxi,
			_							Page.
Parish of	Kincardine		_	PAGE.	Parish of	Crom	arty			. 124
,,	Edderton			23	,,	Roser	m sr kie			. 128
"	Tain .			32	,,	Avoc	h .			. 132
,	Fearn.			40	,,	Knoc	kbain			. 136
,	Tarbat			45	,,	Kille	arnan			. 142
,,	Nigg .			50	,,	Cont	in			. 147
,,	Logie Easte	er .		. 58	,,	Glena	shiel .			. 171
"	Kilmuir Es	ster		63	,,	Kint	ail .			. 178
•,	Rosskeen			69	,,	Loch	alsh .			. 184
,,	Alness			75	,,	Loch	carron			. 192
,,	Kiltearn			85	,,	Apple	ecross .			_ 201
,,	Dingwall			93	,,	• •	och .			. 220
"	Fodderty			96	",	Loch	broom.			. 241
"	Urray			104	Lewis .					. 268
,,	Urquhart			118	Additions	and (Correct	ions		. 278
,,	Resolis			120	Index.	•				. 285

INTRODUCTION.

I.—HISTORICAL.

THE County of Ross and Cromarty, including Physical Lewis, the northern and larger part of the Long Features. Island, is the third largest in Scotland. Its mainland part extends from sea to sea, and falls naturally into three divisions, Easter, Wester, and Mid Ross, each of which possesses a character of its own. Much of Easter Ross, between the Dornoch and Cromarty Firths, is distinctly Lowland or even English in type. Its great alluvial plain, Machair Rois, the plain of Ross, comprises some of the richest agricultural land in Scotland; much of it stands only a few feet above the sea level, and the skeleton of a "cetaceous animal" found at Fearn proves that it was actually covered by the sea at no very remote period as geological time is reckoned. With it goes the large peninsula known as the Black Isle, between the Firths of Cromarty and Inverness, not level like the Machair, but sloping gently to both firths, and nowhere particularly Highland Mid-Ross may be said to extend in aspect. from the western watershed to the uplands of

1 New Statistical Account.

Alness and Rosskeen. It is a region of glens, straths, and streams, dominated by the massive bulk of Ben Wyvis, and drains through the Conon and its tributaries Orrin, Meig, Blackwater into the head of the Cromarty Firth. Wester Ross is the long strip to the west of the watershed, between the latter and the sea, deeply indented by sea lochs and seldom far from sea influence. The great "hinterland" of Wester and Mid-Ross is wholly mountain and moor, with the exception of the beautiful valleys of the Kincardine Carron and its tributaries, and the Oykell and Kyleside Valley, the latter facing Sutherland.

Ptolemy's

Our earliest information about the inhabitants of Account. Ross comes from the geographer Ptolemy of Alexandria, who lived about 120 A.D., and wrote an account of Britain, in which he locates a number of places and tribes, the position of which can be determined with more or less confidence. He states that from the Lemannonius Sinus (Loch Fyne) to the estuary of the Varar (Beauly Firth), and on the east side of Drumalban, lay the Caledonii; westward of them were the Cerones or Creones. These, then, lay on the southern border of Ross. In the district corresponding to Ross were the Carnonacae on the west coast, the Decantae in Easter Ross from the Beauly to the neighbourhood of Edderton, and the Smertae, who may have occupied the valleys of the Carron, the Oykell, and the Shin. Northwards of these lay three tribes, the Caereni and Cornavii in north-west Sutherland and Caithness, and in the

east of Sutherland the Lugi. At a later period all The Picts. the tribes to the north of the Roman wall between the Firths of Forth and Clyde were included under the general name of Picts, those north of the Grampians being referred to as Northern Picts, and the others as Southern Picts. The headquarters of the King of the Northern Picts at the time of Columba's visit in 565 were near Inverness; his authority extended at least as far as the Orkneys, probably to the Shetlands. With regard to the Northern Picts, two questions arise which have to he kept separate, the question of race, and the question of language. On the latter point the place-names should throw some light; here it is enough to say that most authorities now agree that the Picts spoke a Celtic language not of the Gaelic but of the Welsh or Brittonic type. When this Celtic language was introduced into the North it is hard to say; certainly it was there in the first century, for Ptolemy's names are Celtic. Good authorities place the coming of the Celts into Britain about 600 B.C., others much earlier. One thing is certain, that when they came they found in possession another people less highly civilised, of a different race, with different manners and customs. And, as Celtic influence would reach the north last. and would long be comparatively weak, it is reasonable to suppose that there these primitive people would survive longest and have most influence on the new-comers. In point of fact, the northern Picts show very distinct traces of non-Celtic

institutions and customs in respect of their family relations and their mode of succession. It may be concluded, therefore, that the Picts were a mixed race, combining a Celtic strain with a strong dash of non-Celtic and probably non-Aryan blood. In very remote places such as Lewis this non-Celtic element would naturally be strongest, and, indeed, is probably still recognisable.

The Scots.

In the early centuries of the Christian era Scots from Ireland began to settle among the Picts of the West Coast. The first colony on record was led in the second century by Cairbre Riada, whence the name Dal-Riada or Riada's lot. In 501 the coming of the sons of Erc with a strong following marks the establishment of Dalriada as a Scottish kingdom roughly co-extensive with the modern Argyle. The influence of the Gaelic-speaking Dalriadic Scots gradually spread northward along the coast and among the islands. When it reached the west coast of Ross we cannot say exactly, but it is significant that in 673 Malruba, an Irish priest and noble, founded the monastery of Applecross, and it is probably safe to assume that at that date Applecross was well within Dalriadic territory. There are at least two other indications of the rapid spread of the Gaels on the west. When the Norsemen came in 793, they called the Minch Skotland-fjörör, the firth of the land of the Scots; the province of

¹ "Scoti, duce Reuda de Hibernia egressi, amicitia vel ferro sibimet inter Pictos sedes quas hactenus habent vindicaverunt." The Scots, led by Riada, left Ireland, and by friendship or force won for themselves among the Picts those territories which they still possess.—Bede. Eccl. Hist., L. i., c. 1.

Argyle extended from the Clyde to Lochbroom, and Argyle (Gael. Earra-Ghaidheal, older Airer Goedel), means the bounds of the Gael or Scots from Ireland. Not the least difficult of the problems in early Scottish history is the manner in which the language of the Gaels supplanted that of the Picts. For the west coast the answer, as has been seen, is easy: it was settled by Scots at an early date. In the east various causes can be seen to have co-operated. In the first place, Gaelic was the language of the more highly civilised people, which made it a priori unlikely that it should give way to Pictish. Another factor, the importance of which can hardly be over-estimated, was the influence of the Celtic Church. Again, the advent of the Norse on the West Coast must have had the effect of driving the Gaelic-speaking settlers east-Lastly, we cannot tell how long Pictish survived in Easter Ross. It is possible and even probable that, just as on the West there was a period when first Gaelic and Pictish, then Gaelic and Norse, were spoken side by side, so on the East Coast, Pictish, Gaelic, and Norse were spoken concurrently. Pictish has, in any case, left very strong traces in Easter Ross place-names.

The Norsemen began to make plundering expeditions on the coasts of Britain before the end of the Norsemen. eighth century. In 793 they sacked Lindisfarne; in 798 they plundered part of Man and the Hebrides; in 802 they ravaged Iona, and in 806 they slew sixty-eight of the monastic family there; during

the same period they made incursions on the Irish coasts also. Monasteries, being rich and defenceless, were special objects of attack, and there can be little doubt, though record is silent on the subject, that to them was due the destruction of Malruba's Monastery of Applecross.

i. In the Isles.

By degrees they began to settle both in Ireland and in the Isles. In 872 Harold Harfagr, King of Norway, found it necessary to lead an expedition against the western Vikings, when he subjugated Orkney, Shetland, and the Sudreys (the Hebrides) as far south as Man. But as in Ireland settlement began in the first quarter of the ninth century, it is probable that the Hebrides, which lie on the way to Ireland, were occupied long before King Harold's expedition. What is known of the subsequent history of the Norse settlements in the Western Isles has been related too often to need repetition.1 The Isles were finally ceded by Norway in 1266, in consequence of the disastrous battle of Largs, having been more or less under Norse influence for about 470 years. For much of that time the Norse language must have been predominant; the Isles were not felt to be part of Scotland; mainland Gaels referred to them as Innse Gall, the Isles of the strangers. And if Norse was spoken in Lewis in 1266, as it doubtless was, it is not too much to suppose that it was not wholly extinct at the time of Bannockburn or even later. Hence at once the

¹ Gregory's History of the Western Highlands; Dr A. Macbain in Trans. of Inverness Gael. Soc., vol. xix.

preponderance of Norse names and their remarkable freshness as preserved in common speech.

The Norse occupation of the western mainland ii. On the probably began later, ended earlier, and, to judge West Coast. from the place-names, was less continuous in extent. On the west of Ross they seem to have selected the parts most fertile and best adapted for grazing. Kintail and Glenshiel show very little Norse influence; it was strong in Gairloch and round the shores of Loch Maree. But in no part of Wester Ross did the old Celtic nomenclature wholly give way: from Loch Duich to Loch Broom not only old Gaelic but even Pictish names are well in evidence.

On the eastern mainland, according to the Sagas, iii. On the Thorstein the Red, together with Sigurd of Orkney, East Coast. conquered and ruled over Caithness and Sutherland, Ross and Moray, and more than half of Scotland.1 Their exploits here referred to took place about 875, and the net result of them appears to have been that the Norsemen retained possession at least as far south as Dingwall. Over a hundred years later, circ. 980, Sigurd, Earl of Orkney, defeated Finlay, Mormaer of Moray, at Skida Myre in Caithness, and established his power over "dominions in Scotland, Ross and Moray, Sutherland and the Dales." Earl Sigurd fell at Clontarf, 1014. The Norse power on the mainland attained its highest point under his son Thorfinn, of whom the Sagas say that he held "nine Earldoms in Scotland, the whole of

¹ Islands Landnámabók.

the Sudreys, and a large territory in Ireland."1 died in 1064, and after his time the Norse dominions gradually contracted to Caithness. "Many rikis which the Earl had subjected fell off, and the inhabitants sought the protection of those native chiefs who were territorially born to rule over them." 2 At the beginning of the twelfth century Norse may still have been spoken in Easter Ross, but the power of the native chiefs was reviving, and by the middle of it we find Malcolm MacHeth in the position of Earl of Ross. The total duration of the Norse supremacy in Easter Ross was rather less than 200 years. The place-names are instructive. No name of Norse origin appears south of the Beauly The centre of administration was Dingwall, Thing-völlr, plain of the Thing, the Norse court of justice. Some important valleys well inland bear Norse names, Alladale, Dibidale, Strathrusdale, Scatwell. The Black Isle shows only two or three; elsewhere the proportion is about the same for the area as on the West Coast. To Norse influence perhaps may be due the curious fact that none of the larger streams that flow into the Cromarty Firth— Uarie, Averon, Conon—show an Inver or an Aber. Such Invers as exist belong to small streams, the largest being the Peffery, which gives Inver-feoran (Inbhir-pheofharain), the Gaelic name of Dingwall. In the Dingwall Charters, the estuary of the Conon appears as Stavek, plainly Norse, probably Staf-vík,

¹ Orkneyinga Saga. ² Orkneyinga Saga.

Staff-bay, a name which, it may be suggested, supplanted an old *Aberconon, to be in its turn forgotten.

In Wester Ross the Norsemen met the Gael; on the eastern side they doubtless met both Gael and

The twelfth century saw the triumph of Gaelic English over Pictish and Norse; and probably this period Influence. (circ. 1100-1200) was the only one since the coming of the Gaels, in which one language and only one was spoken throughout the mainland of Ross. Under Pictish rule, Ross was governed from Inverness; in the time of Norse supremacy its over-lords hailed from Orkney. The twelfth century was a transition stage; at its close Ross was fast coming into touch with the south of Scotland, and to some extent with the language of the Lowland Scots. That English is of long standing in the north is proved by the place-name Wardlaw, near Beauly, which appears on record in 1210 Wardelaue, the hillock where watch and ward was kept by the retainers of the Norman Lord of the Aird, John No Norman baron, however, obtained a grant of land in Ross; English was introduced there through the Royal Castles and the Church. In 1179 William the Lion founded the Castles of Dunskaith in Nigg, and Eddirdover, now Redcastle. In the next century we find the Castles of Cromarty and Dingwall upheld by the Crown and the Castle of Avoch belonging to the De Moravia family. In all of

these the garrison was, doubtless, composed chiefly of Lowlanders. The seat of the Bishopric of Ross was at Rosemarkie; in 1227 the Chapter of Ross consists wholly, with one exception, of clerics bearing English names. So with the Bishops of Ross, all except the first, Macbeth. The other chief centre of ecclesiastical influence in Easter Ross at this period was the Abbey of Fearn, founded circ. 1225, whose Abbots as a rule came from Whithorn in Galloway, and may or may not have known Gaelic; their names are usually English. The fame of St Duthac's shrine at Tain was also a factor of some importance in attracting Lowland pilgrims. In 1306 we actually find Walter, son of the Earl of Ross, a scholar at Cambridge. All this, of course, had little effect on the native Gaelic, but it shows that in the vicinity of Castle, Cathedral, and Abbey, as well as among the upper classes, there must have been some acquaintance with English. And at the present day we find that it is precisely in these places-Tain, Cromarty, Rosemarkie, Avoch, and, to a less extent, Dingwall—that Gaelic, except for importations, has practically died out. The Castles of the West Coast, Strome and Ellandonan, were garrisoned not by King's men, but by Gaelicspeaking clansmen of native chiefs, and were oftener held against the King than for him.

¹ The exception is Donald, Vicar of Locunethereth (Logie Wester).

II.—DIVISIONS.

The ancient district of Ross,1 which gives its Ross. name to the modern county, originally extended from the Stockford on the river Beauly to Tarbat Ness, thus comprising Easter and Mid Ross, together with a slice of Inverness-shire. The name has been explained as from (1) Ir. and Gael. ros, a promontory; (2) Ir. ros, a wood; (3) Welsh rhos, a moor; Breton ros, a knoll, all equally possible phonetically. Ros, a wood, does not seem to occur elsewhere in Scottish topography; ros, a promontory, when it occurs, is used with the article, e.g., an Ros Muileach, the Ross of Mull, but the article never appears with the county name; for these and other reasons a Brythonic or Pictish origin seems most likely. The meaning of "moor" would have been appropriate in times antecedent to regular cultivation.

The Pictish kingdom was divided into provinces—traditionally seven—ruled by petty kings called Mormaers, who were subject to the head-king. Whether Ross ever possessed a Mormaer of its own does not appear; in the records it goes with Moray.

¹ Probably the earliest mention of Ross occurs in the Life of St Cadroe, ascribed to the 11th century. "The Choerisci" (wandering Celts from Asia Minor, according to the legend), crossed over from Ireland and peopled Iona. Thereafter they coasted along the sea which adjoins Britain, and, through the valley of the river Rosis, entered Rossia (per Rosim amnem, Rossiam invaserunt). The river Rosis, according to Skene, is the Rasay, now called the Blackwater. The legend may be based on an eastward movement of the West Coast Gaels.

The first Earl of Ross was Malcolm MacHeth,¹ circ. 1157, son of Ed, Earl of Moray, and Malcolm, who succeeded his brother Angus slain in rebellion in 1130, appears to have received the Earldom of Ross on his reconciliation to King David I., as part of his ancestral dominions.

The next Earl of Ross is the Count of Holland. of whom nothing is recorded. About 1220 the title was conferred by Alexander II. on Ferchar Mac-intagart (son of the priest), surnamed O'Beolan, who appears to be rightly regarded as the then representative of the lay Abbots of Applecross. accession of Ferchar was fraught with important consequences, local and national. As lord of the Church lands of Applecross, he was already practically chief of the district from Kintail to Lochbroom, known then as North Argyle; when, in addition, he became Earl of Ross, he was the leading man in the north. This power, loyally exercised as it was by Ferchar and his descendants, was largely instrumental in establishing the authority of the Scottish Crown in the Highlands at this critical period. Locally he brought the easter and the wester divisions together under one strong hand, thus preparing the way for the modern county. Previous Earls were, of course, Earls of Ross only, i.e., the district east of the central watershed.

¹ Heth, Head, Eth, Ed all represented Gael. Aed, later Aodh, Hugh (still used as a personal name in Sutherland). MacHeth in modern Gaelic is MacAoidh, Mackay. Skene's *Highlanders of Scotland*, ed. Dr A. Macbain.

The western sea-board from Kintail to Lochbroom Ergadia was, from the beginning of the Scottish Monarchy, Borealis. known as North Argyle or Ergadia Borealis, a term of which the significance has been explained above. In 1292 William, Earl of Ross, grandson of Ferchar, got his lands of "Skey, Lodoux, and North Argyle" erected into the Sheriffdom of Skye by King John Balliol. The West Coast continues to appear under the name of North Argyll till the early part of the fifteenth century.

The Sheriffdom of Cromarty, which appears to Cromarty. have been originally connected with the Royal Castle there, appears on record in 1266, when William de Monte Alto was "vicecomes de Crumbauchtyn." It was of very small extent, apparently not exceeding the bounds of the modern parish of Cromarty, vet under its hereditary Sheriffs always continued separate, and when in 1661 the Sheriffdom of Ross was definitely disjoined from that of Inverness, Cromarty is specifically excepted. The first Earl of Cromarty was Sir George Mackenzie of Tarbat, grandson of the Tutor of Kintail (an Taoitear Tàileach), who was made Earl in 1703, and obtained the privilege of having his various estates, large and small, throughout Ross erected into the new County of Cromarty, an arrangement extremely inconvenient, and now surviving only in the county name Ross and Cromarty.

The Black Isle, Gael. an t-Eilean Dubh, a misnomer which can be easily paralleled, is the name of Black Isle.
Ardmeanach
the peninsula between the firths of Cromarty and

XXIV. PLACE-NAMES OF ROSS AND CROMARTY.

Peninsulas are frequently miscalled Inverness. "islands;" the classical instance is Peloponnesus, Pelops' Isle. The epithet "black" is sensibly explained by the writers of the Old Stat. Acc., from the fact that even in their time four-fifths of it was black moor, uncultivated. Its old official name is Ardmanache or Ardmeanach, meaning the "mid height," midway, that is to say, between the firths, surviving in the farm of Ardmeanach, A still older name is Eddirdail. near Fortrose. now obsolete, meaning apparently Eadar-da-dhail, Between two dales. The Lordship of Ardmanach went with the fortalice of Redcastle, and included all the Black Isle, except the Sheriffdom of Cromarty.

Ferindonald

The district from the Averon or Alness River to the burn of Allt na Lathaid, to the east of Dingwall, was called of old Ferindonald, G. Fearainn Dòmhnuill, Donald's land, a name still in use. It comprises the parishes of Alness and Kiltearn, and is the land of the Clan Munro. The Donald in question is the traditional founder of the house of Fowlis, and is supposed to have received this grant of land from Malcolm II. (1005-1034) for services rendered against Danish invaders. Though this account cannot be verified—the origin of the Munros is one of the problems of Clan history—it may be substantially correct. The name Ferindonald is parallel to Dalriada and Ferintosh.

Ferintosh. The origin of the division of Ferintosh is explained at p. 114. It is expressly excluded from Ross in the

Act of Parliament of 1661, and till recent times continued to form part of the county of Nairn.

The "five quarters" of Ross appear in 1479 in The Five connection with the confiscated estates of John, last "Quarters." Earl of Ross. They are (1) Delney, extending from Tarbat Ness to the Alness River; (2) Balkeny or Balcony, co-extensive with the bounds of Ferindonald as given above; (3) Kynnardy or Kinnairdie, including the valley of the Peffery, and the parts to the south and west of it, viz., Moy, Achilty, Scatwell Meikle, Brahan, Dunglust, Ussie; (4) Kynnellane, modern Kinnellan, which included "Coul, Rogy, cum le Ess, Litill Scathole cum le Ess, Foreste de Rannach, Meyn in Straguhonane, the two Eskatellis, Innermany, Innerquhonray, Kinlochbenquherane;" (5) Fyrnewer (a name now obsolete), from Fairburn round by the Beauly Firth to Kessock: "the Ferburnys, Auchansawle, Arcoyn, Balbrade, Urra, Kynculadrum, le Orde, Belblare, Balnagoun, Kynkell, Logyenreith, and the two Kessokis." Though this is the first appearance of the quarters as a whole, there appear on record the quarter of Petkenney in 1281 and the "maresium of Fernewyr" in 1350, from which it is a fair inference that the other "quarters" also existed long prior to 1479. They were evidently divisions of the Earldom of Ross, each under a "maor," or land steward, but they may have represented still older tribal divisions, or,

possibly, the Norse organisation.

Parishes.

The division into parishes must have been roughly contemporary with the organisation of the Bishopric of Ross, circ. 1128. The Bishopric was co-extensive with the Earldom, and therefore it was only on the accession of Ferchar Mac-in-tagart, circ. 1220, that it came to include the churches of North Argyle. But little change seems to have taken place in the parochial organisation, the chief being the disjunction of Fearn from Tarbat in 1628, the union of Kiltearn and Lemlair, of Kinnettes and Fodderty, and of Urray and Gilchrist (date uncertain); of Kirkmichael and Cullicudden in 1662, of Urquhart and Logie Wester circ. 1669, and of Kilmuir Wester and Suddy in 1756, now Knockbain. Glenshiel is a new parish carved out of Kintail. Before the arrangement of 1661, the parish of Kilmorack belonged territorially to Ross, as it still does ecclesiastically. In dealing with parish names, it is important to bear in mind that the name of a parish is regularly taken either from the old parish church, e.g. Kilmuir, or from the spot where the old church stood, e.g. Logie.

Hebrides.

The name Hebrides has arisen from a misreading of Pliny's Haebudes, which, he says were thirty in number. Ptolemy gives only five Aebūdae. The word must be Pictish, or pre-Pictish; its meaning is quite obscure, but it has been suggested with some probability that its modern representative is Bute, Gael. Bód. During the Norse occupation they were called by the Gaels Innse-Gall, by the Norse themselves Sudreys, the south isles.

III.—THE BASIS OF INTERPRETATION.

The study of names of places involves two processes, collection of facts and interpretation, and if the interpretation is to be sound, the facts on which it is based must be accurate and adequate. therefore proper at the outset to consider the nature of the facts at our disposal in dealing with the names encountered in Ross and Cromarty, names which fall, in respect of language, into four divisions — Pictish, Gaelic, Norse, and English. These facts or data are, in the main, of three kinds—

- (1) The names as they are now pronounced.
- (2) Old written forms.
- (3) Physical characteristics of the places denoted by the names
- (1) At the present day both Gaelic and English Modern are spoken over the whole of the county, with this Pronunciaqualification, that in the eastern part English is predominant, while Gaelic still prevails on the West Coast and in Lewis. The result is that to some extent over the whole, but especially in Easter Ross, we have a sort of double nomenclature; on the one hand the names as they are pronounced by the Gaelic-speaking natives, on the other the Anglified forms used by English speakers, and by Gaelic natives, too, when speaking English. These latter are the "official" forms which appear in the Valuation Roll, the Post-Office Directory, and on

the maps, and are often of considerable antiquity. The form Raddery, for instance, must have come into vogue at a period when the d of the modern G. Radharaidh was still audible as a consonant. Culbokie dates from a time when the o sound had not yet become a, as it has in modern G. Cuilbhàicidh. Strathpeffer shows in an unaspirated form the f of modern G. Srath-pheofhair. Cromarty and Drumderfit show old teminations lost in the modern G. forms Cromba' and Druima-diar. Yet the practical value of modern English forms by themselves is small; at their best they fail to indicate the quantity or the quality of vowels, and often they have undergone changes that quite disguise the original. Modern Gaelic forms of Gaelic names which have been handed down by unbroken tradition have undergone only such changes as occur regularly within the language; they are, in fact, Gaelic words, conforming to the rules of Gaelic phonetics, and form as good a starting point for the philologist as any other Gaelic words. There remains the question of the value of Gaelic forms of names originally Pictish or Norse. In the case of Norse names, the answer is easy. has been, on the whole, wonderfully consistent in its treatment of the old Norse vowels and consonants, and it possesses the great advantage of clearly indicating the quantity of the vowel in the first syllable of Norse names, which is usually the important part. In one small class of such names, indeed, it fails us badly, but it is safe to say that

very slight authority can be attached to any investigation of Norse names that fails to take careful account of the modern Gaelic forms. These forms are imitations, but they are only one degree removed from the original; the English forms are imitations of an imitation. How Pictish names have fared in Gaelic mouths is the more difficult to determine. because practically no specimens of that language have come down to us. It may, however, be remarked that there is no reason to suppose that they were treated differently from the Norse names; Gaelic may be expected to preserve the vowel quantity of accented syllables, and to be tolerably consistent in its phonetics. In both cases there was a bilingual period, which gave the Gaels ample time to become familiar with the names which they adopted from Pict and Norseman. The changes undergone subsequently have, of course, been in accordance with those of Gaelic. Examples of Pictish and Norse names as they appear in the modern forms will appear later in treating of these elements; in the meantime some may be given to illustrate the comparative value of the modern Gaelic forms of Gaelic words as compared with their English equivalents—

Pitnellie(s) Bail' an ianlaith.
Tenafield Tigh na fidhle.
Kindeace Cinn-déis.
Ardroil Eadar dha fhaodhail.

Bogbainam Bac Bàn.LocheyeLoch na h-Uidhe.KileoyCuil-challaidh.

XXX. PLACE-NAMES OF ROSS AND CROMARTY.

Pookandraw Bog an t-srath.

Fowlis Fólais.

Kinrive Ccanna-ruigh. Fain na Fèithean. Dochcarty Do'ach Gartaidh.

Other examples will be found passim.

Old Forms.

(2) The forms of names preserved in ancient Written documents have been utilised with much success by Dr Joyce in dealing with Irish names of places. Irish writings, names have been transmitted with great care from very ancient times by scribes who were masters of the language, and from them the original forms can often be ascertained with immediate certainty. For Scotland, unfortunately, the case is different. The great bulk of our written forms date only from the period not earlier than the twelfth century, when charters came in under the sons of Margaret. Their authority, moreover, is largely discounted by the fact that they were written by scribes who knew no Gaelic, and consequently spelled at random. In the case of Highland names, it is obvious that charter forms must have been more or less phonetic attempts at reproducing Gaelic pronunciations, and their value is, therefore, greatest when they can be controlled and interpreted by the modern Gaelic. This applies equally to all names not of English origin, whether they are Pictish, Norse, or Gaelic. Thus controlled, the charter forms are often helpful and suggestive; as independent authorities, they are unreliable. few examples are given in illustration; others in abundance will be found elsewhere—

			•
Y	¥	Y	1

INTRODUCTION.

Pitnellies	Petnely 1512	Bail' an ianlaith.
Pitkerrie	Pitkeri 1529	Baile-chéiridh.
Strath of Pitcalnie	Culderare 1611	Cuilt-eararaidh.
Rhives	le Royis 1479 Ruvis 1487	na Ruigheannan.
Delny	Dalgeny 1356	Deilguidh.
Alness	Alenes 1227	Alanais.
Lemlair	Lemnelar 1227	Luim na' Làr.
Learnie	Larny 1576	Leatharnaidh.
Achterflow	Ochtercloy 1456 Achtirflo 1560	Uachdar-chlò.
Kilooy	Culcolly 1294 Culcowy 1479	Cuil-challaidh.
Sunachan	Tannachtan 1548 Safnachan 1583	Samhnachan.

Perhaps the best example in Ross of a really helpful old spelling, which must take precedence of the modern Gaelic, is Inverasdale, Inveraspidill 1566, &c.; G. Inbhir-àsdal. The oldest record forms for Ross names belong to the first half of the 13th century, and come from the Register of Moray. Written forms antecedent to that date are very few. Ptolemy, the Alexandrian geographer, mentions two names of places which seem to be rightly located in Ross, Volsas Sinus, for which cf. Lochalsh, and High Bank, identified with Norse Ekkials-bakki, modern Oykell. In addition, he mentions three tribal names. already referred to. The Carnonacae, somewhere on the West Coast, are, doubtless, the men of the Cairns, or of the Rough Bounds, and we may compare the modern Carranaich, the Lochcarron men. In Easter Ross were located the Decantae, but of their name no trace appears subsequently.

¹ This identification is due to the Rev. Charles M. Robertson.

with the Smertae, who may have dwelt from Kincardine northwards in the valleys of the Carron, Oykell, and Shin. In the interval of over a thousand years between Ptolemy and the record forms, we find only the old forms of Applecross, Lewis, and Ross itself.

Physical istics.

(3) As the names of places are usually descrip-Character-tive, it is often useful, sometimes necessary, to see the place itself. It is only by inspection and comparison that one learns, for instance, to differentiate between the numerous words for hill, or to distinguish between a strath, a glen, and a corry. Inspection is specially useful when names are applied in a metaphorical way, from likeness to some object, e.g., Meall an Tuirc, Boar-hill, from its striking resemblance, as viewed from a certain point, Na Rathanan, the pulleys, require to be to a boar. seen to be appreciated. Places involving obsolete names such as eirbhe, faithir, seòlaid, eileag, have to be studied for confirmation of the meaning pro-This applies specially to Pictish names such as Allan, Alness, Contin, Aradie, Orrin. But it is well to bear in mind that no amount of looking at a place can alter the phonetics of the name, and that inspirations derived from inspection must be received with caution.

> In the discussions that follow, I have availed myself wherever it has been possible of the threefold data above indicated. In particular, the modern Gaelic forms, which, in the absence of reliable old spellings, must be regarded as by far

the most reliable basis of interpretation, have been ascertained with accuracy from reliable native sources. In addition, advantage has been taken largely of the analogy of names occurring elsewhere Analogy. which are wholly or partly the same as the names under discussion, or which resemble them in assignable respects. This is, of course, merely the method of comparative philology applied to place-names. The field from which possible analogies may be drawn is a wide one; in practice it will be found that for Gaelic names one has to compare names occurring in Scotland and Ireland; the pre-Gaelic or Pictish element involves, in addition, an acquaintance with Welsh, Cornish, Old British, and Gaulish names; while for names of Norse origin the best auxiliaries are the names that occur in the Sagas, and especially the Landnáma-bók.

IV.—THE FORMATION OF GAELIC NAMES.

Gaelic place-names may be divided into four classes according as they are—(1) simple or uncompounded words without extension; (2) simple words with extension; (3) compounds; (4) phrases.

- (1) Simple words without extension, e.g., crasg, a crossing; magh, a plain (Moy); sròn, a nose or point (Strone). The names belonging to this class are few, and present no difficulty.
- (2) Simple words with extension or extensions. This class is so important as to demand somewhat extended treatment.

XXXIV. PLACE-NAMES OF ROSS AND CROMARTY.

The following is a list of the extensions or terminations added on to primary Gaelic words in the names of Ross: -ach, -adh, -ag, -an, -ar, -dan, -l, -lach, -lean, -t(d) or -id.

Combinations of two of the above are; -ach + an, -ach + ar, -ag + an, -an + ach, -ar + ach, -ar + adh, -ar + an.

Combinations of three are: -ar + an + ach, -ach + ar + an, -an + ach + an.

- -ach (Gaulish -ācus, abounding in; -ācum. place of); in the locative case it appears as -aich; the most common of Gaelic terminations.
 - (a) With nouns: Crann-aich, place of trees; Giuths-ach, place of fir; Càrn-ach, place of stones or cairns; Capl-aich, place of horses; Mias-ach, place of platters; Soc-ach, place of the snout; Eilean-ach, place of islands; Glaodh-aich, place of mire; Av-och, place on the stream; Sleagh-ach, ? spear-place; Ceap-ach, tillage place.
 - (b) With adjectives, less common: Breac-ach, dappled place; Ard-och, high place; Dian-aich, steep place; Liath-ach, grey place; Leithe-ach, half place.

In old Gaelic, as is still the case in Irish, the dative or locative, and also the genitive case of nouns ending in -ach was formed in -aigh (pronounced nearly -ie), and this old formation survives in a considerable number of names. On the west coast we have Logie (twice), G. an Lagaidh; Dornie (thrice), G. an Dòirnidh (cf. Dornoch, an accusative),

both used with the article as nouns feminine, after the model of nouns in -ach; e.g., Dùn na Lagaidh, the fort of Logie; Ceannaiche na Dòirnidh, the merchant of Dornie, as compared with Ian Dubh na Càrnaich, &c. The other west coast instances are not found with the article, viz., Duchary (as against an Dubhch'roch in Lochbroom, for Dubh-chàtharach); Tolly (twice); Arriecheirie, G. Airigh-chéiridh; Acha-bhànaidh; Coire-bhànaidh. In Easter Ross names with this ending are more common, and they never The following occur here: Logie, have the article. Tolly (twice), Pitkerrie (G. Bai e-chéiridh; cf. Airigh-chéiridh above); Delny; Muie-blairie (cf. Blairich in Sutherland; a locative); Kinn-airdie (cf. Ardoch); Drynie (cf. an Draighneach); Learnie (cf. Lernock in Stirlingshire); Comrie; Garty; Dounie; Tarvie; Carn Sgolbaidh; Cambuscurrie Cambuschurrich on Lochtay-side), Raddery (cf. na Radharaichean in Perthshire); Cartomie (cf. Tomich); Culcraggie; Culbokie; Culvokie; Duchary; Balaldie; Cuil-challaidh (Kilcoy); Bealach Collaidh; Creag Iucharaidh; Balcony.

The above seem to be all tolerably certain cases of survival. In one or two instances the usage varies as between Gaelic and English: Pitglassie is in G. Bad a' ghlasaich; Glen Docharty is G. Gleann Dochartaich. Here the Gaelic forms may be due to a process of levelling up to the modern -aich formation.

In some other cases, especially in Easter Ross, this ending seems to have been introduced by analogy. It is difficult to account for otherwise in Pit-hoggarty, Fluchlady, Munlochy. Analogy may also account for Rhynie and Gany (now in plural Geanies), where the Gaelic is Ràthan and Gàan or Gàthan.

-aidh, diminutive: Indistinguishable in sound from the above is the diminutive ending -aidh found chiefly on the West Coast.1 In Easter Ross there are Strathy in Rosskeen, Creagaidh-thòm in Knockbain, and perhaps Aldie near Tain. On the west we have Lochaidh, a small loch, thrice at least; Badaidh, a little clump, is common; Camasaidh, a little bay; Coiridh, a little corry; Strathy, a little strath. In the spoken language perhaps the best instance is rudaidh beag, "a wee bittie;" in Sutherland one hears beanaidh, wifie; and I have heard eileanaidh beag, a little islet. This is an ending which does not seem to occur in Irish names of places, and may be compared with the common Scots diminutive seen in "wifie," "lassie," "Jamie," &c.

-adh: this termination seems to occur only in conjunction with -ar, as -aradh.

-ag (Irish -6c), now the diminutive termination for nouns feminine, but in the old language added to nouns masculine also.

- (a) With nouns: Breab-aig, a little start; Glag-aig, a little noisy one; Fearn-aig, the little place of alder.
- (b) With adjectives: Leisg-eig, the little lazy one, a well; Dubh-ag, the little black one, a

¹ It is also common in Sutherland.

common streamlet name; Cas-aig, the little steep one, a rock.

-an (Ir. -án; Proto-Celtic -agnos) now the diminutive ending for nouns masculine.

(a) With nouns: Creag-an, little rock; Torran, little hillock; Poll-an, little pool or hollow; Loch-an, a little loch.

(b) With adjectives: Arc-an, the little black place; Riabhach-an, the little brindled place;

Garbh-an, the little rough place.

(c) It is common in a collective sense: Còinneach-an, place of moss; Dobhr-an, place of water; Clach-an, place of stones (stone houses); Ràthan (Rhynie), place of raths, or, of the rath; Poll a' Mhuc-ainn, pool, or hollow, of the place of swine; Druineach-an, place of? Druids.

-ar (cf. Gaulish -aros), rarely used alone. Croch-ar, place of the gallows; Salach-ar, place of willows.

- -dan, the diminutive or collective termination which Dr Joyce finds in Sailcheadain, &c., is probably seen in Ardoch-dainn; possibly in Crumbauchtyn, the old form of Cromarty.
- -l -ll (-lo-), probably in Srath-Chromb-ail, Pollmóral.
- -lach (Gaul. Catu-slogi, war-folk; G. sluagh); a noun, sunk to a termination.

(a) With nouns: Meagh-laich (mang-lach), place of fawns; Muc-lach, place of pigs.

(b) With adjectives: Breac-lach, spotted place; Garbh-lach, rough place; Cuillich (cuing-laich), narrow place; Fuara-lach, cold place.

XXXVIII. PLACE-NAMES OF ROSS AND CROMARTY.

- -lean: Reidh-lean, a little plain; Céis-lein, a little sow (hill name). Very rare.
- t, d (-id), found in Ireland by Dr Joyce, and not uncommon with us. Seòl-aid, place of (careful) sailing, or sailing mark; Allt na Làth-aid, burn of the miry place; Ràth-t in Ratagan, from ràth, a round fort; Meith-eid, Meddat; Blaad. In Ireland this ending is specially common in stream names: Duinn-id, the brown stream, is the only example in Ross.
- -ach + an: a combination in which -an usually seems to have a collective force. Giùs-achan, place of fir; Duchan, for Dubh-ach-an, black place; Doire-achan, place of groves; Càis-eachan, place of cheese; Achlorachan; Fiacl-achan, place of teeth. Na Bothachan (Boath) and na Peit'chan are plural forms, though -an has in both the open sound.
- -ach + ar: Poll-ach-ar, place of pools, or hollows.
- -ag + an: in form a double diminutive, seen in Irish also. Coire Mhàil-eagan (twice), Ràt-agan.
- -an + ach: a well-attested but rather uncommon combination. Ràth-anaich, place of raths; Cipeanoch, place of blocks; Frianach for Friamhanach, place of roots; cf. Bàid-eanach (Badenoch), drowned place.
- -ar + ach: with adjective; Ruadh-ar-ach (Ruaroch), the red place.
- -ar + adh: Bog-aradh, soft place; Fliuch-araidh, wet place; possibly Garbh-araidh, rough place; Loch a' Mhàgraidh, Loch of the place of pawing (or, of toads).

The Gaelic pronunciation renders the first of these examples certain. The others, so far as sound goes, might come from a nominative in -ach, with the old genitive formation in -aigh.

-ar+an: Dos-muc-ar-an, clump of the place of swine; Garbh-ar-an, rough place.

-ar+an+ach: Muc-ar-n-aich (Muckernich), place of pigs; common; Beith-ear-n-aich, place of birch: Ceap-ar-n-aich, place of blocks.

-ach+ar+an: Loch Beann-ach-ar-an;

-n-ach-an: Samh-n-ach-an.

isidh, seen in Camaisidh, Caoilisidh, Lianisidh, Cruaidhsidh; a difficult termination, possibly Pictish. It does not seem to occur in Ireland.

- (3) Compounds:—
- (a) Noun with noun; an uncommon formation. Plucaird, lump promontory; Carnasgeir, Cairnskerry; Eigintol, difficulty hole; Mor'oich, sea plain, are the only examples met in Ross.
- (b) Adjective with noun: a much more common formation. Fionn-alltan, white burns; Dùgaraidh, black den; Cam-allt, bent burn; Gearr-choille, short wood; Crom-loch, bent loch; Du-chary, black rough ground; Dù-loch, black-loch; Seann-bhaile, Oldtown, and others.
- (c) Preposition with noun: Edderton, between duns: Eddracharran (New Kelso), between two Carrons; Coneas, combined falls; Contullich, combined hillocks; Conchra, combined weirs; Conachreig, combination of rocks; Araird, fore-promontory; Ach-eadarsain; Urray for air-rath or air-ath.

- (4) Phrases, of which the component parts stand in grammatical relation:—
 - (a) Without the article; these approximate to compounds, but have the principal accent on the second syllable. Beinn-damh, Stag-hill; Suilbà, Cows' eye (a well); Acharn, field of the cairns, and others.
 - (b) With the article: Carn a' Bhreabadair, the weaver's cairn; Tobar a' Chlaidheimh dhuibh, well of the black sword; Sgùrr nan Conbhairean, peak of the dog-men. This is a class too common and well known to need further illustration. There is, however, a variety, specially common on the West Coast, which deserves special notice, where, contrary to modern usage, the article is prefixed: an Lòn-roid, the meadow of bog-myrtle; am Blàr-borraich, the moor of rough grass; an t-Allt-giuthais, the fir-burn; an Camas-raintich, the bracken bay. The modern Gaelic formation would be Lòn na roid, &c.; in the old formation Lòn-roid is treated as one word.

Periods represented.

The different methods of formation indicated above may be taken roughly to represent different stages or periods. The second class of names, comprising those formed by extensions from a simple root, must have been given at a period when the language still retained its power of using those extensions and combinations of extensions to form fresh names, when, in other words, these were still living and active. When precisely or even approximately they ceased to be such is hard to say, but it

is significant that the Gaelic names of Lewis and of Skye are almost wholly of the fourth class, phrase Compounds like Ben Damh, Poll-casgaibhre, Suil-bà, and names involving prefixed adjectives, nouns, or prepositions, are also of an antique cast. Phrase names are not necessarily modern, for they are well in evidence in the Book of Deer (circ. 1085-1150), but as a rule they belong to the most recent stratum.

The formation of Gaelic names is closely connected with questions of accent, the position of general and qualifying words, and the usage of the article.

In modern Gaelic the adjective regularly follows the noun, except in the case of the adjectives deagh, good; droch, bad; sar, excellent; seann, old, which always precede. The old language was freer in this Prefixed respect, and in the place-names adjectives are prefixed Adjectives and Accent. which modern usage would place after their nouns. The number of such is small, and they are all adjectives of one syllable relating to colour or some other physical feature. Among the adjectives thus occasionally prefixed in the names of Ross are the following: -dubh, black; ? loch, black; fionn, white; ruadh, red; liath, gray; glas, green; gorm, blue; gearr, short; garbh, rough; crom, bent; cam, crooked; meirbh, slender; geur, sharp; cruinn, round; saobh, false (in saothair); mór, big.

In all such cases the principal accent falls on the adjective, with the result that the noun following it tends to be pronounced indistinctly, e.g., Fuar-tholl

becomes Fuarthol; Garbh-allt becomes Garbhalt. The effect is most apparent when the noun is of more than one syllable, in which case the first syllable of it is apt to be "jumped," e.g., Dùgraidh for Dubh-garaidh; or slurred, e.g., Glaic nan Seanninnsean is pronounced Glaic na' Seannisean; so also Bog na Seannan is probably for Bog nan Seannàthan: Seann-tulaich becomes Seannt'laich.

The adjective dubh, when placed first, is sometimes lengthened to dù by the stress of the accent, as in Dùloch, Dùg(a)raidh.

Prefixed Accent.

Sometimes, though rarely, the prefixed part is a Nouns and noun used as an adjective (see above 3 (a)), in which case the results are exactly the same in respect of accent and effect on the word following. A special instance of this formation is the very small class of names represented by Maoil Cheanndearg, a' Chlach Cheannli' for ceann-dearg and ceann-liath respectively, meaning "head-red" and "head-gray," or "red, gray in respect of the head." This was a favourite type of combination in Irish, and is seen in Gaelic in caisionn for cas-fhionn, foot-white, speckled; earrgheal, tail-white, etc., and in the common terrier name Busdubh, muzzle-black.

Prepositions and Accent.

In compounds of which the first part is a preposition the principal accent falls on the preposition, with consequent indistinctness or slurring of the second part. Thus Con-tulaich becomes Cunnt'laich, Con-chrà is Conachra; Far-braoin becomes Fara-When the preposition eadar, between, is compounded with a dissyllabic noun, there are two principal accents, one on preposition, one on noun, and eadar itself becomes ead'r, e.g., Eadar-dha-Charrann becomes Ead'ra-charrann; Eadar-da-chaolas becomes Ead'ra-chaolas. But if the second part is a monosyllable the accent follows the usual rule, e.g., Ettridge in Badenoch, Gael. Eadrais for Eadar-da-eas, between two falls; cf. Edderton.

In phrase names the principal accent falls on the Ascent in qualifying part, whether adjective or noun, which Phraseregularly comes after the generic part. In consequence, the first part sometimes suffers, while the second part is preserved entire. Thus Achadh, a field, appears as achd in Achd-a-chàrn, Achtercairn, and many other names; ach in Ach-na-seileach, Achnashellach; acha in Acha-mór, Achmore; while it retains its full form in Achadh-ghiùrain. Perhaps the best example is afforded by the treatment of neimhidh. church-land. Dalnavie is in Gaelic Dal-neimhidh: so also Cnoc-navie and Inch-navie: here the strong accent has preserved the second part But when neimhidh comes first, as the generic part, it sinks to neo' as in Neo' na Cill, Nonakiln; an Neo-mhór, Newmore. This is. fortunately, an extreme case.

In uncompounded names the accent is always on Accent in the first syllable, as in Deilgnidh, Delny; a Simple Names. Mhucarnaich, Muckernich.

The usage of the article is noteworthy. As a The Article. rule it is used with Gaelic nouns wherever the grammatical structure admits, and the presence of the article is a sure sign that the word to which it

is prefixed either is Gaelic or has been borrowed into Gaelic, and become naturalised as a Gaelic word. In English we speak of Torran, Tullich, Boath; in Gaelic these places are always an Torran, an Tulaich, na Bothachan.

The absence of the article, however, does not necessarily prove a name to be non-Gaelic, though it does raise that presumption. Pictish names never have the article; Norse names very seldom, and then only in Lewis, never on the mainland. But we have already noted above an important class of names, chiefly found in Easter Ross, which almost consistently reject it, though they may be regarded as Gaelic. The exact explanation of this curious phenomenon is difficult; these names were apparently regarded as in some way unfamiliar or foreign. Perhaps it was because of their retaining the old locative form, though this seems hardly an adequate reason. Another class seldom found with the article consists of names in -achan, e.g. Giusachan. The only exception met in Ross is am Fiaclachan. Apart from these the principal case of an apparently genuine Gaelic name without the article is Suddy, G. Suidhe, seat, see.

¹ This perhaps requires some qualification in view of the usage of the article with names of countries. Here it is sometimes capricious. Ireland is Eirin; Scotland, Alba; in Ireland is "Ann an Eirinn;" in Scotland, "Ann an Alba;" yet the article appears with the genitive; "Cóig cóigimh na h-Eirinn;" "Righreau na h-Alba;" yet Braghad Albainn, Breadalbane, Rome, Italy, Spain, Germany, Holland, Greece, Egypt, Europe, Asia have the article in Gaelic—an Ròimh, an Eadailt, &c. But Scandinavia is Lochlann.

Finally in this connexion we may note that Case. place-names seldom (if ever) appear in the nominative case. They are usually in the dative or locative, the reason being that this was the case in most common use after a preposition; there was seldom occasion to use the nominative, for a place-name rarely forms the subject of a sentence. Thus we get Tullich, Cill-duinn (Kildun), Cinn-déis, where Cill-duinn, is dative of Ceall-dhonn, Cinn of Ceann, and so on. Not unfrequently a name appears in the accusative, as would arise in cases where the custom was to speak of "to such a place." Thus we have Tulloch, Dornoch, Ardoch, a' Chipeanoch, Ceann-a-ruigh (Kinrive), and others, all accusative.

V.—THE PICTISH ELEMENT.

The Picts of Alba³ are sometimes called by the Terms used Irish writers Cruithnig and Cruithne, genitive pl. to denote Cruithnech, dative Cruithniu, and their land appears as Cruithen-tuaith. From this form probably come such names of places as an Carnan Cruithneachd in Kintail, Airigh nan Cruithneachd in Applecross and near Scourie (Sutherland), and Cruithneachan in Lochaber.

More often they are called in the Irish Chronicles Picti, Pictores, Pictones, rendered into Irish by Piccardai or Picardaig, genitive pl. Piccardach, dative Picardachaib. Their country is Pictavia. In Latin also they are Picti. There were Pictones,

¹ Cf. An Candidam Casam, the old Latin form of Whithorn.

² Cf. Stamboul for είς την πόλιν.

³ The Picts of Erin (immigrants thither) are always Cruithne.

later Pictavi, in Aquitanian Gaul, whose capital was Pictava.

The old Norse word for a Pict is Péttr, and the Norsemen called the channel between Caithness and Orkney (in G. an Caol Arcach) Péttlands-fjörör, now corrupted into Pentland Firth. In Shetland there still survive names such as Pettawater, Pettidale, Pettasmog, Pettigarthsfell.¹

In a charter of Alexander II. granted to the Monastery of Kinloss in 1221 appears the phrase "ad Rune Pictorum," glossed "Rune Pictorum, the carne of the Pethis or the Pechts feildis" (rune = G. raon). This gloss shows the old Scottish form of the name.

Modern philologists derive Cruithne from the root seen in G. cruth, a shape, "the pictured, tattoed men." The Welsh equivalent of cruth is pryd, and as the Welsh name for Britain and for Pict is Prydain, this makes it probable that the name Britain is derived from the Brittonic form of Cruithne, and means the land of the Picts. The name Pict itself, in view of the Gaulish Pictones or Pictavi, cannot be connected with the Latin pictus, painted. It was evidently the name by which the northern Picts were known to the Norsemen, and by which they doubtless called themselves. The initial p indicates Cymric affinities, and the word has been equated with Ir. cicht, engraver, carver, thus again leading to the notion of tattooing.

¹ J. Jakebsen Dialect and Place-names of Shetland.

² The best and oldest forms of Britain show p, Gr. $\Pi \rho \epsilon \tau \tau a \nu o i$, $\Pi \rho \epsilon \tau \tau a \nu \iota \kappa \dot{\eta}$; our form is from the Latin Britannia.

³ See further A. Machain's Etym. Gad. Dict., p. 353.

Linguistic evidence goes to show that the Pictish P and Q language was Celtic, and belonged to the Cymric Celts. branch represented now by Welsh and Breton, and until recent times by Cornish. One outstanding difference between the Brittonic and branches of Celtic is their treatment of the primitive Indo-Germanic qu sound. In Gaelic and Irish this primitive qu invariably becomes c hard; in Welsh, Breton, and Cornish it is represented by p. Thus a primitive maquo-s, son, becomes Gael. mac, Old Welsh map. As for the primitive psound, it never appears in Gaelic. Initially and between vowels it has dropped entirely, e.g., Lat. pater, piscis as against G. athair, iasg. Elsewhere it is not wholly lost, but leaves some trace either by way of compensatory lengthening or by a new combination.1 It follows that no genuine Gaelic word contains a p, except as the result of some late combination of consonants.

Initial p is seen in the names involving Pit, to Non-Gaelic be compared with Welsh peth, a part, Gael. cuid, Names. 1. P-names. a share portion, O. Ir. cuit, English piece; in Book of Deer pett. For the usage we may compare dal, a share, lot, in Dal-riada. The Pictish pett was borrowed by Gaelic, and treated as a Gaelic word, e.g., na Peit'chan, the places of Pits; Petty, G. Peitidh, a locative of Peiteach, place of Pits. For reasons that will occur to Gaelic scholars, Gaels have usually translated it, most frequently into baile, a

> ¹ For examples, cf. A. Macbain's Etym. Gael. Dict., xxxv. ² v. Index.

xlviii. PLACE-NAMES OF ROSS AND CROMARTY.

stead, e.g., Pitkerrie, G. Baile-chéiridh; sometimes into innis, a meadow, e.g., Innis-fiùr, formerly Pitfuir, or bad, a clump, e.g., Pitglassie, G. Bad a' ghlasaich. Sometimes it is left untranslated, as in the Black Isle Pitfuir, G. Pit-ùir; Pitmaduthy, G. Pit-'ic Dhuibh, also Baile-'ic-Dhuibh. The Pits are mostly confined to Easter Ross, where Pictish influence was most lasting, but Peitneane appears on record in Lochcarron, and Pitalmit in Glenelg. Other names with initial p are Peffer, Porin, Loch Prille, Peallaig, and those involving preas.

ii. Various.

In addition to these p names, which are obviously non-Gaelic, the following are non-Gaelic either in whole or in part:—

Achilty (2)	Drumderfit	Monar
Achterneed	Fanuich	Navity
Allan (4)	Fodderty	Oykell
Alness	Kinnettes	Pitcalnie
Balkeith	Kincardine	Tarlogie
Blairwhyte	Lochalsh	Udais
Contin	Lundy (3)	Urquhart
Dallas	Multovy	_

With the exception of Lochalsh and that Lundy and perhaps Achilty are repeated on the West Coast, all the above occur in Easter and Mid Ross. The explanation of Multovy offered in the text requires qualification; the termination is better compared with the Old Welsh suffix -ma¹ (Ir. mag, a plain), the whole representing a primitive Moltomagos, Wedder-plain. So with Mucovie, Migovie, Inver-

¹ Zeuss Gramm, Celt. 4, 890.

ness, and probably Rinavie, G. Roinnibhidh in Sutherland.

It will be observed that Balkeith, Blairwhyte, Picto-Gaelic Kinnettes, and Kincardine are hybrids, i.e., part Gaelic, part Pictish. The change from Pit into Baile has been already noted. That Pictish pen, head, has been translated into Gael. cinn is proved by names such as Kinneil and Kirkintilloch of old Pen-fahel and Caer Pen-taloch respectively. On this analogy we should have had also at one time Pencardine, Penettes. Blairwhyte is different; it means the Blair (moor) of Whyte, just as we say the Moor of Rannoch.

The non-Gaelic termination -ais (open a), found Terminaonly on Pictish ground, and referred to a proto- dis. Celtic vostis, a dwelling, appears in Alness, G. Alanais; Dallas, G. Dalais; Farness, G. Fearnais; Kinnettes, G. Cinn-it-'ais or Cinn-iteais; Cnocùdais. The most northerly instance known to me is Altas, G. Alltais, in Sutherland; elsewhere it appears in Forres, G. Farais; Geddes, G. Geadais.

Another termination occurring only in Pictland -tidh. is seen in Navity, G. Neamhaitidh or Neamhaididh (from neimhidh, Gaulish nemeton), Fodderty, Buchanty (as against Buchan) and others.

Stream names are usually old, and probably most iii. Stream Ross-shire streams of any consequence possess names Names. imposed in Pictish times. This, of course, applies only to the mainland; the names of Lewis streams, when they are not Norse, are unmistakably Gaelic and modern. The majority of the mainland streams

Hybrids.

-apart from mere burns, which are usually pure Gaelic—admit of being classified by terminations, one class, numerically small but comprising the most important rivers, ending in -n, the other much larger, consisting of relatively secondary streams, ending in -ie.

(a) in -n.

The -n group includes the two Carrons, Conon, Gaul. -ona. Orrin, Crossan, all of which in the text have been treated as showing the Gaulish river ending -ona, -onna, -ana, as in Matrona, Saogonna, Sequana. To them should probably be added Averon and With these may be compared the Don, G. Dian, proto-Celtic Divona; Almond from Ambona (Gaulish ambis, river); Spean, Spesona, from root as in Spey cognate with Ir. scéim, vomo.

To the -ie group belong the following:— (b) in -idh.

> -ios. -ia. -ēta.

Allt Gowrie Grudie (2) Allt Rapaidh Inver-breakie Aradie Inver-many Inver-markie Ard-essie Inver-riavenie Balgaidh Loch-calvie Coire-bhacaidh Coire-chrùbaidh Pollv Coire Liridh Raonaidh Eathie (2) Rogie

Uarie (Strathrory) Glen-calvie

Glen-marxie Ussic

One or two of these, e.g., Breakie and perhaps Bacaidh, may be regarded as diminutives of Gaelic origin; cf. p. xxxvi. sup. The majority, however,

¹ At p. 26 Daan is treated as a place-name. I have since found that the little glen through which the stream passes near its source is called Gleann Da'an, thus suggesting Daan to be a stream name.

seem to be of very old type, showing the termination -ios seen in Ptolemy's Libn-ios, Tob-ios, Nov-ios, or perhaps rather -iā, common in Gaulish rivers. The Gaulish ending -ēta is also possible. The geographical distribution of these -ie stream names points to a Pictish origin or strong Pictish influence. Few or none are found in Dalriada, the oldest Gaelic settlement. Of the above list nine are in Wester Ross as against fifteen in the eastern parts. In Sutherland, where Norse influence was strong, fewer are found; there are, however, two Grudies. But their great habitat is east of Drumalban in the central Highlands, where Gaelic came latest; e.g., Feshie, Tromie, Mashie, Markie, Geldie, Nethy.

There remain some stream names which fall (c) Various. under neither of the above categories, viz., Coran, G. Còrainn, older Conrainn; Meig, G. Mìg; Sheil, G. Seile, Adamnan's Sale; Dourag, G. Dobhrag, from dobur, water. The first two are difficult names, of which the explanations given must be regarded as tentative; in any case they are obviously pre-Gaelic. The river Ewe, G. Iù, I have taken, with hesitation, from Ir. eó, yew tree; the fact that Tobar na h-Iù in Nigg shows the article is practically decisive in favour of iù being there at least a Gaelic word. No Pictish name is accompanied by the Gaelic article. But the river Ewe may be a Pictish name from the same root, or from a totally different one.

¹ Gaulish Albēta, White river; Gabrēta, Goat-wood; cf. Gowrie; "flumen Gobriat in Pictavia."

Of prefixes usually regarded as Pictish, there occur in Ross foter, in Fodderty; and uachdar, in Achterneed, Achterflo, Achtertyre. The former is undoubtedly Pictish; the latter is good Irish, though in point of fact in Scotland it is confined to Pictish ground, and may therefore be of Pictish origin. To these may probably be added the preair positions ur, Gaelic air, Gaulish are, as seen in ur. Urray, G. Urra', on the Ford (àth), or possibly near the Fort (ràth). The ur of Urquhart is certainly Pictish.

In view of the number of Ross-shire rivers of fair size, it is remarkable that we can show only one abair. Aber, and that in a corrupt form, Apple-cross. This may be ascribed partly to strong Norse influence on the coast, partly to the Gaelic habit of translating abair into inbhir. To Norse influence may be due the singular circumstance that no important stream flowing into the Cromarty Firth has either abair or inbhir at its mouth; translation accounts for Invercarron, Inversithie.

In dealing with the Pictish element in detail, the following Welsh words have been compared in the text:-

araf, slow: Aradie, Inver-arity; Gaul. Arar, Arabus. cardden, brake or thicket: Kin-cardine, Ur-quhart.

dol, plateau: Dallas, Dal-keith; dol-men.

gwaneg, a wave: Loch Fannich. gwydd, wood : Bal-keith. nant, valley: Achter-need.

pawr, pasture: Porin; Inch-fuir; Pit-fuir; Bal-four; Doch-

four.

pefr, bright: Strath-peffer.

peth, portion : Pit-calnie, Pit-kerrie, &c.

prill, streamlet : Loch Prill.

rhos, moor: Ross.
tal, forehead: Tarlogie.

uchel, high: Achilty, Oykel; Ochil; Ochil-tree.

ud, a yell, blast: Cnoc-ùdais.

To these should be added the word preas, borrowed from Pictish into Gaelic; cf. W. prys. In modern Gaelic preas means "bush;" in placenames, however, it has rather the meaning of "clump" or "thicket," which echoes the Welsh prys, brushwood, covert.

In the above there is a distinct Brittonic element, which cannot be referred to Gaelic. Many other names show roots common to both branches, and are therefore difficult to classify. Thus Delny, G. Deilgnidh, might be referred to G. dealg or Cornish delc; Lainn a' Choirc, Oat-flat, may show the rare G. lann or the common Welsh llan.

VI. THE NORSE ELEMENT.

While the list of Norse names given in the text may be regarded as exhaustive for the mainland part of the county, it is not so in respect of Lewis.

Lewis and Harris are more Norse in nomenclature than any other part of Scotland, and it would be possible from Lewis alone to add a thousand names, more or less. The great majority of Lewis names are wonderfully well preserved, and once the Gaelic pronunciation is heard, present little difficulty. But there also, as on the mainland, there is a residue difficult of explanation, to some extent no doubt involving old Norse words current in common speech, but not preserved in Icelandic literature.

Bolstadr. On the mainland the distribution of the term bólstadr is analogous to that of G. baile. No name involving bólstadr is found on the West Coast; on the east there are Arboll, Cadboll, Carbisdell, and Culbo. On the other hand, we have a parallel to erg. the distribution of G. achadh in the Norse erg shieling (borrowed at an early stage from G. àirigh; O. Ir. áirge), which appears on the west in Smirsary, Kernsary, Blaghasary, Aundrary, but is not found in the east.

Composition of Norse Names.

The composition of Norse names differs from that of Gaelic names, in that the specific or qualifying part, which in Gaelic comes after the generic term, is in Norse invariably prefixed to it. Thus N. dalr, a dale, comes at the end of names, after the descriptive epithet, e.g., Slattadale, Attadale, Scamadale. G. dal, a dale, regularly stands first, e.g., Dalmore, Dalbreck, Dalnacloich. In this respect Norse resembles English; Gaelic resembles Latin. The accent in Norse names, as in Gaelic names, falls on the qualifying part, that is, in this case, on the first syllable.

Quantity of first syllable. In Norse names transmitted through Gaelic the quantity of the first syllable—which is the important one—can always be ascertained from native Gaelic

pronunciation. The quantity of the following unaccented syllable or syllables (i.e., of the generic part) is lost; long vowels are shortened, e.g., vík, bay, terminally becomes -aig. Further, in the case of polysyllabic names, or in the case of compounds consisting of three words-triple-barrelled-there is, under certain circumstances, a tendency to "telescope," i.e., to slur or even wholly jump the Crasis. middle part of the name. Thus Askary in Caithness is historically known to represent Asgrimsergin, Asgrim's Shielings; the old spelling of Inver-asdale is Inver-aspedell, G. Inbhir-àsdal. This affects only a small number of names, but where it has taken place there must, in the absence of record forms, be considerable uncertainty in restoring the part suppressed. Apart from this, the modern Gaelic pronunciation is extremely conservative in resisting corruption. A good example is Skibberscross in Sutherland, G. Slobarscaig; in 1360, Sibyrs(k)oc; 1562, Syborskeg, Schiberskek.

The hybrids that occur between Norse and Norse-Gaeli Gaelic are of a nature easily intelligible. Examples Hybrids. are Inver-kirkaig, Glen-dibidale, Strath-rusdale, Ard-shieldaig, Eilean Thannara. Here the Gaels accepted the legacy of the Norsemen, and finding such names as Kirkaig, Dibidale, &c., added on further Gaelic descriptive terms as they found occasion. The result is frequently unconscious tautology, as in Glen-dibidale, Glen-deepdale; Strathrusdale, Strath-ram's-dale; Ard-shilldinish, Cape of herring-cape, and so on. What is not found

is the conscious blending of Gaelic and Norse, e.g., it would be wholly impossible to find Norse à, river, bólstaðr, stead, dalr, dale, ey, island, vík, bay, qualified by a Gaelic adjective or noun. What we do find is the full-fledged Norse name further described by a Gaelic epithet or generic term, often unconsciously pleonastic. This is exactly parallel to the usage as between English and Celtic, e.g., the River Avon, the Moor of Rannoch, the Strathpeffer Valley. There is, however, a very small class of names where the Norse fjall, hill, has been translated into Gaelic beinn: the instances known being Goatfell, G. Gaota-bheinn, Goathill; Blaven, G. Blàbheinn, Blue-fell; Sulven, G. Sùil-bheinn, Pillar-fell, and Badhais-bheinn in Gairloch. These must be regarded as the exceptions that prove the Many Norse terms, of course, have been borrowed by Gaelic, the outward and visible sign of annexation being the prefixing of the definite article. On the mainland one of the names so borrowed was apparently tada, an in-field, of which we have a plural diminutive in Taagan, G. na Tathagan; the singular nominative is shewn in Fear nan Tathag (the genitive plural being in Gaelic identical with the nominative singular). In Lewis ordinary Norse names are sometimes found with the article, e.g., Cnoc a' Mhiasaid: the inference is that there the meaning of these Norse names continued to be understood down to a late date.

Reliable interpretation of Norse names as pre-Norse-Gaelie served in Gaelic depends on an investigation of Phonetics. Norse-Gaelic phonetics. A complete account of the interchanges between Norse and Gaelic has never so far been attempted, and that subjoined must be regarded as subject to amplification and alteration on subsequent enquiry. In the main I hope it is correct.

Vowels.

Norse. Gaelic. bakki, bac; stadn; stafr, Staffa. á á, dmat; már, Màsgeir; skári, Scárista; gás, Gàsacleit; grár, Gràdail; gjá, geòdh, geodha. klettr, cleit; hesl, Ard-heslaig; hestr, Hestaval; melr, Mealabhaig; gerði, gearraidh; Thealasvaigh. é è sléttr, Slèiteadal. gil, gil; fit, fld; skip, sgioba; rif, Riof; timbr, Teamradal. Final i is dropped: bakki, skiki. í hris, Risadal; sild, Sildeag; iss, islivig; lin, Linish; guípa, Gniba; gríss, Grisamal. hross, Rosay; kollr, Colabol; ormr, Ormiscaig. 0 ó ò hóll, tòll; hóp, ob; óss, òs; stjórn, Steòrnabhadh; hólmr, Tolm (-tuilm). kuml, Tràigh Chumil; hund, Hundagro; tunga, u u Tungavat; hlunnr, lunn. ú ù hrutr, Srath-rusdail; hus, Husabost; suli, Sulbheinn; múli, mùl (also maoil). y myrkr, Mircabat; kyrr, Kirivick; hryssa, Riseil; byrðingr, birlinn. У iù dy'r, Diùrinish. √r, Uadal. éi græn, Gréinatot. æ möl, mol; stöð, stoth; örfiris-ey, Orasay.

lviii. PLACE-NAMES OF ROSS AND CROMARTY.

Norse. Gaelic, ò straumr, Stròm; haugr, Togh; sauðr, Soay; au hraun, Ròna. ei geit, Gaota-bheinn; ciò, uidh(aoidh). ao breiðr, Breidhvat; beit, beid; steinn, Steinn. ei reynis-á, Raonasa (Ranza); dreyr-vík, Draoraig. ao ey éi reyrr, Réireig. ey-fjörðr, Euord; ey-fjall, Euval; ey-fjorðr, eu Euport. but, eyland, eilean. tjörn gen. tjarnar, (Loch an) tighearna; hjörtr ja gen. hjartar, Thartabhat. gjá, geòdh, geodha. já Ljótr, Mac-Leòid; fljót, Srath-Fleòid (Strath jó eδ Fleet); but, grjót-à, Grìde. kví, Cuidhshader; svörðr, Suardal; kv cu 8**V** 8u Suainabost. Kvaran, Cuaran. hv hvar es, far-as 1 (where is?); hvitr, fiuit.2 bh, v hvalr, Valasay. hvammr, Chamasord. ch

Norse.	Gaelic.	$Consonants\ (Non-Initial).$
k	g	skip, sgioba; thorskr, trosg; vík, -aig; skiki, -sgaig (-scaig); skata, sgat, sgait; sker, sgeir. After a consonant remains c: myrkr, Mirckabat; but Arkból, Arbol.
kk	c	stokkr, Stocanish; bakki, bac; stakkr, stac; bekkr, Becamir.
g	gh	haugr, Togh; hagi, Tao'udal (Taghadal); vágrbhaigh; Sigurð-haugr = Siwardhoch 1160; fugl, Fulasgeir. But ng stands: Tungavat, Stangarey.
gg	g	Skeggi, Sgiogarsta; egg, Aignish, eig.

¹ War of the Gael and the Gall, p. 174.

² Book of Leinster, 172a 7; 205b 48. To these may be added Hvitern (Whithorn), *Futerne*, evidently a Gaelic form.

Norse. Gaelic.

- d, t fit, fid; beit, beid; grjót, Gride; setr, Siadar (Shader); flatr, Plaid; holt, Nead-alt; hrùtr, rùta. tn final becomes t: -vatn, -bhat; t before s is dropped; hrútsdalr, Rùsdal; after a consonant remains t.
- tt t klettr, cleit; slettr, Sleit; skattr, Scatail (Sgatail); brattr, Brataig, Bratanish.
- p b gnípa, Grìba; hóp, òb, Oban; Pap-ey, Paba. But pt becomes bht, topt, tobhta.
- pp p kleppr, Cleipisgeir; kappi, Capadal.
- ð th, dh breiðr, Breidhvat; hlaða, Lathamur; taða,

 Tathag; sauða-ey, Sòa; staðr, -sta(th); stöð,

 Stoth. For -rð- in the body of a word, cf. gerði,

 gearraidh; -rð final becomes -rd, -rt, fjörðr,

 Siphort, Chamasord.
- d hund, Hundagro; -nd final becomes -id in Miasaid for mjó-sund; remains in Assynt for áss-endi; elsewhere remains; sandr, Sandabhaig.
- dd d oddi, Toddin (the point).
- l melr, Mealabhaig; but ls becomes s; háls, Thàis.
- m n hamarr, Puthar-hamar; timbr, Teamradail.
- n always except in terminal -nd, which is sometimes -id; qn initial becomes qr in Griba from gnipa.
- f f, bh klif, cliof; rif, riof; scarf, scarbh; rof, Robhanis; gljúfr, Globhur (also ? Gleadhair); örfiris-ey becomes Orasay; f before s is dropped: klifsgro, Clisgro. Initial f is apt to become p; flatr, Plaid (being mistaken for ph); fn becomes mn, nn; höfn, gen. hafnar, Thamnabhaigh, Tannara.
- th (initial) t throskr, trosg; thari, Tarigeo; Thórir, Tòrasdal. b (initial) b regularly; but, búð, genitive búðar, Putharol, Putharhamar.

Initial λ frequently developes t in Gaelic, being naturally mistaken for th, i.e., aspirated t; thus hafnar-ey becomes Tannara;

haga-dair, Taghadal; hólmr, Tolm and -tuilm; hjalli-dair, Tealladal; hóll, Tòll. In one important name at least hj becomes se: Hjaltland, Sealtainn (Shetland), or, in Reay, Seoltain.

VII. CHURCH NAMES.

Columba, the great Apostle of the Northern Picts, arrived in Iona from Ireland in 563, and two years later visited the Pictish King Brude at his palace near Inverness. The Irish monks were full of missionary zeal. On the occasion of Columba's visit to King Brude, incidental mention is made of a proposal by one of his brethren to seek "a desert in the sea" somewhere about the Orkneys. By the end of the eighth century, as we know on the reliable authority of the Irish monk Dicuil, as also from other sources. the missionaries of the Celtic Church had reached even Iceland, which, however, they abandoned before the arrival of the Pagan Norsemen in 875. There is therefore no reason to doubt that before the year 800 the Christian religion had spread to Lewis also, though about that time it must have received a severe check from the influx of the invaders. direct proofs of Celtic Church influence are three :-(1) records, (2) sculptured stones, (3) dedications and ecclesiastical terms preserved in place-names.

i. Records. Of records we have only those relating to the Monastery of Applecross, as follows:—

A.D.

⁶⁷¹ Maelruba in Britanniam navigavit (Tig. Ann.)

⁶⁷³ Maelruba fundavit ceclesiam Aporcrossan (ib.).

A.D.

722 Maelruba in Apercrossan, anno LXXX. aetatis suae et tribus mensibus et XIX. diebus peractis in XI. kl. Mai, tortiae feriae die, pausat (ib.).

737 Failbe me Guaire, Maelrubai eiris .i. Apuorcrosain .i. profundo Pelagi dimersus est cum suis nautis numero xxII. (ib.).¹

From other sources we learn that Malruba before he left Ireland was Abbot of Bangor, and that, like Columba, he was of noble birth.2 His name has been derived from mael, tonsured, and ruba, peace or patience; another quite feasible explanation is from ruba (now rudha), a promontory; Mal-ruba = Gille an Rudha, the Lad of the Point. Names were often given from the accident of place or time of birth.3 Dedications to him are extremely common, and his name assumes a variety of forms. In Ross we have Combrich Mulruy, i.e., Comraich Maolruibh, Malruba's sanctuary, to wit, Applecross. On Eilean Ma-Ruibh, Isle Maree, is a burying-ground and sacred well, whose waters used to cure insanity. In honour of him the finest of our northern lakes has changed its name from Loch Ewe to Loch Maree. Near Jamestown in Contin is Preas Ma-

A.D.

¹ 671 Malruba sailed to Britain.

⁶⁷³ Malruba founded the Church of Aporcrossan.

⁷²² Malruba died at Apercrossan at the age of eighty years three months and nineteen days, on the 21st day of April, being a Tuesday.

⁷³⁷ Failbe, son of Guaire, successor of Malruba in Apurorosain, was drowned in the open sea with his sailors to the number of twentytwo.

² Practically all that can be gathered about St Malruba is to be found in Dr Reeves' article (Proc. Soc. Scott, Antiq. vol. III.)

Cf. Mael-Mocheirigh, Slave of Early-rising; Lat. Manius.

Ruibh, Malruba's Grove, long a place of sanctity, and now the burial-place of the family of Coul. autumn fair, Féill Ma-Ruibh, was long held at Contin, later at Dingwall, where it died out within living memory. Two or three places are said to be called Suidh Ma-Ruibh, Malruba's seat, where he was wont to rest on his journeys, but I have been so far unable to verify them. One is said to be marked by a low pillar stone in a field at Bad a' Mhanaich, Monk's Clump, at the west end of Loch Rosque.

. Sculp-

Sculptured stones belonging to the Celtic Church red Stones have been found at Applecross, Rosemarkie, Nigg, Tarbat, Edderton, and Kincardine. The presence of such, most of them indicating a very high degree of skill in workmanship, is in itself a conclusive proof of strong Church influence.

Ecclesiasal Terms.

For convenience, it will be well to include all the ecclesiastical terms found, distinguishing those peculiar to the early Church from later ones.

pimhidh.

The word neimhidh, church-land; O. Ir. nemed, sacellum, chapel; Gaulish neměton or neměton, a shrine in a grove, is a pagan term grafted on to Christian usage. It is a common element in Gaulish names, e.g., Nemetomarus, great shrine; Augustonemeton, shrine of Augustus; Vernemetis, fanum ingens, very great shrine. Zeuss quotes "de sacris silvarum quae nimidas vocant," concerning shrines in woods which they call nimidae; "silva quae vocatur nemet," the wood which is called nemet. The root is seen in Latin nem-us, a grove; Gael.

nèamh, heaven. It is quite possible that the places in which the word occurs with us were originally sacred to the pagan deities of the Picts; later they were church-land. In Rosskeen are Dalnavie, Cnocnavie, and Inchnavie, Dale, Hill, and Haugh of the Church-land; all adjacent to Nonakiln, G. Neo' na Cille, in 1563 Newnakle, Glebe of the Church, viz., the ancient chapel whose ruins still exist.1 The N. Stat. Acc. mentions that in Rosskeen there were at the time of writing two glebes, one "at Noinikil, the cell or chapel of St Ninian," a derivation obviously impossible, for it would require Cill-With this goes also the assumed dedication to Ninian, who is nowhere commemorated in Ross. Eastwards of Nonakiln is Newmore, G. Neo'-mhór, of old Nevyn Meikle, Great-glebe, the exact representative of Nemetomarus above. It was church-land before the Reformation. All these names occur together. The only other instance in Ross is Navity, near Cromarty, also church-land, G. Neamhaitidh, the formation of which makes it very doubtful whether it was ever given by the Celtic Church, and strongly suggests Pictish origin.2 It recurs in Fife as Navaty, in 1477 Nevody. Rosneath, G. Ros-neo'idh, in 1199 Neveth, 1477 Rosneveth may mean Promontory of the Nemet. Nevay occurs as a parish name in W. Forfar.

¹ In 1275 we have "Nevoth et Roskevene" (Theiner, Vet. Mon.), i.e., Navie and Rosskeen. It is probable that at this date "Nevoth" included both Nonakila and Newmore.

² The well-known legend that the final Judgment is to take place on the moor of Navity may have its root in some pagan superstition.

Annat, G. annaid or annait, Ir. annoid, O. Ir. Annaid andóid, is a very old term, peculiarly and decisively characteristic of the Celtic Church. It appears to come from late Lat. antas, antat-is, glossed senatus, council of the ancients or elders. In Irish usage the annoid was the church in which the patron saint of the monastery or monastic district was educated, or in which his relics were kept. The Book of Armagh (c. 800) relates that St Patrick left Iserninus or Iarnan at a certain place to found his monastery (manche) and his patron saint's church (andooit). The exact position of the Scottish Annats is not so clear; they are at anyrate of great antiquity, indicating doubtless the earliest Christian settlements in their particular districts. We have Ach-nah-Annaid in Kincardine; Annat and Loch na h-Annaid in Nigg; Annat and Clack na h-Annaid beyond Clachuil on the way to Strathconon; Annat opposite Invermany; Annat at Torridon; and Annat at Kildonan, Lochbroom-six in all, on the mainland of Ross. In the Island of Crowlin, off Applecross, is Port na h-Annaid. In Lewis there is na h-Annaidean, the Annats at Shader; there is also an Annat in the Shiant Isles, G. na h-Eileanan Sianta, the Charmed Isles. These names must have survived through the Norse occupation from the time of the early missionaries.

cill. Cill is the locative case of O.I. cell, a church, from Lat. cella, a cell. In place-names it always means church, in modern G. churchyard. As a rule cill stands first in compounds, followed by the name

of the saint commemorated by the dedication. Sometimes, but rarely, the specific part of the compound is not a saint's name, e.g., Kildun, G. Cillduinn, appears to be the locative of Cell-dhonn, Brown Church. The Cill's of the Celtic Church may be distinguished by their dedications to Celtic saints, e.g., Kilmachalmag; names such as Kilmuir and Kilchrist are of Roman Catholic origin. In English spelling and pronunciation, but not in Gaelic, cill is apt to be confused with cùil, corner, e.g., Kilcoy; caol, narrow, e.g., Kildary; coille, wood, e.g., Kinkell, G. Ceann na Coille, Woodhead. For the Ross Cill's see index under Kil-, Cill-.

Clachan, a stone church, Ir. clochán, a stone Clachan. bee-hive monastic hut. On the mainland of Ross clachan is practically confined to the West Coast: on the east the only instance known to me is Beinn a' Chlachain, not far from the Parish Church of Kincardine. On the west, as a reference to the index will show, it is common.

Teampull, a church, borrowed from Lat. templum, Teampull. a temple, occurs only twice on the mainland, and in both cases it seems likely that the term applied not to a "temple made with hands," but to places naturally adapted to shelter a few worshippers. In the Isles it means simply church, and is regularly followed by a saint's name.

Eaglais, from Lat. ecclesia, the modern G. for Eaglais. church, occurs seldom in place-names. Beinn na h-Eaglaise above Annat, Torridon, is one of the few examples with us.

lxvi. PLACE-NAMES OF ROSS AND CROMARTY.

Scipeil. Scipeil is a late word from Eng. chapel, as is shown by initial s; a direct loan from Lat. capella would give caibeal.

Manachainn Manachainn, a monastery, abbey, priory, from manach, a monk. From the Abbey of Fearn the parish is in G. Sgir na Manachainn. The other northern example is Beauly Priory, G. Manachainn 'ic Shimidh, r. Fearn.

There were in Ross two girths or sanctuaries, Comraich. that of St Malruba in Applecross, and of St Duthac at Tain. The memory of the former is preserved in the G. name for Applecross, a' Chomraich, and of the latter by Clais na Comraich, on the Scotsburn The limits of both were road, two miles from Tain. marked by stone crosses. Reference to the Tain girth-crosses is made in the text; in Applecross one was to be seen just opposite the U.F. Church Manse till recent times, when the zeal of a Protestant mason smashed it. The most notable personages who sought to the sanctuary of St Duthac were the queen and daughter of King Robert Bruce (1306); "but that travele they mad in vane," for the influence of the English King was sufficient to induce William, then Earl of Ross, to violate the girth and surrender the fugitives. last occasion of public importance in this connection was in 1483, when William, Lord Crichton, on a charge of treason, took refuge in the girth of Tain.

Celtair. Celtair, an Irish word for church, is perhaps seen in Kildermorie, Alness, though in the absence of the Gaelic form we can have no certainty. Natives

speak only of Gleanut-Mhoire, Mary's Glen. Perhaps Kildermorie is to be regarded as a reversed form of Maryculter, a name which, with Peterculter, has never been satisfactorily explained.

Crois, a cross, appears in Crois Catrion, near Crois.

Tain; probably also in Crosshills, and Corslet.

A' Chananaich, the place of Canons, Chanonry, Cananaich, is the Gael, name of Fortrose. A Roman Catholic term.

Sgìr, a parish, is a loan from Ang. Sax. scír, a Sgir. county, now shire.

Other ecclesiastical terms occasionally found in Manach. place names are manach, a monk; sagart, a priest; Sagart. cliar, clergy; cléireach, a cleric; ministir, a minister Cleireach.—the last a presbyterian term. Cf. Ard-mhanaidh, Ministir. Priesthill, Dochnaclear, Dalnaclerach, Clach Airigh a' Mhinistir.

Traces of ecclesiastical establishments found by Norse the Norsemen on their arrival are Inverkirkaig, Church from kirkju-vik, Church Bay; Mungasdale, Monkdale, both in Lochbroom; Pabay, Pope or Priest Isle; Bayble, Priest-stead; Mungarsta, Monkstead, in Lewis.

The saints commemorated in Ross are Columba, Dedications.

Moluag, Donnan (contemporaries of Columba),

Colman, Iurnan, Malruba (already mentioned),

Fillan, Congan, Kentigerna, Fionn, Brigh, Curitan,

Ferchar, Dubhthach or Duthac, and perhaps Cormac.

No dedication to St Columba appears on the Columba. mainland of Ross. In Lewis the old church of Lochs, on Eilean Chalum-Cille (St Columba's Isle), was dedicated to him.

lxviii. PLACE-NAMES OF ROSS AND CROMARTY.

Moluag shows the honorific prefix mo, my, common with saints' names. Lu-oc itself is a pet form of Lugaid, root loug, win, whence the Celtic sungod Lugos. The saint was Bishop and Abbot of Lismore, and tradition says that he was buried at Rosemarkie. His name survives in Davach-Moluag, Fodderty.

Donnan of Eigg (from donn, brown), has his name preserved in Kildonan on Little Lochbroom, Seipeil Donnain or St Donan's Chapel in Kishorn, and probably in Ellean Donnain, Donnan's Isle, Kintail.

Colman. Colman, "little dove," was a favourite name among the Irish clerics, and in the multitude of Colmans it is impossible to be sure of the particular saint who is commemorated in the names Kilmachalmag, G. Cill-mo-Chalmaig, and Portmahomack, G. Port-mo-Cholmaig, and to whom the parish church of Tarbat was dedicated. In Portmahomack is Tobair Mo-Cholmaig, St Colman's Well. At Kilmachalmag, near the right bank of the burn not far from its mouth, there are still traces of a very small chapel adjoining a disused and sadly neglected burying-ground. East of it is Achnahannet, noted above.

Iurnan. For Iurnan v. under Killearnan.

Fillan, G. Faolan, little wolf, was the son of Kentigerna. Hence Kilillan, G. Cill-Fhaolain, in Kintail.

¹ Aberdeen Breviary.

Congan, brother of Kentigerna, is the patron Congan. saint of Lochalsh, and appears also in Kilchoan, now Mountrich, in Kiltearn.

Kentigerna, Ir. Caintigerna, kind lady, crossed Kentigerna. from Ireland to Lochalsh, according to the legend, c. 615, accompanied by her son, Fillan, and her brother, Congan. Her name is kept in Cill-Chaointeort (Glenshiel), in 1543 Kilkinterne, 1727 Kilchintorn, 1719 Killiwhinton. It will be seen that the place-names support the legend.

The existence of St Fionn is guaranteed by the Fionn. name Killin, G. Cill-Fhinn, at Garve, taken together with Loch Maol-Fhinn, Loch of the shaveling of Fionn, which is the G. for Loch Garve.

Brigh, a female saint; Cladh mo-Bhrigh is a Brigh. small burial place with remains of chapel between the public road and the sea, two miles east of Dingwall.

Curitan, G. Curadan, Latinised Queretinus, and Curitan. sometimes called Boniface, was a native of Scotland, for he is referred to as Albanus Queretinus (i.e., Curadan Albanach), cf. St Duthac. Curitan was an important personage, who flourished c. 700, a contemporary of Nechtan, son of Derili, that King of the Northern Picts who promulgated the edict of conformity to Rome in the matters of Easter and the tonsure. It is probable that Curitan was of the Romanising party, and was Nechtan's adviser in things spiritual. In Ross we have Cladh Churadain, St Curitan's graveyard, a small rectangular burying-ground north of the farmhouse of Assynt,

Novar, used within living memory, and stated to have contained stones with inscriptions and carvings. Cnoc Churadair, north of Ardoch, Alness, is St Curitan's Hill (the n of Cladh Churadain is sometimes heard as r); as the place is thickly wooded, it would be difficult to search for remains of a chapel, and I have heard no tradition. Other traces of Curitan are Cladh Churadain and Suidh Churadain at Lochend, Inverness; Cladh Churadain at Struy, Strathglass; Cladh Churadain, Tobair Churadain and Croit Churadain in Glen-Urquhart. The old church of Fearnua, in Kirkhill parish, was dedicated to "Corridon."

Ferchar (Ver-caros, very dear), is known only by a small deserted burial-place opposite Shiel School, called Cill-Fhearchair.

Dubhthach or Dubtach (Dubotācos), from Dubh, black, was a name not uncommon. Dubhthach, contemporary with St Patrick (432), was one of the nine compilers of the Seanchus Mór; another was Abbot of Iona (850-870), and there were others besides. It is generally agreed, however, that St Duthac of Tain is the one whose death is thus recorded in the Annals of Ulster under date 1065:—

Dubtach Albannach, prim Anmchara Erinn agus Albain in Ardmacha quievit.

Dubtach of Alba, chief soul-friend of Erin and of Alba rested in Armagh.

St Duthac is the patron saint of Tain, where may be seen the ancient chapel "quhair he was borne,"

¹ This venerable spot was inadvertently planted, but is now cleared and tended by order of Novar.

and Tain in G. is Baile-Dhubhthaich, Duthac's Town. Hugh Miller notes St Duthus' well near Cromarty. In Kintail there are Clachan Dubhthaich on Loch Duich, and Cadha Dhubhthaich, the name of the Bealach leading into Glen Affric.

The name of St Cormac may be commemorated Cormac. in Tobair Cormaig, Nigg. A Tain fair was also named after him (v. Tain). Cormac was the name of the brother for whom Columba sought the protection of King Brude, and who reached Orkney in

his voyaging.

All the saints above mentioned belong to the Roman Catholic Church, though by Duthac's time relations Dedications. with Rome were closer. To the subsequent period, when under the influence of Queen Margaret and her sons the Scottish Church was made in all respects to conform to the Church of Rome, belong such dedications as Kil-muir, Kirk-michael, Kil-christ, and names like Tobair Eadhain Bhaist, Port Eadhain Bhaist, Well and Port of St John the Baptist. St Cowstan's Chapel, on the Eye Peninsula, shows a dedication to St Constantine.

VIII.

It may be useful to add a short analysis of the principal terms connected with natural features, artificial structures, old occupations, plants, animals, etc., found in the names of Ross. As the Norse names of Lewis are so arranged in the text, it will be unnecessary to include them here.

Streams.

The general name for a river is abhainn, applied to all relatively large streams, and often to smaller ones, whose course is tolerably smooth. The obsolete word abh, stream, is seen in Av-och, stream place. Allt, in Irish means a wooded valley or glen, a cliff; in Welsh, a wooded cliff; connected with Lat. altus, high. Our meaning of "stream, burn," is peculiar to Scottish Gaelic, and is probably of Pictish origin. The original meaning appears in the common Leth-allt, half-burn, really half-height, applied to a burn with one steep side. Caochan, from caoch, blind, is applied to a small stream which is sometimes almost hidden by the heather. Another term for stream is glais. more common in Ireland than in Scotland. us it occurs in Glen-glass, in Fowlis G. Fólais for fo-ghlais, and in Allt Fólais on Loch Maree. A slender rivulet is feadan. The very general term uisge, water, is met in Uisge Bhearnais, water of the cleft, Kintail. A still, narrow channel between two waters is widh, a water isthmus, from Norse eid. The nearest Gaelic equivalent is eileach. Fèith, literally a vein, is applied to a bog channel. The O. Ir. word bir, denoting water, well, is seen in Poll a' Bhior, in the Applecross river. O.G. and Pictish dobur, water, gives Dobhran, Dourag, Eddirdover. A fall is eas; a combination of two or more is coneas. Cuingleum, Coylum, narrow leap, gut.

Marshes.

The Pictish name for a marsh appears to be Allan, from the root seen in Lat. pal-us. Alness, G. Alanais, means 'the place of the marsh.' Riasg means a boggy place, where dirk grass grows. Bogradh is a soft place; glaodhaich, a miry, gluey

place; càthar, a place of broken, mossy ground. A damp meadow is lòn usually; once we find cala.

The Pictish for confluence is Contin, in G. Confluences. Cunndainn, ef. Gaulish Condāte, Contion-ācum. Another Pictish term is obair, for od-ber, out-put, out-flow, corresponding to the Gael. inbhir for inber, in-put, in-flow. The real term for a junction is comar, from con-ber, joint-flow; also, though rarely, comunn. In Lewis the regular term for a river mouth is bun, bottom. The Norse for confluence is ár-mót or á-mót, river-meet, appearing as Amat.

A ford is àth; a ford-mouth, beul-àtha, pro-Fords. nounced quickly apt to be confounded with baile.

A place where crossing was wont to be made on planks sometimes involves clàr, a board, e.g., Poll nan Clàr. A place for crossing on stones is clacharan, in Lewis starran.

Camas means a bay, bend; ob from Norse hop is Sea Terms. the same; also bagh, a late word not much used in place-names. A sound, firth, or narrow is caolas or simply caol, e.g., Caolas Chromba', the Cromarty Firth; an Caol Arcach, the Orkney Narrow, i.e., the Pentland Firth. A tide race is sruth, e.g., Sruth na Lagaidh; or stròm, from Norse straumr. Parts of the Minch are called linne, pool, e.g., an linne Sgitheanach, an linne Ràrsach. The Minch itself is a' Mhaoil, the Moyle; also an Cuan Sgìth, the sea of Skye; Cuan Uidhist, the Little Minch. A shore is cladach; a stony beach, faoilinn; a sea bank, scaup, oitir; port means a harbour on the west coast; on the east a ferry, usually; aiseig, a ferry. Feadhail

is an extensive beach, or a place between islands uncovered at low tide; pl. feadhlaichean. Bodha, Norse boði, is a sunken reef; iolla, a fishing rock, usually covered at high tide. Saothair, from saobhthir, false-land or side-land, is a low promontory covered at high water, or the similar bank between an Eilean Tioram and the mainland. The shelving slope between the old raised beach and the present beach is on the west coast called faithir, probably from fo-thir; Tairbeart is a portage, isthmus.

Flats.

The level land by a river side is srath, a strath, Norse dalr. dale. The term srath is much commoner in Scotland than in Ireland, and may be rather Pictish than Gaelic. A narrow strath is gleann, a glen; a rounded glen is coire, a cauldron, corry; often narrow at the mouth. Innis, primarily an island, means commonly a haugh, river-side meadow; fan is a level place or a gentle slope; hence fanaich, place of the flat. Dail is a dale, usually by a river side; it is to be compared with Pictish dol, dal, dul, plateau. A plain is magh; a sea-plain is moroich, from mur-magh; a mossy flat is blar. Machair is an extensive low-lying fertile plain; monadh, tolerably level hill ground. In Lewis the land between machair and monadh, the strip where the houses stand, is the gearraidh, from Norse ger'di, an enclosure. Another word for a plain is clar, primarily a board. A little plain is réidhlean; a wet plain or lea, lèana, diminutive lèanag, or with us lianag, e.g., Lianagan a' Chuil-bhàicidh. Faithche means a lawn; ailean, a green; cluan, meadow.

In dealing with names of lochs, straths, glens, and corries, it is well to remember that the Celtic custom is to name each after the stream that flows through it.

A gap or pass between hills is bealach; a cleft is Hollows. bearn or bearnas. A chasm is glòm, e.g., Eas na Glòmaich, Falls of Glomach. Eag is a sharp notch; lag, a rounded hollow; slacan, a circular depression like a kiln; poll, a wet miry hollow, also, a pool; sloc, a pit, slough; còs, a nook; clais, a narrow shallow ravine.

Beinn (an oblique case of beann) with us means Heights. a high hill; in Ireland applied only to hills of medium size. Its primary meaning is pinnacle, horn, which is still kept in Eilean na Binne and in the adjective beannach, pointed. Sliabh, applied in Ireland to mountains, is very rare with us, and means rather a mountain moor. A hill of medium height is cnoc; squrr is a high sharp pointed hill; sgor, a peak. A low smooth hill or ridge is tulach; the highest tulach is Tulach Ard or Ard-tulach in Tom is a rounded knoll, with diminutive toman; a one-sided tom or toman is a tiompan. A great shapeless hill is meall, a lump; sgonn is similar, but rare; maol, maoil, means a great bare rounded hill. Aonach is (1) market place, (2) high moor; aoineadh, a very steep hill side. A broad slope is leathad; leacainn and leitir have much the same meaning. A level shelf in a hill side where one would naturally rest is spàrdan, a roost, or suidhe, a seat. Pait, a hump, sometimes a ford.

lxxvi. PLACE-NAMES OF ROSS AND CROMARTY.

Two words remain: sithean and cathair. Sithean means a fairy mound; in some of the very few cases in which it occurs with us it applies to a big rounded hill. The fairy mound is always called cathair on the West Coast, and conversely almost every cathair is a fairy mound.

The following parts of the body are found used to denote shape, position, and appearance:—Ceann, head; claigionn, skull; aodann, face; sròn, nose; beul, mouth; teanga, tongue; fiacail, tooth; bile, lip; sùil, eye; feusag, beard; bràghad, neck, upper part of the chest; uchd, breast, with its diminutive uchdan; cioch, màm, a pap; druim, a back; gualann, shoulder; achlais, arm-pit; ruigh, forearm; meòir, fingers; ionga, nail; dòrn, fist, cf. Dornie; màs, buttock; amhach, neck; tòn, rump; slios, side.

Woods. Trees. Plants.

The generic term for wood is coille; doire means a grove, primarily of oaks; bad, diminutive badan and badaidh, is a clump; gar, a thicket, is rare; preas, in modern G. a bush, is in place-names better translated clump. The Pictish cardden, a brake, occurs in Kincardine, Urquhart, and Glen-Urquhart. A tree is crann, whence Crannich. Of individual trees we have call, hazel (the modern calltuinn never appears), darach, oak; ràla, oak; beithe, birch; caorunn, rowan; giuthas, fir; cuilionn, holly; fiodhag, bird cherry; fearna, alder; sgiach, hawthorn; draigheann, blackthorn; seileach, willow; uinnsin, ash, is rare; leamh, elm, also rare and somewhat doubtful. From fiodh, wood, comes

Achnegie, G. Achd-an-fhiodhaidh, with which may be compared the Pictish Balkeith.

Among the smaller plants are aitionn, juniper; bealaidh, broom; eidheann, ivy; roid, bog myrtle; raineach, also rainteach, bracken; fraoch, heather; luachair, rushes; creamh, wild garlic; borrach, rough hill grass; giùran, cow parsnip; suibhean, raspberry; dris, bramble; samh, sorrel; feartag, sea-pink; carrachan, wild liquorice.

The regular words for promontory are rudha and Promonàrd or àird, corresponding to Norse ness. Ros, a point, occurs in Rosemarkie and Rosskeen. Sometimes, chiefly in Lewis, gob, a beak, occurs. A little promontory at the end of a rounded bay is corran, very common on the west coast. Ploc is a lumpish promontory. Maoil, a loan from Norse muli, is rare, cf. the Mull of Cantyre.

The various names for horse are each, marc, Animals. capull; a mare is làr, and is often difficult to distinguish from làr, floor, low ground; and làr, middle. Tarbh is a bull; bó, a cow; laogh, a calf (of cow or hind); gamhainn, stirk; gabhar, a goat; boc, buck; meann, kid. Caor, a sheep, does not occur, though mult, wedder, appears as applied figuratively to sea rocks; also in the Pictish Multovy; Norse, sauða, sheep, hrútr, ram, give Syal and Strath-rusdale; muc, pig, is common; torc, boar, is applied sometimes to hills from their appearance, e.g., Meall an Tuirc; sometimes from the wild boar; cat, a cat, indicates haunts of wild cats; broc, badger, is rare; cù, dog; cù odhar, otter, appears in Altchonier, G.

Allt a' choin uidhir; madadh may mean either fox or wolf. Of the deer tribe, we have damh, stag; eilid, hind; agh, hind; mang, fawn; earb, roe. Moigheach, a hare, occurs once.

The following names of birds are found:— Coileach, a grouse cock; clamban and clambag, a kite; speireag, a sparrow-hawk; seabhag, a hawk; fitheach, a raven, also the old word bran, raven; iolair, an eagle; feadag, a plover; druid, a thrush; còrr, a crane; lach, tunnag, a duck; leirg, black throated diver; gèadh, a goose; calman, a pigeon; eala, a swan; sgarbh, a cormorant.

Dwellings.

A house is tigh. The regular word for a homestead is baile, so common in Ireland. The distribution of this term in Ross is remarkable. Easter and Mid Ross it is extremely common, occurring over eighty times. On the west there are only four instances, Balmacarra in Lochalsh, Baile Shios, Baile Shuas, and am Baile Mór (= Flowerdale) in Gairloch; in Lewis there is only Balallan. The absence of baile in Lewis is natural: the townships are denoted by the Norse ból-staðr and staðr. On the West Coast its place is taken by achadh, a cultivated field, which is correspondingly rare in the east. The distribution of achadh is over forty in the west, to about twelve in the east. The Pictish pett so common in Easter Ross has already been noted. Both, a booth, hut, occurs only in na Bothachan, Boath, and perhaps in Claonabo in Kintail. This is another term the distribution of which throughout the Highlands deserves investigation. It is very

common along the valley of the Caledonian Canal, also in certain regions of Perth and Stirling, extremely rare north of Inverness. The obsolete fasadh, a dwelling, is frequent; outside of Ross it occurs in such names as Fassiefearn, Teanassie, Foss. Another much less common term of the same meaning is astail. A shieling hut was called longphort,1 which appears in Loch-luichart, and in the form of Longard, Lungard. Treabhar, as a collective noun in common use in Easter Ross, meaning farm buildings, is found once only in Tornapress, G. Treabhar nan Preas. The ancient fortified places are represented by dùn, ràth, lios. The site of a ruined house is làrach; a ruin with walls standing and roof fallen in is tobhta.

A cultivated field is achadh (shortened into ach, Cultivation acha, achd), the distribution of which has been and Enclosures. noted above. Another word in common use for field is raon; a lea field is glasaich; a park is pàirc, an early loan from English; bàrd, very common in Mid Ross, means, usually, enclosed meadow. Iomair is a ridge or rig; feannag, a lazy-bed; gead, a narrow strip of land. Gart is enclosed corn-land; diminutive goirtean; ceapach, a tillage plot. Terms connected with enclosures are eirbhe, now obsolete, a fence, or wall; dlg, a moat; crò, a sheep fold, with its variant crà, a cruive; buaile, a cattle fold; fang, a fank; geata, a gate; cachaileith, a field gate, or hurdle. A tidal weir for catching fish is cairidh; an arrangement for catching fish in a stream by

¹ Taylor, the Water Poet, who travelled in Scotland in 1618 and saw a hunting in Marr, mentions the "small cottages, built on purpose to lodge in, which they call Lonquhards."

means of the *cabhuil* is *eileach*, applied also to a narrow shallow stream joining two lochs, or to a mill-lade. *Eileag*, now obsolete, appears to have been a V-shaped structure, wide at one end, narrow at the other, into which deer were driven and shot with arrows as they came out.¹

Together with the general term arbh, corn, Crops which occurs thrice, there are several names involving seagail, rye; Lainn a' Choirc is the Oatflat; lion, flax, occurs twice.

In connection with the preparation of corn for Occupations food are ath, a kiln; eararadh, the process of parching; muileann, a mill. Sabhal, a barn, is Customs. fairly common, as also bàitheach, a cow house. Cnagan na Leathrach, and possibly the Sutors, are connected with tanning. Allt and Muileann Luathaidh commemorate the fulling of cloth. Gobha, a smith, occurs in Balnagown and Ledgowan. Ceardach, a forge, smithy, has sometimes reference to ancient smelting works. The seventeenth century works on Loch Maree side give a' Cheardach Ruadh, the red smithy, Fùirneis, Furnace, and Abhainn na Fùirneis, River of the Furnace. The old practice of making peat charcoal gives rise to Meall a' Ghuail. The shieling custom gives the numerous names involving Flax was steeped at the Lint-pools and Tobair nam Puill Lin, and linen was bleached at Balintore. Balleigh means Leech's or Physician's stead. Baronies with power of pit

¹ Another name, not found in Ross, for a similar arrangement, but not necessarily artificial, is *Elvig*, G. Iolairig.

and gallows have left traces in the not uncommon Cnoc na Croiche, where men were hanged, and Poll a' Bhàthaidh, where women were drowned.

The old standard measure of land in Pictland was the dabhach, originally a measure of capacity, 'vat.' The extent of the dabhach varied according to the land and the locality. It is usually given as four ploughgates, but must have been often less. Many names involving dabhach are found all over the mainland part of Ross. Lewis was divided into The word usually appears in fifteen davachs. English as Doch; in E. Ross the Gaelic form is do'ach. A half-davach is leith-do'ch, Englished Lettoch, or sometimes Halfdavach, whence Haddach, Haddo. Further divisions of the davach appear to have been the ceathramh, fourth part, and the ochdamh, eighth part, whence Balcherry, Ochto or Ochtow.

The old Gaelic practice of division into fifths survives in the name Coigach, Place of fifths.

The oxgate appears doubtfully in Midoxgate; the rental of 1727 gives Mickle Oxgate and Middle Oxgate as divisions of Ruarach in Kintail. merkland survives in Drumnamarg in the Black Isle, and in 1538 appear "the four merklands of Eschadillis" (Eskadale, Ashdale), somewhere in Strathconon. But apart from the davach and its divisions, the representation in place-names of these old land measures is trifling.

Aon, one, is found in Leathad an aon Bhothain, Numerical Hillside of the one hut. Names involving the numerical dà, two, are not uncommon on the West

Land Measures.

Combinations.

Coast, e.g., Achadh dà Tearnaidh, Field of two Descents; Cnoc dà Choimhead, Hill of two prospects; Ach' dà Dòmhnuill, Field of two Donalds; Ach' dà Sgaillt, Field of two bare places; Poll dà Ruigh, Wet hollow of two slopes. In the eastern part the only examples met are Cnoc Dubh eadar dà Allt a' Chlaiginn, Black hill between the two burns of the Skull, and Ach' dà Bhannag, Field of two Cakes. Tri, three, is found in Sgeir an Trithinn, Trinity Skerry, a sea rock with three humps. Cóig, five, is the base of Coigach, Place of Fifths. Seachd, seven, occurs in Fuaran seachd Goil, Well of seven Boilings. Leth, half, is frequently prefixed to denote one-sidedness. Lethallt, half-burn, really half-height, describes the valley of a stream with one steep side; leth-ghleann, half-glen, is of similar meaning. Leth-chreag is a one-sided rock; leitheach, a one-sided place, half-place, e.g., the narrow strip of land between loch and hill; Norse skiki, So lethoir, half-border, similar in meaning to Welsh lledymyl = G. leth-iomall, border near the edge, which exactly describes Learnie, on the south side of the Black Isle, sloping down to the sea-cliffs. The very common leitir is probably for leth-tir, half-land, sloping hill-side.

Historical Personages.

Fights of olden times are commemorated in such Events and names as Blar nan Ceann, Knocknacean, Ath nan Ceann, Moor, Hill, and Ford of the Heads; Allt nan Chuimheag, Burn of Worms; Bealach nam Brog, Pass of the Brogues; a more recent battle (1719) has left its mark in Sgurr nan Spainteach, Peak of

the Spaniards. Cadha na Mine, Path of the Meal, and other names near it, are connected with the '45. Leac na Saighid and Sgùrr na Saighid recall old feats of archery. One of the most interesting names is Scotsburn, G. Allt nan Albanach, in connection with which are Carn nam Marbh, Dead men's Cairn; Lochan a' Chlaidheimh and Bearnas a' Chlaidheimh. Sword Lochlet and Sword Cleft. That a considerable battle was fought here is practically certain; also that Albanaich, "Scottis men," were engaged in it. The curious thing is that the burn should have been named from the Albanaich, Scots, and not from their opponents, as might have been expected. It looks as if from the standpoint of the namers the Albanaich were regarded as strangers. They may have been Lowland Scots.

The great Pictish name Nectan appears in the obsolete Dalvanachtan, i.e., Nectan's davach, also in Cadha Neachdain, Nectan's Path. The latter is one of the many steep paths in Nigg Rocks, and from the fact that near it is a cave called Uamh an Righ, the King's Cave, one is inclined to connect it with the Pictish King Nectan, son of Derili, who flourished circ. 715. This king had a remarkable and chequered career, one of the incidents in which was his joining the Church or becoming a recluse. The scene of his clericatus is unknown, but it may be plausibly conjectured that he spent some part of it in Uamh an Righ.

The great forest or hunting ground of Freevater, G. Frith Bhàtair, Walter's Forest, in which Leabaidh Bhàtair, Walter's Bed, occurs twice, most 'probably derives its name from Walter, that son of the fourth Earl of Ross who fell at Bannockburn, v. p. 12.

Glaic an Righ Chonanaich, Hollow of the Strathconon King, is a somewhat surprising name, for which v. p. 249. The West Coast names are rich in references to local men and events of note. legendary heroes we have Fionn, Diarmad, and Oscar, all of the Fenian cycle. The widely spread story of Diarmad's tragic death is located with considerable circumstance in Kintail. A reference to Fign seems to be contained in Suidheachan Fhinn. Fenian legends are attached to Feith Chuilisg, Loch Lurgainn, Cnoc Farrel, Clach nan Con Fionn, Coulin, but several of these have obviously been invented to explain the names. The Fenians appear in Coire na Féinne, and legends of their huntings are connected with Squrr nan Conbhairean. hero Oscar's name is found in Buillean Osgair, Oscar's Strokes—certain claisean or gaps on Little Lochbroom. From the great battles of modern time we get Camperdown, Waterloo (near Dingwall), and Balaclava (or Balnuig). Maryburgh, near Dingwall, was named from Queen Mary, wife of William of Orange, A good deal of fancy nomenclature has arisen in Easter Ross within the last century and a half, e.g., Mountgerald, Mountrich, Petley, Arabella, Invergordon, and others, in English—not to the same extent in Gaelic—displacing the old names.

Under this head may be noted our one certain instance of druidh, a Druid, viz., Port an Druidh,

the Druid's Port, with Cadha Port an Druidh, the Druid's path near it, both in Nigg, old names doubt-The term druineach, which occurs with us in Airigh nan Druineach, Cladh nan Druineach, Druineachan, Poll and Drochaid Druineachan is frequent elsewhere, e.g., Carn nan Seachd Druineachan in Glen Fintag, Inistrynich is Lochawe, Cladh nan Druineach in Iona, Tigh Talmhaidh nan Druineach (Earth House of the D.), a round house or broch in Assynt. The word is sometimes equated with druidh; it is based on O. Ir., druin, glossed glice, wise, clever; and druinech in Ir. means an embroideress. The exact significance of it in our place names is far from clear. Logan' takes it to mean cultivators of the soil as opposed to hunters, which may represent a genuine tradition. Martin makes mention of little round stone houses in Skye capable only of containing one person, and called "Tey-nindruinich, i.e., Druids' House." Druineach, says Martin, signifies a retired person much devoted to contemplation.

Some miscellaneous terms omitted above follow. Croit, a croft, with its variants creit, crait, cruit, is common in Easter Ross. The Exchequer Rolls supply an interesting record of the crofts held by the minor officials of a great castle, v. p. 146. Linne, besides meaning a pool in a river, is used to denote a part of the sea near the shore, also a bay. Crasg, a crossing, generally, if not always, applies to a

1 Scottish Gael, II., 72 (ed., Dr Stewart).

² The Greek equivalent λίμνη has exactly the same meanings in Homer.

crossing over a ridge. Gasg, diminutive gasgan, is explained at p. 208. Cadha is usually a steep, narrow path, but is sometimes applied to steep parts of a regular road, e.g., an Cadha Beag and an Cadha Mór, near Gruinard. By Bac we mean in E. Ross a peat moss; in the west the primary sense of bank, ridge, is preserved; Norse bakki. Grianan means a sunny hillock, or a place, e.g., good for drying peats. Roinn, a point, occurs in Roinn an Fhaing Mhóir. Botag is a wet or soft channel in a peat Rabhan, after much search, I took to mean water lily, and from one description of it that seemed But another and better authority had no hesitation in defining it as a long grass growing in shallow, muddy parts of lochs or pools, and formerly used for feeding cattle, an account of it which I have had since confirmed beyond doubt. The word is almost certainly a Pictish loan, to be compared with Welsh rhafu, to spread; rhafon, berries growing in clusters. It occurs frequently in Sutherland place-names. A similar kind of grass growing in pools and lochs is barranach, from barr, top.

PLACE · NAMES

OF

ROSS AND CROMARTY

	•	

PLACE-NAMES OF ROSS AND CROMARTY.

KINCARDINE.

Kincardine—Kyncardyn 1275—G. Cinn-chàrdain; 'cinn' is the locative case of 'ceann,' head; càrdain is of common occurrence in names on Pictish ground, cf. Adamnan's Airchartdan, now Glen-Urquhart, Plus-carden, Carden-den, and the various Kincardines and Urquharts. Though not found in Gaelic, it appears in Welsh as 'cardden,' a wood, brake, whence Kin-cardine means Wood-head or Wood-end. The name originally no applied only to the immediate neighbourhood of the church; whence it extended to the district served by the church, i.e., the parish. Such is the origin of most parish names. The parish falls into two divisions: the part drained by the Carron and its feeders, and the part beyond the watershed, toward Sutherland. We shall begin with the former.

Carron—There are two rivers Carron in Ross, and some half-dozen elsewhere in Scotland, all characterised by roughness of channel. The root is kars, rough, and, on the analogy of Gaulish rivers

such as the Matrona, the primitive form of Carron would have been Carsona. It is doubtless pre-Gaelic, that is to say, Pictish; cf. Carseoli in Italy.

Pools in Carron are: Poll na muic, sow's pool, opposite Gledfield; poll a' chapuill, horse pool, near Braelangwell; linne sgàinne, pool of the burst, a large dam-like pool opposite Dounie; poll an donnaidh, pool of the mishap; poll an t-slugaid, pool of the gulp or swallow. With the last named we may connect Braghlugudi, which appears in 1529 as belonging to the Abbey of Fearn, and no doubt refers to the braighe or braeface above the pool. In 1623 appears "part of Carron called Polmorral," still known as Pollmòral. Mr Macdonald (Place-names of West Aberdeenshire) collects the following instances of this name: Balmoral, Polmorral on Dee near Banchory, Morall in Stratherne, Drummorrell in Wigtown, Morall and Lynn of Morall in the lordship of Urquhart, Morall mor and Morall beag on Findhorn. Mr Macdonald suggests mor choille, great wood, which is far from suiting the phonetics. The examples collected above may not all be of the same origin (Morel at Tomatin, for instance, is in Gaelic Moirl), but the second part of Poll-moral above can hardly be other than mòral, majestic, noble. The pool in question is one of the largest on the river. Craigpolskavane appears on record in 1619, and appears to refer to a pool somewhere below Craigs, near Amat. There is a Loch Sgamhain in Strathbran.

Esbolg—Waterfall of bubbles, appears on record in 1657. On one of T. Pont's maps it is located on the river now known as the Blackwater, which joins the Carron at Amat, but on the old map called Ayneck (perhaps from confusion with the Eunag, a tributary of the Oykell). There is a large waterfall on this stream near Croick, now Eas a' mhuilinn. Perhaps, therefore, Esbolg is the "Big Fall" on Carron. Balgaidh, bubbly stream, is the name of a river in Applecross; cf. also the better known Strathbhalgaidh, Strathbogy. Working from the eastern part of the parish along the south side of Carron, we have

Ardchronie, G. àrd-chrònaidh, an obscure name; ard, of course, means height or promontory; crònaidh may be from either crón, dark brown, or crón, a hollow, both found in Irish names. Dr Joyce gives Arderone in Kerry as meaning brown height, and Arderony appears in the "Four

Masters."

Gradal—G. Gradal, Norse Grá-dalr, gray dale; now usually called Badvoon.

Allt Eiteachan—(O.S.M. Allt na h-éiteig), probably from éiteach, root of burnt heather. 'an fhéill éiteachan,' the Kincardine market.1

¹ The old-established Feill Eiteachan, the winter market still held at Ardgay, is said to owe its name to a certain quartz stone (clach éiteag), the old custom being that the market was held wherever this stone happened to be at the time. The stone was sometimes shifted west by the Assynt men, and east by the men of Ross, but finally it was built into the wall of the present Balnagown Arms Hotel at Ardgay, and so the market has ever since been held there. I give the story for what it is worth. Ma's breug bhuam e, is breug thugam e. But éiteachan cannot be based on éiteag, which is a loan word from English heetic (Macbain).

Tigh'mhadaidh—Dog's (or wolf's) house.

An garbh choille—The rough wood.

Ardgay—G. ard gaoith, windy height. A deed, granted in 1686 to erect it into a burgh of barony, was never carried into effect.

Near it is Carn Deasgan, apparently the remains of a broch. There are numerous mounds near it. Less than half-a-mile away is Cnoc ruigh griag, hill of the pebbly slope. It bears marks of fortification on its western brow, and this side is studded with tumuli.

Badavoon—G. bad a' mhun ('n' long). This is the highest lying place with traces of cultivation in the locality. 'Mun,' with long 'n,' seems to be a dialectic form of 'muine,' just as 'dun,' with long 'n,' is heard for 'duine;' muine means, according to O'Reilly, thorn, brake, mountain, and the last, if it can be relied on, would suit the situation—mountain clump. Joyce, however, gives muine only in the sense of 'brake,' and Lhuyd has it 'thorn-tree;' cf. Bad a' mhuin bheag and Bad a' mhuin mhòr in Coìgach.

Gledfield—A translation of G. leth'-chlamhaig, half (i.e., half-strath) of the buzzard. The word is usually clamban, a masculine diminutive, while clambag is of feminine form. The place is known also as 'lòn na speireig,' sparrow-hawk mead, but the other form is supported by the records: Lachelawak, 1529; Lawchclawethe, 1561, as belonging to the Abbey of Fearn; Lachelawy, 1606; Lachelaveig, 1643. A third form given me

is Leac 'chlamhaig, which also satisfies the written forms.

An t-sean bhaile—Old town, a very common name. Clais a' bhaid choille—Wood-clump dell.

Lon dialtaig—Bat-meadow (Upper Gledfield).

Dounie—Dùn, fort, with extension. There are traces of an ancient fort.

Ruigh na mèinn—Ore-slope. The epithet 'na mèinn,' literally 'of ore,' is usually applied to places where the water shows signs of oxide of iron.

An airigh fhliuch—The wet shieling.

Alltan Domhnuill-Donald's burn.

Gruinard or Greenyards, Croinzneorth 1450, Gruinyord 1528; Norse grunnfjörðr, shallow firth; cf. Gruinard in Lochbroom and Gruineart in Islay.

Na h-òrdan—The heights, from àrd, high. The common tendency to change 'a' into 'o' is particularly strong in Strathcarron.

An fhànaich—The declivity; fànach, of which fànaich is locative, is a derivative of fàn, a gentle slope, which is itself a common element in placenames, e.g., Balnain (but Balnain in Badenoch is beul an àthain, ford-mouth); cf. also na fàna, the Fendom, Tain.

Bun an fhuarain-Well-foot.

Croit na caillich-Old wife's croft.

Dal na crà—Dale of the (sheep) fold, or, possibly, cruive; crà is a variant of crò, and is here feminine, if, indeed, it is not, as it may well be, for dal nan crà (gen. pl.)

Grianbhad—? Sun clump; but it may be Norse grunn-vatn, shallow loch.

Dalbhearnaidh-Dale of the cleft.

Bail' an achaidh—Town (i.e., homestead) of the cultivated field.

Amat—Amayde 1429; Almet 1643, G. àmait, from Norse á-mót, river-meet, confluence, to wit, of the Carron and the Blackwater rivers. There are also Amat in Strath-Oykel and Amat in Strath-nasealg, Brora, while the records show an Amot in North Kintyre 1643 (Reg. Mag. Sig.), in Islay 1614. Amat in Strathcarron is in two divisions, Amat na' tuath (of the husbandmen) to the south of the Carron, and Amat na h-eaglais (of the church) on the north side. There is still a tradition of a church having once stood on the 'claigionn,' above the present Lodge, and in 1609 there appears 'Amott Abbot under the barony of Ganyes, called of old the Abbacy of Fearn'; also in 1611 Ammoteglis, and Amad Heglis, T. Pont. 1608. The spelling Almet is of no significance beyond that the 'l' shows that the initial vowel is long.

Bail' an fhraoich—Heather-stead.

Baile Chaluim-Malcolm's-stead.

Bail' an dounie—G. bail' an donnaidh, town of the mishap. Near it is a pool in Carron, poll an donnaidh, so called, doubtless, from some drowning accident.

Bail' an lòin—Town of the damp meadow.

Baile mheadhonach-Mid-town.

Bail' uachdarach—Upper-town. Dal-ghiuthais—Fir dale.

An garbh allt-The rough burn.

Gar nan aighean—Thicket of hinds; from gar comes the diminutive garan, thicket. On it is Drochaid chaolaig, bridge of the little narrow place, over the Carron. The green place (lùb) on the Glencalvie side was known as bail bean an dro'idich, town of the bridge-wife, but a still older name for it is said to have been Tuitimtairbheach. There may be here a confusion with the well-known place of that name at Oykell: my informant was born and bred at Gar nan aighean. Also Coylum. i.e., cumhang-leum, narrow leap; cf. Cuilich in Rosskeen.

Glencalvie—G. Gleann Cailbhidh, cf. Loch Cailbhidh in Lochalsh. A Glencalvie man (there are still such, but not in the Glen), is known as a 'Cailbheach.' Glencalvie was, and is, noted for its herbage, and so are the shores of Loch Calvie: the root may therefore be calbh, colbh, plant-stalk; Ir. colba, wand; Latin culmus, stalk, calamus, reed.

Coire mhàileagan—V. Glenshiel. The waterfall at the mouth of the Corry was given by two informants, both natives of Glencalvie, as Eas càraidh and Eas càdaidh.

Dibidale—'The half-davach of Debadaill' 1623, G. Diobadal, from Norse djúpr, deep; dalr, dale, djúpidalr, 'deep-dale,' which accurately describes this beautiful, but now solitary, glen. There is a Glen Dibidil in Rum, Mull, Skye, and Lewis; cf. also Diabaig, Gairloch.

Sallachy—Salki 1529, on record as pasture land of the Abbey of Fearn; from saileach, the old form of 'seileach,' willow; Ir. sail, saileóg, with meaning 'place of willows.' For formation cf. Lat. salictum, from salicetum, a willow copse, cf. Sallachy on Loch Shin, Sallachy in Lochalsh, Sauchie-burn; also Salachar in Applecross, Salacharaidh, Loch Nevis. At the head of Strathcarron, forking off to the right, is

Alladale—G. Aladal, probably Ali's dale, from Ali, a Norse personal name.

Glenmore Glenmoir, 1619; great glen.

Deanich—G. an dianaich, the steep place; a locative of dianach from dian, steep, a name which well fits the place.

Meaghlaich—A place where the road crosses by a ford to Dianich; locative of mang-lach, place of fawns; cf. coire na meagh, between Dibidale and Lochan a' Chàirn. On one of Pont's maps it is marked Meuloch. Above it is sròn 'n ùgaidh. Near it is

An giuthais mosach—Pont's Gewish Moussach; Gyrissmissachie 1619, Reg. Mag. Sig. (where the transcriber is surely at fault), the nasty fir wood.

Toroigean: oigean, from og, young, is used as a sort of nick-name; the name therefore means Oigean's torr, or the youth's knoll. On the north side of the Carron we have

Invercarron-Estuary of the Carron.

Baile na coite—Boat-town; cf. Sròn na coite on Loch Maree.

Langwell-Norse, lang-völlr, long-field.

Cornhill—G. Cnoc an airbh; Knokinarrow, 1642;
O. Ir. arbe, corn; later Ir. arbar, genitive arba,
whence our modern Gaelic arbhar. The form
'arbh" occurs also in Cnoc an airbh, Urray, and
in Ard-arbha, Lochalsh.

Syal—Seoll 1578, Soyall 1642; G. saoidheal; locally explained as 'suidhe fala,' seat of blood; but it is

Norse sau a-völlr, sheep-meadow.

Culvokie—G. culbhòcaidh; hobgoblin's nook; it has an uncanny reputation; so has Poll-bhòcaidh at the foot of Glenmore; cf. Culboky in Ferintosh.

Cadearg-G. an cadha dearg, the red steep path.

Culeave—G. Cul-liabh, apparently for cul-shliabh, back (or nook) of the mountain moor; cf. for formation Cul-charn, Culcairn.

Balnacurach—Town of the curachs or hide boats; cf. Balnacoit above.

Hilton-Bail' a chnuic.

Corvest—G. coire-bheist (accented on first syllable), locally explained as 'the monster's corry.' There is a very deep gully at the place, which gives colour to this, but the accent is against it.

An t-allt domhainn-Deep burn, flowing through

the corry just mentioned.

Braelangwell—G. bràigh-langail, upper part of Langwell.

Bàrd an asairidh—Asair, or fasair, good pasture; bàrd is a somewhat uncommon word, but known

in Badenoch in the sense of 'meadow.' In Boath, Alness is Bàrd nan laogh, and in Glen-Urquhart is a meadow called 'the Bàrd.' The present name therefore means 'the meadow of good pasture.' Near Bàrd nan laogh in Boath there is curiously enough 'an asaireadh,' the Assarow. Bàrd seems borrowed from Norse barð, meaning first, beard, then fringe, edge (cf. a hill, etc.,) hence applied to the land on the edge of a river, which is the situation of the Strathcarron, Boath, and Glen-Urquhart 'bards.'

Scuitchal—Scuittechaell 1642, Skuittichaill 1657, ? Skatwell 1584, Skuddachall, Pont, G. Sguitchathail. Scuit is a locative of sgot, a piece of land cut off from another, a small farm; cf. the Scottish 'shot,' a spot or plot of ground. The second part of the compound is most probably the personal name Cathal, Cathel, the meaning of this being Cathel's section or croft.

Craigs—G. Tigh na creige, Rock-house, from the rocky hill behind it. Pont's map shows Kreigskawen about this spot, and in 1619 we have Craigpolskavane.

Glaschoille-Green wood; Glaischaill 1619.

Lub-conich-Mossy bend.

Lub-na-meinn—Bend of the ore (irony water).

Letters-Na leitrichean, the hill slopes.

Croick—G. a chròic; 'gillean na cròic' occurs in a Strathcarron song; the word is thus feminine. It may be a locative of cròc, an antler, thus meaning 'a branching glen, or side glen,' which would suit the locality; a locative of cròg, paw, hand, is also possible, in which sense the common 'glaic' might be compared. The latter meaning suits the Croick in Glencasley, Sutherland. A diminutive of crò, sheep-fold, has been suggested, but the difficulty here is that crò, being masculine, would give crò-an, unless, indeed, we may suppose crò to have been dialectically feminine.

Strathcuillionach means as it stands, 'holly strath;' there is, however, a strong local tradition that the older Gaelic was 'srath cuireanach,' from 'car' a turn; hence, winding strath. The stream which flows through it is certainly very winding, and the change from 'r' to 'l' is quite possible. In its upper reaches this stream is called Allt a ghlais àtha, burn of the wan ford. In the high ground adjoining Strathcarron are

Garvary—G. garbhairigh, rough shieling. The termination -ary is usually best regarded as an extension of the adjective, but as there actually were shielings at Garvary, it may be taken as airigh.

Meall na cuachaige—Cuckoo hill; possibly hill of the little 'cuach,' or cup-shaped hollow.

Meall Bhenneit—Apparently Bennet's Hill; cf. Bennetfield in the Black Isle, G. Baile Bhenneit.

Coire bog—The wet or soft corry.

Sròn na saobhaidhe—Point of the den; usually called sròn saobhaidhe.

Càrn Bhren—So often in Gaelic, but a Glencalvie man, who ought to know, called it Càrn Bhreathainn. There is a legend connecting it with Fingal's dog Bran. He entered a cairn there, and was never seen again. It means Raven's Cairn.

Carn salach—'Dirty' cairn, from the broken and boggy nature of its surface.

Càrn an liath-bhaid—Hill of the grey clump.

Creag na ceapaich—Rock of the tillage plot. Ceapach (Keppoch) is one of the commonest names in the Highlands.

Cnoc na Tuppat—Locally derived from the English tippet, from the appearance of the vegetation on its rounded top; but it is more likely from 'tap.' a rounded mass or lump, which gives in Ireland Topped, Tapachan, Toppan, &c. (Joyce).

Creag Riaraidh—So the O.S.M., but G. creag(a)-raoiridh, the rocky termination of the ridge behind the old lodge of Glendibidale. There is in Tarbat a famous cave called toll-raoiridh, and below Achtercairn, Gairloch, is Leac raoiridh. This somewhat difficult name may be from roithreim (O'.R.) a rushing (ro, very, and rethim, run), and may have reference to the very stormy nature of the place.

Leaba Bhaltair—Always called Leabaidh Bhàtair, Walter's Bed, is on a hill on the south side of Glendibidale. There is another similar place bearing the same name on Alladale ground. Who the Walter in question was may be considered doubtful; but in any case the name must be connected with Frivater, 'fridh Bhàtair,' or Walter's forest. The probability is, and I

believe there is a tradition to the effect, that the Walter whose name we find among these wild hills was one of the early Rosses of the line of Ferchar Mac an t-sagairt. The name is old, for it is stated in the Chronicle of the Earls of Ross that Paul Mactyre (fl. circ. 1360) acquired inter alia Friewatter. Sir Walter Ross, son of William, the fourth Earl, fell at Bannockburn, and, as he was evidently a noted man, being recorded as the dear friend of Edward Bruce, he may be the eponymus of Walter's Bed and Walter's Forest. The next choice would be Sir Walter de Lesley, who married Euphemia, daughter of William, the sixth Earl, and regarding whom William, in 1371, addresses a 'querimonia' to King Robert II., complaining of the way in which his lands had been given to Lesley. But the reference in the Chronicle of the Earls of Ross, though perhaps not decisive, points to the existence of the name before Sir Walter de Lesley's time. With regard to Paul Mactyre, I may say in passing that tradition makes him a freebooter. He may have been, and probably was, a man of his hands, but he is said to have been a great-grandson of the King of Denmark, and he certainly married the niece of Hugh of Ross, Lord of Fylorth, and obtained the lands of Gairloch by grant of William, Earl of Ross, in 1366; and in 1365, by grant of Hugh of Ross, the lands of 'Tutumtarvok, Turnok, Amot and Langvale in Strathokel.' His pedigree, as given by Skene, connects him closely with the

Rosses or Clan Anrias, for it makes him fourth in descent from Gilleanris (modern Gillanders). He was therefore highly connected, and held a respectable position, and his descendants, the Polsons, have no reason to feel ashamed of him.

Creag Illie—G. Creag-illidh. 'Illie' has exactly the same sound as in Bun-illigh, Helmsdale, where it represents Ila, the Ptolemaic name of the Helmsdale river. Creag Illie stands just about the westend of Glendibidale, not far from the source of the stream, now nameless, which runs through the glen, and though, of course, the case does not admit of certainty, 'Illie' may here also be the old river name; cf. the rivers Isla, and for root German 'eilen,' to hurry. Cf. also G. 'èaladh' (Macbain's Dict.).

Creag Ruadh—The red rock; near Creag Illie.

Dùnach liath—The grey place of dùns; Leac Gorm, the green hillside; and the Dùnan liath, grey little dun, are beyond Coire Mhalagan.

Carn Speireig—The sparrow-hawk's cairn.

Leab' a' Bhruic—The badger's lair.

Beinn Tarsuinn—'The cross hill,' which bars the head of Dibidale and of Coire Mhalagan.

Feur mor—The big grass.

Cròm Loch—The bent loch—descriptive of its semicircular shape.

Lochan Sgeireach—The little rocky loch.

Meall na Raineich—Hill of bracken.

An Socach—The snouted hill.

Sròn gun aran—Bread-less point—a quaint name.

Allt a mheirbh ghiuthais—(O.S.M., allt a mhòr ghiuthais). T. Pont, phonetically but accurately, has it 'alt very gewish,' 'burn of the slender pine-wood.' Mearbh is a variant of meanbh.

Loch Sruban—G. Loch Struaban. 'Lochen Stromannach so cald from great golden heared trowts' (Pont). What 'heared' means I cannot conjecture; the letter rendered h is doubtful, otherwise the MS. is perfectly clear. It is interesting, however, to know that 'struabanach math bric' is still locally used to denote a good-sized trout, such as are the trout of Loch Struaban. The root may be sruab, to make a paddling noise in water (H.S. Dict.); a 'sruabanach' would thus mean a fish that lashes the water.

Coire mòr—The great corry.

Meall am madadh: prop. Meall a' Mhadaidh— Dog's, or perhaps wolf's, hill.

Bodach mor and Bodach beag—The big and the little old man.

Meall nam fuaran—Hill of springs.

Allt a' chlaiginn—Skull burn. A 'claigionn' is usually a skull-shaped hill; but sometimes it means the best field of a farm.

An Sgaothach—'Sgaoth,' swarm; place of swarms; cf. 'sguabach,' place of 'sweeps' (of wind).

Allt a' ghuail—Coal burn; what the coal is, I have not learned; but cf. meall a' ghuail.

Creagloisgte—Burnt rock.

Carn a' choin deirg-Cairn of the red dog.

Sithean ruarach—Sithean, a round hill, diminutive of sith, a fairy seat; ruarach, an extension of ruadh, red; cf. Ruarach in Kintail.

Coir' an t-seilich-Willow corry.

Cnoc an tubaist—Hill of the mischance.

Corriemulzie—G. coire muillidh, mill-corry; cf. Corriemulzie in Contin and in W. Aberdeenshire, Mulzie in Kiltarlity. Mr J. Macdonald suggests 'maoile,' corry of the hill brow, but the Gaelic pronunciation at once negatives this. In Corriemulzie, it appears from local information, there were at one time or other no fewer than seven mills, the sites of five of which can still be pointed out. The Garve Corriemulzie is also a place of old habitation, where there were, doubtless, mills. Muileann, a mill, has a genitive muilne, which readily becomes muille.

Abhainn dubhach-Sad river.

Mullach a' chadha bhuidhe—Stop of the steep yellow path.

Allt rappach—Noisy or dirty burn.

Creag Eabhain—Gladsome rock; cf. Beinn Eibhinn in Badenoch, which is a hill with good outlook.

Allt Tarsuinn—Cross burn, from loch na bithe, pitch loch (from pine wood); cf. Blarnabee in Strathconon.

Allt coir an rùchain—Probably from rùchan, throat, gullet; corry of the throat, a narrow opening.

Strath Seasgaich—Probably a derivative of 'seisc,' reed, seasgach, loc. seasgaich, reedy place. There is also seasgach, a yeld cow, but this ought to give srath na(n) seasgach.

Allt Ealag—Ealag, properly eileag, is puzzling; it looks like a diminutive of the feminine proper name Eilidh, only in point of fact this diminutive does not seem to be found. It may well be from ail, stone, meaning 'the little stony burn.' There is also Mointeach Eileag, a dreary stretch of moor on the Lairg and Lochinver road.

Sgonnan mòr—The great lumps; sgonn, block,

lump.

Loch coir' na meidhe—There is meidh, a balance, and meidhe, a stem, stock, trunk, the latter of which is more likely to be in point here.

Coir' a' chonachair—Conachar means uproar; also, a sick person who gets neither better or worse. It may be the proper name Conachar; there is really no means of determining; cf. Badachonachair in Kilmuir Easter.

Luberoy—G. an lub-chruaidh, the hard bend; cruaidh is applied to hard, stony ground, or to

firm ground as opposed to bog.

Oykell has been happily identified with Ptolemy's Ripa Alta, High Bank, the exact location of which has long been matter of dispute. It must also be identified with the Norse Ekkjals-bakki, i.e., Oykell Bank, which Skene strangely makes out to be the Grampians. Oykell represents the Gaulish uxellos, high, seen in Uxello-dunum, high fort. The word appears in Celtic in two forms—(1) Welsh uchel, high, which gives the Ochil Hills and Ochil-tree, high town; (2) Gaelic uasal, high, and, without the -llo- suffix, uaise, height, majesty,

whence Beinn Uaise, Wyvis. Oykell follows the Welsh form. It will thus be seen that Ptolemy's Ripa Alta is a part translation of Oykel, which is echoed by the Norse Ekkjalsbakki. The word for bank is gone, but it evidently existed in Ptolemy's time, and it looks as if it survived to the time of the Norse occupation, and was translated by the Norsemen into bakki. It is worth noting that the high ground on the Sutherland side of the Oykell estuary is Altas, G. Allt-ais, an extension of alt, eminence; cf. Welsh allt, wooded cliff, hillside; also O. Ir. alltar, heights.

Inveroykell is the confluence of the rivers Oykell and Casley.

Einig—A tributary of the Oykell; G. Eunag. Pont makes Avon Ayneck flow into the Carron at Amat. Dr Joyce gives ean, water, as the basis of eanach, a marsh. The streams falling into the Eunag are—Allt Rappach, noisy or 'dirty' burn; Abhainn Poiblidh, river of the booth, pubull; Abhainn Coire Muillidh, the Corriemulzie river; Abhainn Dubhach, the sad or gloomy river.

Amat—At the junction of Eunag and Oykell; cf. Amat in Strathcarron above. The Oykell Amat was distinguished as Amat na gullan, *i.e.*, na ncuilean, of the whelps.

Lochan Phòil—Paul's lochlet, is probably a reminiscence of Paul Mactyre, who held these lands, as above stated.

Langwell—Cf. Langwell, Strathcarron.

Beinn Ulamhie—Cf. ulbh (Sutherland), a term of reproach, from Norse úlfr, wolf.

Meoir Langwell—The 'branches' of Langwell; i.e., hill streams that converge there.

Loch Mhic Mharsaill probably contains the name of a son of 'William Mareschal, armiger to Hugh of Ross,' who was granted by the said Hugh, between 1350 and 1372, the lands of 'Dachynbeg in Westray' (Edderton) for good and faithful services. He received also lands in Tarbat and elsewhere; but he could hardly have held lands in the Oykell district, for it was held by Paul Mactyre. This, however, does not necessarily affect the argument.

Brae-G. a bhràigh.

Doune—Downe, 1657; a township on the Oykell; dùn, fort.

Oape—òb, creek; Norse hóp; it is near a bend in the river; cf. Oban.

Innis nan damh—Ox, or stag, meadow; cf. the other well-known Inshindamff.

Ochtow—G. an t-ochdamh, the eighth-part, to wit, of Davach-carbisdale (1623), which included most of this district.

Birchfield—Formerly Ach na h-uamhach, field of the cave, probably from the chambers of the broch, now much broken down, a little to the west of the farm-house.

Kilmachalmag—Sic 1548, Colman's cell; v. Church names. Within a short distance of it, on the edge of the wood, is the foundation of what seems to have been a broch of rather small diameter.

Achnahannet—G. achadh na h-annait, field of the 'mother church,' v. Church names.

An ruigh cruaidh—The hard slope.

Meall Deargaidh—G. Meall dheirgidh, from deargadh, redness; Hill of redness.

Badandaraich—Oak copse.

Achnagart—Field of the corn enclosure; cf. Garty, Goirtean.

Creag 'Chait—Cat's rock.

Lamentation Hill (O.S.M.)—G. creag a' chòinneachan, rock of the mossy place. Cf. the continuation of the "History of the Earldom of Sutherland" with reference to the defeat of Montrose, which took place here in 1650:- 'This miraculous victorie hapned the twentie seaventh of Aprill one thousand six hundreth fiftie years at Craigchoynechan, besides Carbesdell.' As this is a contemporary account, it effectually disposes of the popular notion, officially adopted on the O.S. Map as above, that the place meant Rock of Lamentation (Coineadh). The name was given long before the battle took place.

Poll cas gaibhre, Goat's foot pool, is a deep-rounded hollow situated near the Kyle between Stamag and Riantyre (ruigh an t-saoir, the carpenter's slope). There is another of the same kind near the Church of Dunlichity, Inverness. curious cup-like depressions are explained as the

result of swallow-holes in glaciers.

Culrain—Of old Carbisdale; Carbustell, 1548. The modern name is said to have been imposed from Coleraine in Ireland. Carbisdale is Norse kjarrbólstaðr, copse-stead, with the suffix dalr, dale.

Rhilonie—G. ruigh an lòin, slope of the wet meadow. Balnahinsh—Town of the meadow; near it is the site of Carn nan Conach (O.S.M. Carn nan Conacht).

Achagilliosa—Gillies' field; Sithean an Radhairc, Prospect Hill.

From a retour of 1623 it appears that at that date Strathkyle (Slios a' Chaolais) as far west as Ochtow was included under the term Davochcarbistell. We have 'the lands of Achnagart, belonging to Davoch-carbistell, also the western boyate of Davoch-carbistell, called Ochtow, with the croft and arable land lying near the Meikill Cairne, called Cairne Croft, above the east side of the burn called Auldualeckach under the Barony of Kilmachalmag.' The names of burn and croft have now disappeared. The Meikill Cairne perhaps refers to the Birchfield broch. In 1657 we have 'the lands of Dalvanachtan [i.e., Davach-nachtan] and Downe, extending to six davach lands, whereof four davach lands lye benorthe the water of Oichill and two davach lands on the south side.' Davachnachtan is also gone. Nachtan is, of course, the personal name Nectan, so common among the Picts, still surviving in the surname Macnaughton. In 1619 (Reg. Mag. Sic.) we have the lands of Auchnagullane, Glaischaill, and Tormichaell; the forest of Frawatter, adjacent to them; the lands of Glenmoir, Glenbeg, Drumvaiche, Brynletter, Correvulzie, Knokdaill, Dovaik; the lands called

'the thrie Letteris,' viz., Letterinay, Letternaiche Letterneteane, and Corremoir under the said forest of Frewatter; the scheillings of Mullach, Craigpolskavane, Gyrissmissachie, Tokach, Laikgarny, Alladul moir, Straithfairne, Alladill na nathrach, and Cairnehondrig. Pont marks Achanagullann on Avon Ayneck, near Esbulg, above noted. Tormichaell is somewhere in Strathcarron. The three Letters may, perhaps, be Letters noted above; they appear to stand for Leitir an fheidh, Leitir 'n eich, and Leitir na teine. Mullach is Meaghlaich noted above. Craigpolskavane seems to be the present Craigs. Gyrissmissachie is An giuthais mosach above noted. Alladul moir and Alladul na nathrach are clear. Cairnehondrig is Carn Sonraichte. Brynletter, Tokach, Laikgarny, Drumvaiche I do not know. The fishing of Acheferne and Stogok 1341; Achnafearne and Sloggake 1657. Downlairne 1604 appears on Pont's map as Downilaern, a little west of Layd Clamag (Gledfield).

EDDERTON.

Edderton — Ederthayn 1275; Eddirtane 1532; Eddirthane 1561; G. Eadardan, with accent on eadar. The traditional explanation is eadar-dùn, between forts. In confirmation of this view may be adduced the various brochs referred to below and the hill fort of Strathrory. The name applies especially to the part near the old church, now the U.F. Church, which stands on the left bank of Edderton Burn, and it would seem that the old name for the district as a whole was Westray; cf. below 'Dachynbeg in Westray' and Blaeu's Dunivastra.

An luachar mhòr—' The big rashes' (rushes), a large swampy tract of moor.

Cnoc an t-sabhail—Barn-hill; in the face of it, above Raanich, is clach meadhon latha, mid-day stone. There are two stones, some distance apart, and which of the two is the real mid-day stone is hard to say. The position is such that the sun shines on them about noon.

Raanich—G. an ràthanaich; the root is ràth, a circular enclosure or fort, the rest being extensions (-n-ach), meaning 'place of raths.' South of Raanich is baile nam fuaran, well-town.

Ramore—G. an rath mor, the great rath. These raths were, probably, simply farm-houses fortified

for security in troublous times. Behind Ramore is an linne bhreac, the dappled pool. Near it is

Galanaich, from gallan, a standing-stone. There is a striking perched block not far off; cf. Gallanaich, Argyll; Achagallon in Arran.

An t-uisge dubh-Black water.

Cadha nan damh (O.S.M. Casandamff)—Stags' pass.

Gluich (Meikle and Little)—G. an glaodhaich; Glaodhaich àrd agus Glaodhaich iosal; from glaodh, glue, E. Ir. glaed, with -ach suffix; hence the soft, sticky, miry place, which applies well to the lower Gluich. There is another Gluich in Altas, Sutherland, also wet, and a third in Glenconvinth. Local tradition ascribes the name to the 'glaodhaich' or lamentation of the Edderton women on occasion of a battle with the Danes, and a similar origin is assigned to Raanich (bha iad a' rànail an sin).

Bailecharn—G. beul-atha chàrn, ford-mouth of the cairns, a ford on the Edderton Burn, above Eas an tairbh, the bull's waterfall, which latter is reputed to be the haunt of a tarbh-uisge, water-bull

Inchintaury—The Gaelic hesitates between innis an t-samhraidh and innis an t-sea'raigh, but the latter seems to be the common local form, probably for seann ruigh, old shieling. Innis an t-samhraidh means summer-mead, i.e., a grassy meadow on which cows grazed in summer.

Rhibreac-G. an ruigh breac, the dappled slope.

Bogrow—G. am bogaradh, a derivative of bog, soft, wet—wet place; it is a soft place by the water side. Also leathad a' bhogaraidh, broad slope of the soft place. In 1634 appears on record (Reg. Mag. Sig.) 'magnus limes lapideus vocatus Clachnabogarie,' the great march stone called, etc., to the east of Edderton Burn. The stone is still there, and known by the same name, but it is no longer a march stone, the burn being now the march.

Cambuscurrie — G. camus-curaidh, bay of the curach, coracle; possibly currach, marsh. The Gaelic has certainly been affected by the modern English form. Locally said to have been the landing place of Curry or Carius (v. N. Stat. Acc.), the Danish prince whose prowess caused the 'glaodhaich' and 'rànail' above referred to. Cf. Cambuschurrich on Lochtayside.

Carrieblair—G. blar a' charaidh; the farm-stead is bail' a charaidh; caraidh means 'grave-plot.' Cf. clach 'charaidh, the name of the fine sculptured stone at Shandwick, Nigg (see Nigg). There is a sculptured stone on Carrieblair also, still standing and depicted in Dr Stuart's 'Sculptured Stones of Scotland,' near which ancient graves have been excavated. According to local tradition, this stone marks the grave of Carius referred to above.

Edderton Farm—G. baile na foitheachan (final 'a' open). The formation of 'foitheachan' seems parallel with that of Guisachan, etc., and suggests as the base 'faidh,' a beech, which in Scottish

Gaelic is 'faidhbhile,' beech-tree. The name would thus mean Place of beeches.

Balleigh — Ballinleich 1550, Ballinleich, alias Litchstoune 1666; G. bail' an lighe (also lighich), Leech's or physician's town. Locally said to have been the place where the wounded were treated after the battle of Carrieblair.

Ardmore-G. an t-ard mor, great promontory.

Rudha nan sgarbh—Cormorants' point; here is a large round cairn, 'càrn màthaidh,' where mathaidh is perhaps a proper name, near loch nan tunnag, duck loch.

Requill-G. ruigh Dhùghaill, Dugald's slope.

Pollagharry—G. poll a' ghearraidh, pool of the 'gearraidh.' There is no pool here now, but there was once, according to local evidence, a small loch. Gearraidh is Norse gerði, a fenced field, borrowed, very common in Lewis, and meaning the strip of land between machair and monadh, plain and upland moor.

Garbad-G. an garbh-bad, the rough chump; also,

coille a' gharbh-bhaid, Garbad wood.

Meikle and Little Daan—G. Dathan mhòr and Dathan bhig; 'Dachynbeg in Vestray' was granted circ. 1350 by Hugh of Ross to his armiger, William Marescal; Daane 1429; Little Dovane 1578. These forms may possibly point to its being a diminutive of 'dabhach,' the old Celtic measure of land, and at the Reformation Dathan Meikle was three-fourths of a davach, and Dathan Lytle one-fourth—a davach in

all. The place, however, stands at the confluence of two streams, and as there is an O. Ir. word 'an,' water, the name may really be dà-an, two waters. The joint stream is called the Daan burn, and the traditional explanation of Daan is da-àthan, two fords, which is quite possibly right. Near Daan is Torr a' bhil, edge-hill. Also, 'an dòbhran,' which seems to be a derivative of O.G. dobur, water, meaning 'the wet place.'

Balblair—G. bail' a' bhlair, plain-town; near it is 'an ruigh bhreac,' spotted slope; and east of it, 'leac an duine,' man's flat stone; and 'ard

mhanaidh,' monk's point.

Little and Meikle Dallas—Doles 1560; G. Dalais mhòr and Dalais bhig. It is never used with the article. The old form, as compared with the modern Gaelic, shows the common transition from 'o' to 'a'; cf. Culboky, G. cul-bhàicidh; -ais is the Pictish ending seen in Allt-ais, etc. (v. Introd.), and the first syllable is to be equated with 'dol' in dolmen, used in place-names in the sense of 'plateau.' Dallas is thus a Pictish word, meaning 'place of the plateau,' which describes its situation; cf. Dallas, Elgin; perhaps also Dalkeith.

Dounie-from dun, fort.

Hilton-G. Bail' a' chnuic.

Craigroy-a chreag ruadh, red rock.

Cartomie—G. càthar-tomaidh; càthar, a moss or bog, and tom, hillock; compounded on the same principle as Balaldie, etc. (v. Introd.) Polinturk—G. poll an tuire, boar's pool.

Cnocan na goibhnidh — (O.S.M. Cnoc àl na gamhainn), smithy-hillock, near Polinturk.

Muieblairie — Moyzeblary 1429. G. muighbhlàraidh, spotted plain; locative of magh, compounded with blàr, spotted, with the -idh ending so common in Easter Ross. Blàr is not nearly so frequent in place-names as its synonyms riabhach. breac, ballach.

Alltnamain—G. allt na mèinn, burn of ore, with reference to its irony water. There are strong traces of iron in most of the Edderton burns and wells, and there are even said to have been ironworkings in Edderton burn.

Struie—G. an t-srùidh; rathad na Strùidh, the road from Alness to Bonar, which attains its highest point at Cnoc na Strùidh. Before railways this was the usual route from the south, so John Munro of Creich in his 'Oran Ducha,' on leaving Glasgow to visit his native place, says—

- O théid sinn, théid sinn le suigeart agus aoidh,
- O théid sinn, théid sinn gu deònach,
- O théid sinn, théid sinn thairis air an t-Srùidh
- Gu muinntir ar daimh, is ar n-eòlais.

Strùidh appears to be best regarded as a contracted form of sruth-aidh, an extension of the root of sruth, stream ('t' euphonic). From the base of Cnoc na Strùidh streams flow in all directions; cf. Struy in Strathglass, which is also a place of streams. At Lòn na Strùidh, moist flat of Struie, is fuaran an òir, a well strongly impreg-

nated with iron, and reckoned to possess healing properties, but it has been insulted (chaidh tàmailt a chur air), and is not what it once was; so called from a gold ring having been lost in it in course

of cleaning.

Lechanich—G. an leachanaich (Leachanaich àrd and L. iosal); locally interpreted as leth Choinnich, Kenneth's half, but the presence of the article does not countenance this. The place is a sloping hill-side, and the name is, most likely, Leacanaich (with 'c' aspirated), from leac, a sloping hill-face; v. Macbain's Dict., s.v. lethcheann.

Cnoclady—G. cnoc leathadaidh, hill of the 'leathad' or slope; formed like Bal-aldie. Near it is badan binn ('n) eoin, where 'eoin,' as in other cases where it occurs, seems to be the genitive singular of èun, bird.

Craggan—G. an creagan, the little rock; behind it is allt na corrach, burn of the places of corries; there are three small corries drained by it. Beyond this again, leading towards Fearn, is 'an cadha iosal,' the low pass, over Struie.

Cnoc an liath bhaid-Hill of the grey clump.

Beinn clach an fheadain—Hill of the whistle stone or of the spout (of water).

Carr Dubh—G. an càthar dubh, a hill; càthar, usually a moss or bog, is here used to mean 'a rough, broken surface.'

Cnoc Bad a' bhacaidh—Hill of the moss-clump. Cnoc an Ruigh ruaidh—Hill of the red slope. Chulash—A' chùlais, the recess. Cnoc Thorcaill-Torquil's hill.

Cnoc 'Chlachain—Hill of the clachan, with reference to the Monastery of Fearn, the original site of which was not far off.

Meall na siorramachd—(O.S.M. Cnoc Leathado na siorramachd)? Shire-hill, on the Kincardine boundary.

Beinn nan oighreagan—Hill of the cloud-berries; the usual plural is oighrean, implying a singular

oighre, of which oighreag is diminutive.

Easter, Western, and Mid Fearn—Feàrn' àrd, Feàrn' ìochdarach, literally High Fearn and Lower Fearn, and Feàrna meadhonach. Blaeu's Atlas has Faern Iera, Faern Meanach, Faern Ocra; from Feàrna, alder. The Monastery of Fearn was originally founded 'near Kintarue, in Strathcharron' (Chron. of Earls of Ross), probably, therefore, at Wester Fearn, about 1225, and about twenty years later, in the founder's lifetime, 'for the more tranquillitie, peace and quietnes thereof translated' to the spot it still occupies, where it was called at first Nova Farina, New Fearn, then simply Fearn.

Allt Grugaig-The little surly one, the burn of

Wester Fearn.

According to the New Stat. Acc. (1840), "there is a complete chain of those round towers called Dunes surrounding this parish; none of them, however, in a state of even tolerable preservation. One of these, situated at Easter Fearn, and known by the name of Dune-Alliscaig

(from Dun-fair-loisgeadh, or the beacon watchtower), was about fourteen feet in height within the last thirty years, and had vaults and a spiral staircase within the wall." It was destroyed for dykes, etc., about 1818. The site is still to be seen, and the name is still current in Gaelic as Falaisg, moor-burning, which Dùn Alaisgaig. seems hinted at in the derivation offered above, suits the phonetics exactly, but the word is probably Norse. Blaeu has it Dun Alliscaig. East of it he marks Dunivastra, i.e., Dounie of Westray, now Dounie, where there are also the ruins of a broch still known as the 'carn liath.' There is a third, nameless, at Lechanich, said to have been six or seven feet high, with chambers, within living memory. Carn mathaidh, on Rudha nan sgarbh, may have been another.

There are no Norse names in Edderton, except the obsolete Westray, and possibly Dun Alaisgaig.

TAIN.

Tain—Tene 1227; Thane 1483. The Gaelic form is not available, as Baile Dhubhaich, St. Duthac's town, has in Gaelic displaced Tain. The existence of another Tain, near the head of Dunnet Bay in Caithness, suggests the name to be Norse, but it is difficult to offer a satisfactory etymology. guesses of Rev. W. Taylor and others need not be repeated, nor have I arrived at anything certain. In Reg. Mag. Sig., under date 1612, the annual markets of Tain are given as follows: - Midsomer or St John's, 26 June; S. Barquhani, 4 August; [St Berchan] S. Duthosi, 30 December, 6 March; S. Makharboch, 20 November. The Calendar of Fearn gives only three fairs, on 18 March, 9 August, and 20 December, the last being 'Makcarmochis day.' (St Cormac; cf. Tobar Cormaic in Nigg).

The girth of Tain, marked out by four crosses (Charter of James II., 1457), appears to have been roughly co-extensive with the bounds of the parish. In 1616 (Reg. Mag. Sig.) appears 'the girth croce dividing the common lands of the Burgh of Tayne from Ulladil,' and Rev. W. Taylor notes clais na comraich, hollow of the girth or sanctuary, on the southern boundary of

1 It is at "The Canary."

TAIN. 33

the parish, towards Scotsburn (of old Ulladale). Crois Caitrion, Catherine's Cross, to the north of Loch Eye, may have been another girth cross. The revenues of the Collegiate Church of Tain, which dates from 1487, were derived from the lands of Tain, Innerathy, Newmore, Dunskaith, Morynchy, Tallirky, and Cambuscurry. Of these places, the last five were chaplainries, and the last three were within the girth of Tain.

Meikle Ferry—G. am port mor, of old Portincoulter. The Little Ferry is at the mouth of Loch Fleet, between the parishes of Dornoch and Golspie.

Ardjachie—G. aird-achaidh, promontory of the cultivated field.

Tarlogie—Tallirky 1487; Tarlogy 1529; Tallarky 1559; Talreky 1580; G. Tarlogaidh. Talorg, diminutive Talorgan, was a Pictish proper name, from tal, brow, and the root arg, white, seen in argentum, airgiod, Argos. The Gaulish proper name Argiotalus shews the same elements. The name of a Pictish saint Talorgan survives in Kiltarlity, G. Cill-Taraghlain. As a place-name, white brow is, of course, quite appropriate.

Pitnellies—Petnely 1512; G. Bail' an ianlaith, Birds' town. The plural form has arisen from the division of Pitnely into two—north and south. The English form is an instructive corruption.

Balcherry—G. Bail' a' cheathraimh, town of the quarter (davach), cf. Balcherry, near Invergordon, also Ochto.

- Pithogarty—Petogarthe 1548; Pettogarty 1560; Betagartie 1574; G. Bail' shogartaidh, Priest's town. The true Gaelic form would be Bail' an t-sagairt or Baile nan sagart; cf. Pitentagart and Balhaggarty in Aberdeenshire.
- The Fendom—G. na fàna (fánoo), from fàn, a gentle slope, or, usually in Scottish topography, a flat, low-lying place, the Scots 'Laigh.' Fàn is seen as an adjective in Rob Donn, 'an rùm a's fhàine fo 'n ùir,' the lowest room beneath the earth, i.e., the grave. The English form is a curious corruption.
- Balkeith or Balkil—Ballecuth 1548; G. Baile na coille, town of the wood; keith looks like Welsh gwydd, wood, which would make the modern Gaelic Baile na coille a direct translation of an original Pictish Pit-keith. Similarly Dal-keith, which is on a flat-backed ridge, may mean 'plateau of the wood.'
- Plaids—Plaiddes 1560; G. a Phlaid, from Norse flatr, the flat or low land. The plural form is English; cf. Pladday, Flat Isle. Fladay, off Barra, retains the Norse form. Near Plaids is said to have been a court-hill of Paul Mactyre.
- Morangie—Morinchy 1487, Morinch 1507, Morinschie 1618; G. Mòr(a)istidh. The 't' of the modern Gaelic form is, doubtless, developed after 's' (cf. an dràsd for an tràth sa; cùlaist for culais), and from the old forms it may be inferred to be of fairly recent origin. This leaves us with Mòr(a)isidh, where 'is' is the reduced form of

TAIN. 35

'innis,' haugh, and the rest is termination, the

whole meaning Big-haugh.

Kirksheaf—Kerskeith 1560, Kirkskeith 1607; Croskyth, Pont; now in G. a chroit mhòr, the big croft. The old forms suggest cathair, seat or fort, and either sgàth, dread (cf. Dunskaith in Nigg), or sgèith, hawthorn. The place is close to the ancient Chapel of St Duthus.

Cnoc nan aingeal, or Angels' Hill—The small hill, now cut through by the railway, north-east of the old chapel. The road to Inver crosses the cutting by a bridge. Cf. Cnoc nan aingeal at Kirkton of Lochalsh. The name may equally well mean knoll of fires, from G. aingeal, light, fire.

Knockbreck-G. an enoc breac, the spotted hill.

Cnocanmealbhain—Knoll of the white lump.

Aldie—G. Alltaidh, burn place, from allt, with extension.

Garrick Burn—Muirs and Moss of Garrack, 1690; also Ben Garrick, Beindyarrok 1632, and drochaid Gharaig, Garrick Bridge.

Knocknacean—G. cnoc nan ceann, hill of heads, with probable reference to a battle.

Glastullich—Green hillock; locative of tulach.

Blarleath—G. am blàr liath, the gray plain.

Ardival-Height of the home-stead.

Loch Lapagial—A tiny lochlet in the heights, the Gaelic form of which I have failed to verify.

Loch Uanaidh—(O.S.M. Lochan Uaine); Loch Owany, Pont; perhaps from uan, lamb, but there is also O. Ir. uan, foam. An t-allt clachach—The stony burn.

Beinn na gearran—of O.S.M. should be Binn Garaig, the hill of Tain.

Lairg—'The Lairgs of Tain'; G. lairig, a sloping hill, moor.

Kingscauseway—G. cabhsair an righ; but, according to Rev. W. Taylor, rathad an righ; probably the road by which James IV. so often rode to St Duthac's shrine.

Balnagall—Balnagaw 1560, town of the strangers; scarcely likely to be a reminiscence of the Norseman.

Bogbain—G. am bac ban, white moss.

Hunting Hill—G. druim na sealg.

Morrich more—G. a mhoraich mhòr, a large, low-lying sandy flat by the sea shore. Moraich, better mor(mh)oich or mor'oich, is from Ir. murmagh, sea plain; cf. a mhor'oich, the Gaelic of Lovat; Morvich, Kintail, &c. It is usually applied to a plain by the sea shore, yet we have a moor so called in Badenoch. A sand bank off the coast, accessible only at low tides, is called 'an aideal,' from Norse vaoill, ford.

Loch Preas an uisge, Loch na Muic, Loch nan Tunnag, Loch of the Water-bush, Sow Loch, and Duck Loch are small lochs in the Morrich More.

An innis mhòr, big isle, and an innis bheag, small isle, off the coast.

Whiteness-Apparently Norse, white point.

The Gizzen Briggs1-A dangerous sandy bar guarding the entrance to the Dornoch Firth. drochaid an obh (ow). Taylor, however, gives drochaid an aobh, and says he had also heard drochaid an naomh, with a nasal sound. local explanation connects with baobh, or baogh, hag, in Easter Ross called 'a vow,' and specialised into the meaning of water-sprite, or possibly mermaid; in any case, a malicious spirit. Gizzen Briggs is connected by Taylor with Norse Geyser, a boiling spring, which suits neither the sense nor the phonetics. Brig, for bridge, is so utterly foreign to the English of Ross that it is most reasonable to regard it as a Norse survival, as also the 'meikle,' so common in Easter Ross farm names. The name is, doubtless, the Norse 'gisnar bryggja,' leaky bridge. In Easter Ross the term 'gizzened,' leaky, is still commonly applied to tubs or barrels that have shrunk in the

Inveraithie—Now practically obsolete; in a Retour of 1652 appears as 'within the liberty of Tain, and having salmon fishings and stells.' 'The tradition is that the town of Tain was once built much nearer than it is at present to the mouth of the river, on land that has been in great part swept away by the sea, but that was called in old charters and is sometimes remembered still as

^{1 &}quot;Most of the Norwegian flords are partially obstructed at their entrance by the remains of old moraines, which in the north are called harbroen, sea bridges" (Reclus, Univ. Geog.).

Inver-Eathie, or in Gaelic Inbhir-àthai' (Taylor). The Gaelic form here given, though it cannot now be verified, is doubtless right, for Eathie Burn in the Black Isle is Allt àthaidh. Evidently àthaidh was also the old name of the Tain river. The word is probably based on àth, a ford.

Inver—G. an in'ir (inbhir), the confluence, or mouth of a stream. Rev. W. Taylor says that it appears in old documents as Inverlochslin, which would imply that Lochslin, now drained. sent its waters in this direction.

Na h-oitrichean—The mussel scalps, from G. oitir, sea bank.

Culpleasant—A hybrid of comparatively recent origin; cuil, nook. Near it is Fuaran Dhà'idh, St David's well, the principal source of the Tain water supply.

The Canary—So called, it is said, from a drinking place which once existed here.

Queebec—Bridge and Brae, on the Scotsburn road about two miles from Tain; the name arose from the fact that a gentleman who had made money in Quebec settled near. The Gaelic name is Muileann Luaidh, Fulling Mill, and the burn is Allt Luaidh.

Commonty—Once the common lands of the burgh of Tain.

The following names appear to be obsolete:— The two Thesklaris (on west side of Tain), Enycht, Croftmatak, Poltak, Neclacanalych, Balnatouch, Petgerello, Skardy with its mill, Auley (? Aldie), the Buttis, Gorlinges, Clerk Island, and Priest Island, the last three 'belonging to the Burgh from time immemorial (confirmation of 1612 by King James VI.)

FEARN.

Fearn was until 1628 included in the parish of Tarbat. The name was transferred with the monastery from Fearn, Edderton. The monastery, on its new site, was styled Nova Farina, New Fearn, but in Gaelic the parish is Sgìr na Manachainn, Parish of the Monastery, also simply A' Mhanachainn. As distinguished from Beauly (Manachainn 'Ic Shimidh), it is called Manachainn Rois, the Monastery of Ross.

Cadboll—Cathabul 1529; Norse kattar-ból, catstead; from this and similar names in Tarbat it appears that the rocks facing the Moray Firth were of old a haunt of wild cats. Cf. Cattadale, Islay. Below Cadboll are Tobar a' bhaile duibh, Well of the black town, and Tobar Suardalain, Well of Suardalan; also Creag na baintighearna, the Lady's rock.

Cadboll Mount—The curious story of Cadboll Mount is told by Bishop Forbes. The Laird of Cadboll was on bad terms with his cousin, Macleod of Geanies, and built the 'mount' to look down on his lands. Geanies replied by planting a belt of trees which in time shut out the view. The mound, which still exists, was made quadrangular, built in steps like a pyramid, and about 60 feet high.

Hilton-Balnaknok 1610; G. bail' a' chnuic.

Balintore—G. bail' an todhair, bleaching-town; cf. Balintore in Abriachan and in Kirkhill. The name goes back to the time when flax was cultivated in the north. The old name of Balintore is given locally as Port an Ab, Abbot's Port, and Blaeu shows Abbotshaven here.

Tullich - Tulloch 1606; G. an tulaich (locative), at the hillock.

Clasnamuiack—Glasnamoyache 1647; G. Clais na maigheach, Hares' hollow.

Balmuchy—Balmochi 1529; Balmoch 1561; G. Baile mhuchaidh. The meaning is uncertain; muc, pig, is out of the question; perhaps Ir. much, mist, or mucha, owl. Pendicles of Balmuchy were Bellewallie (Broomtown), Ballinreich (Bail' an fhraoich, Heather-stead, between Fearn U.F. Church and Manse, north of the road), and Glasnamoyache above.

Pitkerrie—Pitkeri 1529; G. Baile-chéiridh; not the same as Balcherry, Tain, which has short e. The local derivation is céir, wax: the place was covered with whins, from which the bees made only wax. This is quite possible, though it looks somewhat fanciful. But at least equally possible is a derivation from ciar, dark, whence céiread, duskiness, hoariness. Behind it is Waterton, G. Baile nam fuaran, Well-town.

Rhynie—Rathne 1529; G. ràthan (mhòr and bheag, meikle and little); a derivative from ràth, circular enclosure or fort. Rhynie in Aberdeenshire is of different origin—Ryny 1224, Rynyn 1226; from roinnean, diminutive of roinn, headland, as Mr James Macdonald thinks (Place-names of West Aberdeenshire).

Poulfock—G. poll a' phoca, pool of the bag.

Locheye—G. loch na h-uidhe; uidh, from Norse eith, isthmus, is common in place-names, where it may mean (i.) isthmus, cf. the Eye peninsula at Stornoway, or (ii.) according to some, slow running water between two lochs. Here, from the fact that we have 'an uidh' (see below) near the outlet of the loch, uidh seems to be used with the second meaning.

Mounteagle—G. cnoc na h-iolaire, also, an uidh, as above, but the 'uidh' is strictly the western part of Mounteagle, near the outlet of Loch Eye.

Lochslin—G. Loch-slinn, from slinn, a weaver's sleye. Lochslin, as a loch, has disappeared, and survives only in the names Lochslin Farm and the ancient ruin of Lochslin Castle. It must have been a small loch, at the eastern end of Loch Eye, v. Inver.

Knocknahar-G. cnoc na h-aire, watch-hill.

Loandhu—G. an lon dubh, black 'loan' or wet meadow.

Balnagore, probably baile nan gobhar, Goats' town, which is confirmed by a well, Tobar nan gobhar, Goats' well, noted by Rev. Mr Taylor, and appearing on record as Tobarnayngor. Formerly a number of small crofts.

The Talich—Dallachie, in the barony of Geanies, 1676; G. loch an dailich, ? loch of the meeting.

Allan—Allan Meikle 1479; G. Alan mhòr (broad '1'). In the parish of Knockbain there are three Allans, Allan-grange, Allan nan clach, and Allan fhraoich; there is also Alan-ais, the Gaelic of Alness, all pronounced alike in Gaelic, v. Alness.

Ballinroich—Munro's town. William Munro, son of Andrew Munro of Milntown, obtained the lands of Meikle Allan about 1570.

Balblair-G. bail' a' bhlair, town of the plain.

Balindrum-G. bail an druim, town of the ridge.

Muldearg—G. a' mhuil dearg (locative), the red rounded eminence.

Midoxgate—G. an (t-)uchd meadhonach, the mid hillock or terrace. In view of the Gaelic it would be unsafe to regard this interesting name as a genuine survival of the bovate or oxgate, the old land measure. The place is on the 100 foot ridge between Hill of Fearn and Loch Eye, and 'uchd meadhonach' is therefore quite applicable. In the absence of old forms, it seems more reasonable to suppose Midoxgate to be an ingenious mistranslation of the Gaelic by some one of antiquarian tastes, than to regard 'uchd' as a Gaelic attempt at 'ox.'

At Hilton of Cadboll stood a chapel, dedicated to the Virgin 'Our Ladyis Chapell' 1610, in connection with which appears in 1610 (Reg. Mag. Sig.) Litill Kilmure, Toir of Kilmuir, a well called Oure-Lady-well, situated near the angle of the kailyard dyke occupied by And. Denune of Balnaknok; also the heavin called Our-Lady-heavin

44 PLACE-NAMES OF ROSS AND CROMARTY.

of Kilmure. Some of these names survive: Creag na baintighearna, Lady's Rock, is under Cadboll; Tobar na baintighearna, Lady's Well, is (or was) near a small graveyard east of Hilton used for unbaptized children; Port na baintighearna, Lady's haven. The name Kilmuir, curiously enough seems to have gone, but there is Bàrd Mhoire, Mary's meadow or enclosure. I have met with no other clear instance of bantighearna in the above sense of 'Our Lady.'

TARBAT.

- Tarbat—Arterbert 1227; Terbert 1529; Tarbat 1561-66; G. Tairbeart, a crossing, portage, isthmus. The land of Estirterbate stands first in the list of lands given in the Exchequer Rolls as belonging to John, last Earl of Ross, which passed to the Crown on his resignation in 1479.
- Tarbat Ness—G. rudha Thairbeirt, cf. Arterbert above, where Ar(t) is for airde, promontory. Cairns near the lighthouse are named Bodach an rudha, the old man of the point; an Cailleach, the old wife; a' Bhean-mhuinntir, the servant lass. A rock in the sea is called Steollaidh, Norse stagl-ey, rock-island.
- Port a' chait—Cat's port; cf. Cadboll. There is also Gót nan cat, hole or cavern of the cats, from Norse gat, hole; English gate. Near it is Gót nan calman, hole of the pigeons.
- Port Buckie—G. Port nam faochag.
- Wilkhaven—A translation of Port nam faochag. Near it is na h-àthan salach, the nasty fords, a small burn, which appears on record as Allansallach, with a chapel dedicated to St Bride.
- Blar a' chath--The battlefield.
- Brucefield—G. cnoc an tighearna, the laird's hill, probably from Robert Bruce Macleod, a former proprietor. North Brucefield is in Gaelic Loch

Sirr'. Near it was Loch nan cuigeal; cuigeal, a distaff, is also the name of a water plant.

Port Uilleam—William's port.

Hilton—G. Bail' a' chnuic; near it is Cnoc beallaidh, broom-hill.

Bindal—G. Bindeil; Norse bind-dalr, sheaf-dale, The name occurs in Norway. Near it is *Stiana Bleadar* or *stoney-blather*, Norse stein-blettr, stone-spot.

Portmahomack—Portmaholmag N.S.A.; G. Port ma Cholmag, Colman's port. *Tobar ma Chalmag*, Colman's well, is near the Library. Behind it is *Pitfaed*, G. Baile Phàididh, of doubtful meaning.

Gaza—So called (i.) because it is desert, being mostly sand-hills (cf. Acts viii. 26), or (ii.) because a minister of Tarbat once referred to its people as "muinntir Ghaza," men of Gaza, i.e., Philistines, because of their irregular attendance at church. Such are the local explanations.

Balnabruach—Town of the banks.

Rockfield—G. a' Chreag, or Creag Tarail beag.

Castle Corbet—G. an Caisteal dearg, Red-castle. In 1534 James Dunbar of Tarbat sold one-third of the lands of Arboll to John Corbet of Estir Ard, and the Corbets appear on record thereafter as proprietors in Tarbet.

Balachladich—Shore town; further inland is Seafield.

Drumancroy—G. an druim(a) cruaidh (locative), the hard ridge.

Petley—So called in the first decade of last century by Sheriff Macleod of Geanies, who married Miss Jane Petley. The old name was Mulbuie, yellow

height; Mulboyeid 1535.

Tarrel-John of Tarale 1373, Tarall 1561; G. Tarail. Probably 'tar,' across, over, and 'ail,' rock—Over-cliff. There are high cliffs at Tarrel and at Rocktown (Little Tarrel), as there are at Geanies. Gaelic has 'Tarail mhòr, is Tarail bheag, is Tarail fo na chreag.'

Meikle Tarrel included in 1529 Royeindavoir, Renmasrycshe, Creitnaclovithegeill, Creitmantae, Kilpottis, Rownakarne, Rownaknoksenidis, and near it were Callechumetulle, Kandig, Kilstane.

Geanies-Gathenn 1529; Eistir Gany, Wastir Gany, Midilgany 1561-1566; G. Gàan. modern form is thus an English plural. Gaan is most probably a Gaelic plural of Norse 'gia,' a chasm, from the precipitous rocks on the coast From the same root we have also 'gaw,' a furrow or small trench; cf. 'yawn,' Ger. 'gahnen,' Scottish 'gant.'

Balaldie-'Baile,' town; 'alt,' burn, with -ie ending-Burn-town.

Balnuig—G. bail' an aoig, town of death; Baile na h-àtha, Kiln-town, is part of it.

Toulvaddie—G. toll a' mhadaidh, dog-hole.

Loch Clais na crè—Loch of the clay hollow.

Arboll—Arkboll 1463 and 1535; Norse ork-ból, ark-stead, but possibly from orkn, seal, which in Skye gives Or-bost. Near Arboll were Knokangirrach, on the coast, 1633; also Lochanteny and Loanteanaquhatt, *i.e.*, Lon tigh nan cat, Cats'-house mead.

- Gallow Hill—G. cnoc na croiche, about a mile from Balloan Castle.
- **Skinnertown**—G. baile nan Scinnearach. Skinner is a surname very common in the coast villages of Easter Ross.
- Innis Bheag—Small Isle—off the north coast.
- A' Chreag Mhaol—Bare or blunt rock, below Tarrel.
- Teampall Earach—Easter Temple, a cave on the south coast, east of Bindal, opposite a moor now cultivated between Bindal and Wilkhaven, called Blàr-Earach; there is also Cruit Earach, easter croft; cf. cùil earach, easter recess, in Islay. There is a tradition that the cave, which is but small, was once used for purposes of worship. Rev. Mr Taylor quotes a description, which applies not to it but to a much more imposing cave near it.
- Balloan Castle—Two causeways lead to it, Cabhsair an righ, King's causeway, and an cabhsar mòr, the big causeway. Near it is Cnoc Dubh, Black Hill, where stone coffins have been found, also Cnoc druim(a) langaidh.
- Port a' Chaisteil—Castle-haven, whence the title in the Cromarty family of Viscount Castlehaven. In a rock to the west of it is Gót a choire, hole of the cauldron.

- Toll Raoiridh is a cave on the north-east side of Tarbat Ness. Its mouth is now blocked, but some cattle which entered it long ago came out in Caithness! Cf. Creag Raoiridh in Kincardine and Leac Raoiridh below Achtercairn, Gairloch.
- Kilpots, which appears as Kilpotis, is a sea-mark; there is also oir na poit, edge of the pot.
- Cillean Helpak is a fishing bank in the Moray Firth, called in Cromarty Geelyum Melpak. There is another 'Geelyum' nearer Cromarty. Helpak is said to have been a witch.

The following names, probably belonging to Fearn or Tarbat appear to be obsolete:—Hardnanen and Ardnadoler, Port na cloiche, Port nagrigack, Portnawest¹ alias St John's port—all described as small ports, and the last three near Arboll; Innerladour, Rochani, Knokydaff, Arthreis, Coillen, Kandig, Rownaknoksenidis, Elvie more, Ballinsirach, and, near Arboll, a port called Camray.

¹ This is probably Port a' bhaist, still known.

NIGG.

Nig—Nig 1227; G. 'n eig, the notch (locative of eag). The notch in question may be that cut by the bay of Nigg; but it is noteworthy that the parish church, which has always apparently occupied the same site, stands on the edge of a V-shaped gully, and on the analogy of other parish names it is perhaps safer to regard this gully as the notch which gave its name first to the church and then to the parish; cf. Eigg, and Nigg near Aberdeen.

Broomtown—Ballewallie; G. bail' a' bhealaidh. Between it and Balintore is Dorus na(m) bà,

door, or pass, of the kine.

Shandwick—G. seannduaig, from Norse sand-vík, sand-bay. In Islay the same combination gives Sanaig. A plan of the land about Shandwick, dated 1786, shews the following:—Tobar na slainte, well of health; Stronmore, the big point; Walter's Seat; Craggan, the little rock; Cull lish, back or nook of the enclosure; Crot kerk, Hens' Croft; Crot Ganich, Sandy Croft; Crot Oich; Fisher Crofts; Ballnamorich, Fisher-town; Cromlet, the bent slope; Leatcaum, the bent hill-side; Clasinore,? Claisean mòra, the big furrows; Rihindow, black slopes; Cocli kinich (i.e., Cachaileith Coinnich), Kenneth's gate.

NIGG. 51

Rarichie (Easter and Wester)—Rarechys 1333, Raricheis 1368; G. Rath-riachaidh shios agus R. shuas. Fort of scratching (as by brambles), satisfies the phonetics. The foundations of a circular fort still exist on a hillock, with well-marked fosse at foot, near the farmhouse of Easter Rarichie. The former existence of wood is proved by its name, Cnoc coille na tobarach, Well-wood Hill. Cf. Dunriachie, a hill fort in the parish of Dores, Inverness. The latter part of the compound may, however, be riabhach, dappled, with -idh extension. The local derivation is as follows:-The Picts lived at Cadha 'n ruigh, and in spring-time they would say, 'tiugamaid 'bhan 'dheanamh rotha riachagan,' 'let us go down to make rows of scratches' (to sow seed in).

Easter Rarichie includes Cnoc Coinnich, Kenneth's Hill; an Torran shuas and an Torran shios, the wester and the easter hillock.

Lower Rarichie—G. Bail' a' phuill, Pool-town.

Drumdil—G. Druim(a) daol, Beetle-ridge, west of Wester Rarichie. Below it is *Croit Bhreunan*, the little rotten croft.

Pitcalnie—Pitcahan 1662; G. Baile-chailnidh; 'l' silent in English; an obscure name.

Pitculzean—Revived as the name of Westfield, which was of old Meikle Pitcalzean; Pitcalzeane 1581, Pitcalzean 1598; G. Bail' a' choillean, town of the little wood, as is proved by Tobar na coille, well of the wood, on the place.

Culnaha—Culnahaw 1611; G. Cul-na-h-àtha, Kiln-nook or Kiln-back, for it is practically impossible

in such cases to distinguish cuil, recess, from cul, back. With it goes Cadh' a' bhreacaich, path of the spotted place.

Culinald—Culnald cum ustrina lie kill die Nig, 1634 (Culnald with the kiln, called the kiln of Nigg); Burn-nook, now part of Nigg Farm. The streamlet in question flows through the gully at Nigg Church.

Strath of Pitcalnie—Culderare 1611; G. Srath chuilt-eararaidh; eararadh is the process of parching corn; cuilt occurs passim in Perthshire and elsewhere, e.g., a chuilt rainich, the ferny 'cuilt'; doubtless the Aberdeenshire Cult-s. The meaning of this obsolete word seems to be something like 'nook'; it may be cuil, O. Ir. cuil, with excrescent 't.' Cuilt-eararaidh would thus mean the nook of parching. In this Strath is Cnoc Ghaisgeach. From a loch in the hill above it flows Allt an damhain (O.S.M. Aultandown), burn of the little ox.

Balnabruach—Kindeis Wester, within the barony of Ballinbreich, 1650 Ret.; Bank-town. Near it is Cnoc na h-iolaire, Eagle-hill.

Balnapaling—A hybrid, Paling-town; there were a number of small plots of land separated by 'palings.'

Castlecraig—G. Caisteal Chrag (sic); now the name of a farm, on which may yet be traced the lines of the castle built by William the Lion in 1179. Its name was Dùn Sgàth, fort of dread, now English Dunskaith. The farm of Castlecraig includes several holdings formerly distinct: an

53

Annaid, the Annat (Annot 1611; Rhidorach, the dark slope; Culbinn, back (or nook) of the hill, and Dunsgath, Dunskaith.

NIGG.

Bayfield—Formerly Meikle Kindeace; G. Cinndéis mhòr, or Cinndéis Rob'son shuas, Wester Kindeace of Robertson, from William Robertson, a burgess of Inverness, who bought it and the following in 1629. The name was changed to Bayfield by John Mackenzie, commander of the 'Prince Kaunitz,' who bought the estate about 1788 (v. Nevile Reid's 'Earls of Ross.").

Ankerville-G. Cinn-déis bhig, Little Kindeace; also Easter Kindeace; bought in 1721 by Alexander Ross (locally known as Polander Ross), late merchant at Cracow, who changed the name (v. 'Earls of Ross' and N.S.A.)-v. Kindeace in

Kilmuir Easter.

Carse of Bayfield—G. Mor'oich Cinndéis, Carse of Kindeace, or simply, a Mhor'oich.

Culliss—Culisse 1296; Culuys 1351; Culliss alias Cullenderie, 1642; G. Cul an lios, back of the 'lios;' lios, now garden, formerly meant an enclosure or fort with an earthen wall; cf. Lis-Rare in northern place-names. more. Culliss was Muileann Ach-ràilean, Achrailean Mill, cf. Badrallich in Lochbroom.

Blackhill—G. an enoc dubh.

Hill of Nigg-G. Binn Nig; of old 'the Bishop's Forest.

Big Audle—A channel in the bay, from Norse vabill, a ford. There is also an oitir, the seabank.

The Three Kings—G. Creag Harail, Harold's Rock.
This skerry off the Nigg coast is called in the
N.S.A. The King's Sons. The story goes that
three sons of a Danish prince, sailing to avenge
their sister's wrongs, were wrecked here. Their
graves were marked by the sculptured stones of
Hilton, Shandwick, and Nigg. Another legend
of their burial is given below.

Of all Ross-shire parishes, Nigg is, in proportion to its size, the richest in wells. Most have names, but some that appear in the following list no longer rise to the surface at their proper place:—

Tobar Cormaig—Cormac's well, at Shandwick farm-

Tobar Cnoc Coinnich—Well of Kenneth's hill, i.e., the hill above Easter Rarichie.

Glagaig—Now closed, to the south of the road at Torran shuas, 'the little noisy one;' cf. glagan, the clapper of a mill; glagar, a prating fellow.

Sul bà—Cows' eye, *i.e.*, well-eye at which cattle came to drink; in front of the old curate's house at Easter Rarichie.

Tobar na h-iù—At the wester side of Cnoc coille na tobarach, Well-wood hill, which is the Gaelic name of the so-called Fairyhill or Danish fort, really a Celtic hill fort, at Easter Rarichie. Hard by this well once stood a tree whose branches bent over the water, and while the tree stood, the well cured 'white swelling.' The tree was cut, and the well struck. The following

NIGG, 55

rhyme in connection with this tale shows the sort of feeling with which such wells were regarded:—

Tobar na h-iù, Tobar na h-iù,
's ann duit bu chumha bhi uasal;
tha leabaidh deis ann an iuthairnn
do'n fhear a ghearr a' chraobh mu d' chluasan.

Well of the yew, Well of the yew!² to thee it is that honour is due; a bed in hell is prepared for him who cut the tree about thine ears.

Tobar nam puill linn—Well of the lint pools, above Wester Rarichie.

Tobar nan geala (or deala) mòra—Well of the big leeches, between Wester Rarichie and Culliss. This well was insulted and is not what it was.

Tobar Sèin Sutharlain—Jane Sutherland's well, at Drumdil.

Tobar a' bhaistidh—Baptismal well, at Ankerville, just above the old U.P. Church. Otherwise, tobair Eapaig Ghearr, Eppy Gair's well.

Tobar Eadhain Bhaist—John Baptist's well, beside Chapelhill Church.

Tobar a' Chòirneil—The Colonel's well (Colonel Ross), at Nigg Farm.

Tobar na coille—At Pitcalzean; G. Bail' a choillean.

Tobar Alaidh Bhodhsa—Sandy Vass's well, supplies Westfield house.

1 The two last lines would be rendered less rugged by reading tha leabaidh deis an iuthairnn do'n fhear a ghear a' chraobh mu d' chluasan.

² This translation supposes "iù" to represent Ir. eó, a yew tree.

Tobar Dun-Sgath-Dunskaith well.

Tobar na h-éiteachan—On the top of Nigg hill, famous water, used by the Nigg smugglers.

Tobar cadha 'n ruigh—Ca'an ruigh well.

Tobar na slàinte—Well of health, near Shandwick Village, and noted for its healing powers.

Tobar na' muc-Pigs' well, by the shore, west of Shandwick.

Leisgeig—The little lazy one, near Shandwick; its water comes in very small quantity.

Tobar a' chlaidheimh duibh an Eirinn, 's i air aghaidh na greine an port an Druidh (al. a dh-éirich an Port an Druidh)—Well of the black sword in Erin, facing the sun in the Druid's port (or, that rose in the Druid's port). It does not rise, but gushes out of the rock, and is excellent water. Port an Druidh is west of Shandwick.

Besides the old churchyard at the Church of Nigg, there are, or were, four other places of burial in the parish.

At Nigg Rocks, below Cadha Neachdain, there is a graveyard, now covered with shingle. Here the Danish princes were buried. Their gravestones came from Denmark, and had iron rings fastened in them to facilitate their landing. So local tradition. This most unlikely spot for a graveyard was not selected without some good reason, the most probable being that hermits once lived in the caves, whence the place was reckoned holy ground.

At Clach' charaidh, the sculptured stone near Shandwick, all unbaptized infants of the parish NIGG. 57

were buried up till fairly recent times. It is now cultivated.

At Easter Rarichie—Here the curate of Nigg lived, and the field behind his house is called 'raon a chlaidh,' the graveyard field. The plough goes over it now, and formerly used to strike the gravestones, but these are now removed.

Near Shandwick Farm-house, to the south-west, between the sea and the rock was a graveyard, the name of which I failed to find. Some of the stones are still visible.

The following are the paths (cadha) leading to the shore beneath the rocks:—Cadha nan caorach, sheeps' path; Cadha sgriodaidh, shingly path; Cadha nan suibhean, path of rasp-berries; Cadh a' bhodaich, the old man's path; Cadha a' bhreacaich, pass of the speckled place; Cadha Neachdain, Nectan's path; Cadha 'n ruigh, path of the slope; Cadha cul lósaidh; Cadha togail toinn, a path with one difficult part where a push from behind is requisite; Cadha port an druidh, west of Shandwick, path of the Druid's port; Spardan nan gobhar, goats' roost.

LOGIE EASTER.

Logie—Logy 1270; G. Lagaidh; 'lag,' a hollow, with aidh ending. The O.S.A. correctly says that the name is derived from the little hollow in which the old church at Marybank stands. That church is probably pre-Reformation, but there must have been a still older church or churches on the same site. The old grave-yard around it was used within living memory, and has some fine stones, but is unenclosed and disgrace-fully neglected. On the Kilmuir side of the river

is Cadha an t-sagairt, the priest's path.

Calrossie (accented on first syllable)—Glossery 1476, Calrosse 1479, Calrossie 1586. The 1476 record (Reg. Mag. Sig.) runs:—'The lands of Mekle Meithaute, Drumgill, Glossery, Mekle Alane,' &c. The 1479 record (Ex. Rolls) is—'Alane Mekle, Calrosse, Drummethat,' &c., so that there need be no doubt that Glossery and Calrossie are one and the same. Glossery has the advantage of being intelligible—'glasaraidh,' green place, or, possibly, green shieling; but, if we assume this to be the true original form, the change to Calrossie involves a double metathesis, explicable perhaps in itself (cf. Kiltarlity from Cilltalorgain), but startling as involving a change from a well-known and significant combination to an obscure one. Of course,

Glossery may be an error of the scribe. Calrossie, as it stands, is extremely difficult, especially in view of its accent on the first syllable, which debars any explanation such as 'Coille Rois,' Wood of Ross, or 'Coille Rhois,' Wood of the Moor.

Arabella—Formerly 'the Bog.' It was reclaimed in the earlier half of the nineteenth century by Hugh Rose of Calrossie, &c., who named it after his wife, Arabella Phips. Hence also *Phipsfield*, near it.

Glastullich—Glastollich 1479; 'glas,' green, 'tulaich,' hillock. It is west of Calrossie, and the 'glas' may be an argument in favour of Glossery.

Pitmaduthy—Pitmadwy 1370, Pettecowy 1578; G. Pit 'ic Dhuibh, also Baile 'ic Dhuibh, Macduff's stead. Here, and also in the case of the Black Isle Belmaduthy, the modern Gaelic form is decisive against the common, and, at first sight, plausible, connection with St Duthac; cf. Pett mal-duib (Book of Deer). Near it is Baile na tòin, Auchownatone 1623, "the part of Pitmaduthy commonly called Auchnaton," 1691. Next Auchnaton was Drumgill, now obsolete.

Lochan nan tunnag-Duck-loch.

Brenachie—G. Breanagaich (long 'n'); cf. Brinknach 1610. The 1610 reference (Reg. Mag. Sig.) runs:—"The house and lands of Logie, with the fields called Riharrald, Auldmuiramoir, Achimmoir, and the Bus of Preischachleif, and the mosses of Brinknach and Derrileane with the

shielings and grassums bounded by the cairn of stones called cairnne na marrow alias Deidmanniscairne, and the burn (torrente) called Aldainalbanache alias Scottismenisburne, in the barony of Nig." Riharrald is 'ruighe-Harrald,' Harold's slope, evidently from Norse times. It is a strip of land near the river, towards the western extremity of Marybank Farm, under the Heather Park, still known as Ri-horral. There is also Ri-horral Well, and, in the river, Ri-horral Pool. The two following places may also have been part of Marybank. The 'Bus' in its G. form means 'the bush of the gate'-'preas 'chachaileith,' a word intelligible to few Easter Ross people now. Derrileane is modern Torelean, G. Torr leathan, broad eminence. The cairn must be that in the wood north of Torelean. The burn, 'Scotsburn,' is to the west of Marybank Farm, and is now practically dried up. There are local traditions of a battle fought here by the 'Scots,' supported by cairns in Scotsburn Wood and by the names Lochan a' Chlaidheimh, Sword Loch, and Bearns a' Chlaidheimh, Sword Cleft (bearnas).

Marybank—G. Lagaidh (no article), from the 'lag,' or hollow, which gives its name to the parish. The modern name is from Lady Mary Ross of Balnagown.

Ballachraggan—Rock-town; otherwise Lon namban, the women's mead. In the wood near it is the *Clootie Well*, or Fuaran bean Mhuiristean, much frequented on the first Sabbath of May.

Creag a' Chait-Cat-rock.

Leinster Wood—So called, it is said, in honour of a Duchess of Leinster.

Loch Buidhe-Yellow loch.

Badnaguin—G. Bad na' gaoithean, windy copse. It is near the top of Scotsburn Hill.

An Dùn—The Dùn, at east end of Strathrory. Old people know it as Dùn-gobhal, Fork-fort. They will have it, however, to mean Fort of Goll, the Fenian hero; but 'gobhal' is distinctly two syllables, and, besides, there is a typical fork at the spot, formed by two deep ravines. The name appears as Dungowill 1616 (v. Scotsburn), Dungald 1674. The dùn, or fort, is the second largest in Scotland (Christison's 'Hill-forts'), and was in its time an awkward place to tackle. Its fortifications are well worth examination (v. Trans. of Inverness Field Club, Vol. V.).

Coag—G. An Cumhag; 'cumhang,' narrow—the narrow place where the river enters Scotsburn ravine.

Garbh Leitir—The rough slope, just beyond the 'Cumhag.'

Dalrannich-Dale of bracken.

Scotsburn—The name has now shifted from the burn to the farm of Scotsburn, apparently of old called in part Cabrach, Cabreithe 1571, and in part Ulladale. In 1616 appear on record (Reg. Mag. Sig.) 'the church lands of Ulladill with their crofts called Rifleuche and Riddorache alias the Glen of Ulladill, the wood called Dungowill

between the Girthcroce dividing the common lands of the Burgh of Tayne from Ulladill," &c. The Glen is now called the Glen of Scotsburn. "The Commonty" is still well known.

Parkhill—Site of the post-office near Balnagowan Bridge. The name was transferred along with the P.O. from the real Parkhill, two miles further west.

Poll a' Bhàthaidh—Drowning pool, near the Free Church Manse. This was the drowning pool of the barony of Nigg. The hanging hill is near it, G. Cnoc na croiche. Further south, near the railway, is Cnoc a' mhòid, the Moot-hill.

Meddat—Drummethat and Mekle Methat 1479; (Kilmure) Madath 1541, (Kilmure) Meddett 1575. Local pronunciation has a tendency to Merret; G. Meitheid. For the terminal suffix cf. Rat from rath-d, Bialaid from beul, Caolaid from caol, Croaghat from cruach. This leaves a root 'meith,' which is probably connected with maoth, soft; meith, sappy; meath, fail, giving the meaning, which is appropriate, of soft or spongy place; cf. Muthil.

Shandwick—Transferred from Shandwick, Nigg.

^{1 &#}x27;Na h-alltaichean a' fàs, agus na h-aibhnichean a' meath,' 'the burns growing and the rivers failing,' is a proverb applied to the growth of new families and the decay of old ones.

KILMUIR EASTER.

Kilmor 1296, Kilmure Madath 1541, Kilmure Meddett 1575—G. Cill-Mhoir, Mary's Church.

Milntown—' Myltoun of Methat with its two mills' 1479; G. Baile-mhuilin or Baile-mhuilin Anndra, from Andrew Munro, who built Milntown Castle, c. 1500, or his son, Black Andrew Munro. Now officially known as Milntown of New Tarbat.

New Tarbat—So called by the Cromartie family, from Tarbat, where their former seat was (v. Castlehaven).

Kildary—G. Caoldaraidh, based on caol, narrow, and analysed caol-d-ar-aidh, "d" being euphonic. The 'narrow place' in question is doubtless the river gorge between Kildary Farm and the parish of Logie.

Apitauld (pron. Abijald)—G. Ath-pit-allt; 'àth,' ford, 'pet,' baile, 'allt,' burn. The place is close to Balnagown Bridge. 'Pit' has survived here owing to the prefixing of 'àth,' ford, which caused the sense of 'pit' to be obscured. Were it not for this, the name would no doubt have become Balnault.

Balnagown—Balnegovne 1375, Smith's town; the modern Gaelic is as the English form. Near the castle is a steep old bridge over the river, still in good order, known as 'the King's Bridge,' and

traditionally associated with James IV. It leads to the King's Causeway—the old road to Tain.

Polnicol—Poll Neacail, Nicol's pool. Between the farms of Polnicol and Garty, on the north side of the road is a narrow strip called the Lint-pools.

Garty — Gorty 1368; 'gart,' standing corn; 'goirtean,' small field of corn, W. 'garth.' Also

Knockgarty.

Rhives—G. Na Ruigheannan; le Royis 1479, le Ruvis 1487, later Ruffis; 'ruigh,' land sloping up to a hill in ridges. The G. form is peculiar, and looks like the pl. of a diminutive 'ruighean,' but the pronunciation does not countenance this. It is probably to be compared with such plurals as ainmeannan, léumannan, etc. Cf. Kin-rive. The present farm of Rhives contains, in addition to the ancient le Royis, three other tracts whose names appear in record and are not yet wholly lost :-Auchoyle, the northern part of the farm, partly a slope once heavily wooded, now rough pasture. Achawyle 1351, Achenwyl 1368, Achagyle 1619; 'achadh,' field, and 'gall,' stranger. Near it was Badferne, now obsolete. Knoknapark 1527 and passim in E.R. This was the hillocky part to the N.E. of Delny Station, where the P.O., 'Parkhill,' formerly stood. The P.O. and the name have now been shifted two miles east, just beyond Balnagown Bridge. Badebaa 1587, etc.; also Badebay. This is the part of Rhives lying south of the railway, still known locally as 'the Battybay.' Before being reclaimed, it was dotted with birch clumps; hence 'bad a' bheith,' birch copse.

Delny—Dalgeny 1356; G. Deilgnidh, based on dealg, prickle, whence deilgne, thorns; deilgneach, prickly; 'place of prickles.' Here stood a castle of the Earls of Ross.

Tornabrock—G. Torr na' broc, Mound of the badgers.

Balvack—Bail a' bhac, Moss-town; between Delny Station and the U.F.C. Manse.

Barbaraville—G. an cladach, the shore; its east end is *Portlich*, G. port fhlich (loc.), the wet port—there being no proper place for landing.

Pollo—G. Am Pollan; Estir Polga and Westir Polga 1479; diminutive of 'poll,' pool, or hole.

Balintraid—Balandrade 1479, Bálnatraid 1507; 'baile' and 'tràigh,' sea-shore, genitive, tràghad.

Priesthill—Cnoc an t-sagairt; the pre-Reformation manse and glebe were here. Somewhere to the west of it is said to have been a drowning pool, Poll a' bhàthaidh, but its site can hardly be identified. John the Baptist's Well is, or was, west of Priesthill, near the burn.

Broomhill—Bromehill 1634 appears to represent Ardunagage 1479, Ardnagag 1487, Ardnagaag 1586; 'gàg,' cleft, chink; hence, Height of the cleft. Cf. Gaick.

Inchfuir—Inchfure 1463, Petfure 1479, Inchfure alias Pitfure 1539, G. I's-fiùr (i's=innis); interesting as showing the unique, or at least very rare, change of 'pit' to 'inch' (innis); cf. Pitfure in Black Isle and in Rogart, Porin in Strathconan, Dochfour, Balfour, etc. In the "Book of Deer" there occurs "nice furene," unto Furene, which appears to be an aspirated Porin; '-fure' is from the root seen in Welsh 'pori,' to pasture, and 'poriant,' pasture. Thus 'Inchfuir' means

pasture meadow.

Kindeace, G. Cinn-déis, has been transferred from Nigg. William Robertson, of Inverness, acquired the estate of Kindeace, in Nigg, in 1629. The Nigg estate was subsequently disposed of, and the family acquired the estate now known as Kindeace, in Kilmuir, of old Inchfure, retaining the style "of Kindeace." 'Cinn,' locative of 'ceann;' déis,' perhaps loc. of 'dias,' an ear of corn; 'corn-head;' suitable, but doubtful.

Lonevine—G. Lòn a' bhinn; 'lon,' marsh, or low damp ground; 'binn,' gen. of 'beann,' hill.

Tullich-G. An Tulaich, locative of 'tulach,' hillock.

Burracks—G. Na bùraich; 'bùrach,' digging; 'the diggings'—for peat and turf. The place is a rough peat-moss.

Dorachan-Extension of 'doire,' copse. Cf. for

formation Giuthsachan, place of fir.

Driminault—Druim (n) an allt, 'ridge of the burns,' one of which flows into the Balnagown Water.

Claisdhu—' Clais,' furrow, narrow and shallow valley; 'dubh,' black.

Torran-G. An Torran, diminutive of 'torr,' heap; of old Torran liath, grey hillock.

Badachonachar—Baddiequhoncar, Baddiequhonchar 1571; 'bad,' copse; 'conachair, (1) uproar, (2) a

sick person who neither gets worse nor better

(Macbain's G. Dict.); a large peat-moss in the upper part of the parish. In this case it may be from the proper name Conachar. Cf. Coir' a'

Chonachair (Kincardine).

Dalnaclerach—'Dail,' dele, meadow; 'clerach,' cleric; clerics' dale. It appears to have formed part of the church lands of Kilmuir, and is probably included in the grant made in 1541 by "Master David Dunbar, chaplain of the chaplainry of the Virgin Mary in the parish of Kilmure Madath to Thomas Ross of Balintrait, etc., of the church-lands called Priestishill and Ulladule, reserving to himself and his successors one acre of the lands of Priestishill, lying near the manse on the south side for a manse and garden to be there constructed." Ulladule (v. Logie Easter) was the old name of Scotsburn, which is adjacent to Dalnaclerach.

Kinrive — G. Ceann-ruigh, Kennachrowe 1362, Candenrew 1547, Canderwiff 1549, Kenroy 1556; 'ceann,' head, 'ruigh,' ridgy slope. Kenrive is the hill to which the land slopes up from the sea in a succession of terraces. The various spellings are suggestive of the way in which the G. 'ruigh' became Anglicised—'rive' (pron. riv). Rhives, in the low part of the parish, shows the plural form in Gaelic and in English.

Cnoc-still (west of Inchfure)—Hill of the strip, i.e., strip of grass. 'Still' is genitive of 'steall,' which in O. Ir. is 'stiall,' and means a belt, girdle, strip, piece of anything. Cf. Loch Still;

Caisteal Still (now Castlehill), Inverness.

Carn Totaig (north of Cnoc-still)—Diminutive of 'tobhta,' knoll. The cairn has disappeared, but the place is still counted uncanny.

Heathfield—G. Cal-fhraochaidh; Kalruquhy 1479, Calrechy 1586, Calrichie 1616, from cala, a wet meadow (which exactly describes it), and fraoch, heather. Cf. Calatruim, hollow of the elder (Joyce); Freuchie, now Castle-Grant.

Strathrory—G. Srath-uaraidh; Strathury 1362, Straithworie 1563, Strathworie 1628, but Strathrowrie 1571. The modern English form is due to the false analogy of the personal name 'Ruaraidh,' Rory, which sometimes affects even the Gaelic. The Old Stat. Acc. of Logie states (referring to the Rory or Balnagown Water); "The only river in the parish goes generally by the name of Abhor or river," and in accordance with a custom so general as to be almost a rule, the Strath should take its name from the river. 'Srath-abharaidh' might yield Srath-uaraidh; cf. the dialectic change of famhair, giant, into fua'r, e.g. Tigh 'n fhua'r, The New Stat. Acc. suggests uar, waterspout, which is worth considering. The river is liable to sudden spates.

Druim na gaoith—Windy ridge; a hill in the extreme north-west of the parish.

Craskag—The name, now obsolete, of the burn issuing from Achnacloich loch, and running at the foot of Kinrive hill—the little cross (burn); cf. Allt Tarsuinn (Kincardine).

Allt Rapaidh—Noisy burn; north side of Strath-rory; boundary between Balnagown and Kindeace.

ROSSKEEN.

Rosskeen—Rosken 1270, Roscuyn 1640; G. Roscuithnidh; 'ros,' headland, referring most probably to the promontory on which Invergordon stands, now called 'An Rudha.' The latter part is rather difficult. Dr Joyce notes in Ireland such names as Quinhie and Feaghquinny, from Ir. cuinche, pronounced nearly queenha, the arbutus tree. This suits the phonetics of Roscuithnidh, which would thus mean arbutus head. In a field by the roadside, near the Parish Church, is Clach a' Mhèirlich, the thief's stone.

Saltburn—G. Alltan an t-saluinn. Explained from the tradition that cargoes of salt were hid here in the times when there was a duty payable on that article.

Ord—'Ord,' hammer, in root connected with 'ard,' high; secondary meaning, 'rounded hill'; but the eminence in this case is very slight.

Inverbrekie—Inchbreky 1475, Innachbreky 1511, Uvachbrekie 1608, Innerbreky, 1512, Innerbreke, 1533. The name is now applied to the farm lying north of Invergordon, but formerly included the site of the town. The 'inver' implies a stream, which must have been called the 'Breakie,' from 'breac,' dappled, and is probably that which enters the firth near Rosskeen church. The surface has

- been much changed by cultivation and draining. Inchbreky is 'the meadow of the Breaky.'
- Invergordon appears in Pocock's Tour in 1760. So called by a former proprietor, Sir Alexander Gordon.
- The Cromlet The slope behind Invergordon; 'crom-leathad,' sloping hill-side.
- Kincraig—Kynnacrege 1479; G. Ceann na creige, Rock-end.
- Achintoul—G. Ach an t-sabhail, Barn-field.
- Achnagarron—Probably 'ach,' field, and 'carran,' spurrey; Ir. 'carran,' scurvy grass. Locally from 'gearran,' a gelding, but the phonetics do not suit.
- Rosebank—A modern name; ancient Culquhnze 1477, Culkenzie 1586; 'cùil,' nook, 'Coinneach,' Kenneth?
- Newmore—G. An ne' mhòr, the great glebe (v. Church names).
- Stoneyfield probably represents Feauchlath 1479, Feachclathy 1487, Feauchclachy 1507 Faich nan clach, or, Féith nan clach.
- Coillymore—Kellymmoir 1571; G. A' Choille mhòr, Big wood.
- Rhicullen—'Ruigh,' land sloping up to a hill, and 'cuileann,' holly. There is a remarkably fine holly bush, which must be of great age.
- Riaskmore—'Riasg,' morass with sedge or dirkgrass; 'mòr,' big.
- Tomich—'Tom,' conical hillock, with collective suffix 'ach,' in locative—Place of hillocks.
- Inchindown—Inchedown 1571; G. I's an dùin, Meadow of the Dun, innis, as often, being reduced

to i's. There is no trace of a fort, but Kinrive hill in the part immediately behind the farm is precipitous, and covered with stones. Many large cairns were removed when the farm was extended about forty years ago.

Achnacloich and Dalnacloich—Fie'd and dale of stones; from the large cairn on the hillside, north-

east of the loch.

Dalnavie, Cnocnavie, Nonakiln, Inchnavie—(See Church-names).

Millcraig—Craigemylne 1479, Cragmyln 1507; also molendinum de Crag; G. Muileann na creige —Rock-mill.

Badcall—Badkall 1571 and passim; G. Bad-call, hazel-clump; to the east of Millcraig, and fast becoming obsolete.

Mulnafua—'Fuath,' spectre—Goblin-mill.

Caplich—'Capull,' horse, mare—Place of horses. The name is fairly common.

Obsdale—Obstuill 1548; Norse hóps-dalr, bay dale; from the small bay near it.

Culcairn—G. Cul-chàirn; Culcarne 1571; 'back of the cairn,' i.e., Carn na Croiche, the hanging cairn, on the hill behind it.

Crosshills—Perhaps, in view of the nearness of Nonakiln, the name may be ecclesiastical.

Balnaguisich—Fir-wood stead.

Ardross—'Ard-rois,' height of Ross. Blaeu's Ard-ross is the water-shed between Easter and Wester Ross, which may have been correct in his day. In any case, Fear Ard-rois was in use to denote

Laird of Ardross (in Rosskeen) before Sir A. Matheson's time.

Cuillich—Culyeoth Mekle and Culyeoch Manach (Mid) 1479, Chwleauchmeanach and Chwyulaichmor 1571, Cunlich (Retours and Reg. Mag. Sig. passim), 'Cumhang-lach,' the place of the 'cumhang' or narrow passage, with reference to the gorge of the river on which it is situated. Cf. Coy-lum, Badenoch; Cuag, in Kilmuir; 'cunglach' still means a narrow defile in modern Gaelic.

Dalneich—Horse-dale, Cf. Caplich.

Glaick—Locative of 'glac,' grip; it is, as it were, in the grip of the hills. Very common.

Loanreoch — 'Lòn,' low meadow; 'riabhach,' brindled—from copse alternating with grass and heather.

Balanrishallaich-Fraser's town.

Stittenham seems modern, as it does not occur on record. Gaelic accents the last syllable.

Strathy-G. an t-srathaidh-with -aidh ending.

Crannich—Locative of Crannach, place of trees, or abounding in trees; G. a' Chrannaich.

Srath-na-Frangach—? Tansy Strath, from Frangalus or lus na frang. It was the abode of the noted cattle-thief, "Seileachan," the site of whose house is said to be still distinguishable. Near it is Allt na fuaralaich, burn of the cold place; Aldnaguhorolache 1571.

Coire-ghoibhnidh—Corryzewynie 1571, ? corry of the smithy; at the west end of Kinrive Hill; cf. Ard na goibhne in Tanera. But possibly, Corry of the wintry stream, O. Ir. gam, winter; cf. the Goineag, Badenoch.

Tolly—G. Tollaidh, probably here from 'toll,' hole; 'place of holes.' Tollie-mylne, alias mylne-chaggane appears on record. The lands of Tolly were part of the patrimony of the Chapel of Kildermorie. Above Tolly are Coire Thollaidh and Braigh Thollaidh.

Baldoon—G. Bail' an dùin, town of the dùn. There is a hill fort in the wood near.

Inchlumpie—G. I's-lombaidh; 'innis,' meadow, 'lom,' bare, with -aidh ending. The 'b' is euphonic. The place is a narrow level strip by the river-side. Above it is am Breac'radh, the spotted place; cf. am bog'radh. The ground rises up to Cnoc an t-seilich, Willow-hill.

Strathrusdale—Strathrustell 1691; G. Srathrusdail; Norse 'hrúts-dalr,' ram's dale, with G. srath prefixed. This name is interesting, and suggestive as to the extent and the character of the Norse occupation of Easter Ross.

Aultanfearn—Alder-brooklet. This and the four following are in Stratbrusdale.

Balnacraig-Rock-town.

Dalreoich-Spotted dale; cf. Dalbreak.

Balanlochan-Loch-town.

Braeantra—Braighe an t-sraith, Head of the strath.

Cnoc an t-sithean beag and Cnoc an t-sithean

mor are hills north of Strathrusdale. 'Sith,'

sithean,' hill, usually grassy; especially a green
fairy hill; but often (as here) applied to high
hills with rounded tops. Cf. Schiehallion.

Sithean a' choin bhain—Hill of the white dog. Doire leathan—Broad copse. Beinn Tarsuinn-Cross hill. Very common.

Garraran—G. an gar(bh)aran, the rough place; from garbh, with double suffix; cf. Cloch-ar-an, Giuths-ar-an, &c

Carn Cuinneag—'Cuinneag,' a milking pail. Cairn (3000 ft.) is double peaked, and I am informed that the 'Cuinneag' proper is the western and higher peak, the other being called Carn Màiri, from the name of a girl who perished there while crossing from Strathcarron to Kildermorie. In a rock on the Cuinneag there are several clean-cut hollows, one or more of which is tub or pail-shaped. They are really pot-holes caused by wind action. From these the hill is said to have got its name; but it may be from the fact that, when viewed from a distance, the peaks may be considered, with the help of a little goodwill, to represent a gigantic cuinneag with its 'lug.' This is the explanation of the Sutherland Cuinneag.

The following names, belonging either to Kilmuir or to the border of Rosskeen, are obsolete:

Rawsnye or Risaurie, Knokderruthoill, Ardachath (a cultivated field on Newmore), Glascarne (a cairn), Knocknasteraa, Abianemoir (a wood), Kirkchaistull or Pollograyscheak (a hill), Aldanaherar (burn), Tobirinteir (well in Kinrive), Brakach, Rawcharrache, Rewchlaschenabaa, Chanderaig, Binebreychst, Correbruoch, Almaddow. All these are taken from the marches of Newmore as given in the "Origines Parochiales' for 1571.

ALNESS.

Alness—Alenes 1227; G. Alanais. Local tradition has it that the name Alness applies primarily to the spot where the Parish Church stands, which is at once probable from analogy, and confirmed by old maps and by the fact that south of the church is Pairc Alanais, Alness Park.1 The name, therefore, has nothing to do with Norse ness, a point. Its ending -ais is that seen in Dallas, etc., and the first part is identical with Allan in E. Ross and the Black Isle Allans. There are at least three Scottish rivers called Allan, and this is supposed to be the modern form of the Alaunos of Ptolemy, who also mentions Alauna as a town of the Damnonii. Two roots seem possible; ail, a rock, and that seen in Latin pal-us, a marsh, which in Celtic would drop initial p. Culcraggie and Balachraggan (below), which adjoin the Church of Alness, favour ail; one of the other Allans is Allan nan clach. But another is Bog Allan. Further, Allan in E. Ross, while far from stony, lies low, and was once, doubtless, marshy, while close by Alness Church is a burn and a low damp meadow. Local evidence therefore suggests the meaning of Allan to be 'the bog,' and of Alness,

¹ Seawards of this park is a marshy place called An Inbhir, the estuary, where the burn which flows by Alness Church enters the Cromarty Firth. It is quite possible that this burn was once an "Allan Water."

'place of the Allan, or wet place.' Cf. the Welsh and Cornish rivers Alun.

- Ardroy—'Aird,' promontory; 'ruadh,' red; a point west of Alness point. The 'stell,' or fishing station of Ardroy is mentioned in 1479; also "the Flukaris croft."
- Teaninich—G. Tigh 'n aonaich, Moor-house, or Market-house. The name appears in the Retours, but not in the Ex. R., where the modern Teaninich appears as "the two Culmelathquhyis" (th=ch), 1479 and passim; Culmelloquhy 1526, Culmalochie 1586, Ovir-culmalochie 1526. The two Culmalochies were thus Over- and Nether-Culmalochy.
- Coulhill—G. Cnoc na cùil; the higher part of the village, in rear of the main street. Balnacoule 1583.
- Culcraggie—Culcragy 1479; G. Cuil-chreagaidh, Rocky-nook, creagaidh being the old locative of creagach. The banks of the burn which adjoins the farm are steep, but not rocky. The reference is rather to large boulders with which part of the farm near the present house was once strewn.

Ballachraggan-Town of the little rock.

- Balnacraig—G. Bail' na creige. Rocktown, so called from the precipitous banks of the Alness River close by.
- Contullich G. Cunntulaich; 'con,' together; 'tulach,' hillock; 'congeries of hillocks,' accurately descriptive. Cf. Conachreig, Coneas, Contin, etc. A park at the east side of the Boath road, near

the Contullich farm-servants' cottages, is called *An Triubhais*, the Trews, probably because of a resemblance to that article of dress at a time when the field was only partly reclaimed.

Clashnabuiac-Cleft of the yellow flowers.

Tallysow (always with the article both in English and Gaelic, which latter is sounded as the Eng.). referred to in the New Stat. Acc. as Novar Inn. The name appears in Jamieson's Scottish Dict. as Tilliesoul, "a place at some distance from a gentleman's mansion-house, where the servants and horses of his guests are sent when he does not choose to entertain the former at his own expense." He gives also the form 'tilliesow.' Derived by Jamieson from French 'tous les souls,' the place where all the drunkards congregate, or 'tillet les soulds,' soldiers' billet, a place where soldiers are quartered out with money to pay for lodging; or, G. 'tulach an t-sabhail,' barnhillock. The last is out of the question. Tallysow is by the roadside, near Novar House. and there is another Tallysow near Maryburgh.

Novar—Tenuer, Blaeu. G. Tigh 'n fhuamhair, Giant's house.

Fyrish (farm and hill)—G. Foireis; Fyrehisch 1479, Feris 1539; the spelling varies almost with each appearance, and sometimes becomes even Fischerie; probably from Norse 'fura' or 'fyri,' pine-tree. Fyrish is and was noted for its wood. To the back of Fyrish hill, towards Ardoch, is Poll a' Mhucainn, Poll of the place of swine.

Here, according to local tradition, was concluded the Communion service held at Obsdale in 1675, which was broken up on the approach of a party of soldiers sent to apprehend the minister.

Ballavoulin-Bail' a' mhuilinn, Mill-town.

Assynt—G. Asaint; Norse 'áss,' rocky ridge; 'endi,' end. Cf. Assynt in Sutherland.

Aultgrande—G. an t-allt-grannda, the 'ugly burn' which flows through the famous Black Rock.

Cladh Churadain (see Church names).

Druim nan Damh-Stag ridge.

Redburn—G. an t-allt dearg.

Uig—G. an ùig, 'vik,' bay, but it is well inland, and so is an extension of the primary meaning.

Sockach—G. an t-socaich, a locative from 'soc,' snout, fore part of anything, with the suffix -ach. Common as a name for places that project.

An Lainn—Loc. of lann, enclosure; very rare in Scottish names, but cf. Lhanbryde; an Garbhlainn (Anglicised Caroline) on the farm of Tullich, Strathnairn. Part of Lainn is am blàr borraich; borrach is a species of rough grass. Near Glenglass School.

Lorgbuie—G. an lorg bhuidhe, the yellow track. Achnagou!—'Gobhal,' fork; 'field of the fork.'

Balnard—Town of the height.

Eilean na Cabhaig—(In Val. Roll Ellancavie), Island of the hurry. With it goes Bruach dian, steep bank.

Loch a' Chapuill—'Capull,' horse; Horse Loch.

Meall an Tuirc—'Torc,' boar; Boar's Hill.

Bendeallt (Bénnjullt), on O.S.M. Beinne na diollaide; an un-Gaelic-looking name; possibly corrupt.

Cnoc Léith Bhaid or, Cnoc an liath bhaid, hill of the grey clump. (O.S.M. Cnoc Liath Fad).

Cnoc Coille Bhrianain—(O.S.M. Cnoc a' Ghille Bhrònaich), now often simply 'Brianan;' Hill of Brendan's wood; but 'coille' is almost certainly a recent corruption of 'gille,' servant, follower.

Loch a' Mhàgraidh—From màg, pawing, paw; also toal, Loch of the place of toads (possibly of pawing); cf. Mucarach, from muc, pig.

Sgor a' Chaoruinn-Rowan-tree rock.

Meall nam bò-Cow-hill.

Kildermorie (see Church names). Above the old chapel is Creag na Cille, Church-rock, below which is Glaic nan Clerach, where the parson of Kilmuir was killed by the parson of Kildermorie (or vice versa); near the chapel is Tobar Mhoire, Mary's Well. A market, Feill Mhoire, was once held here. The waters of Loch Moir, G. Loch Mhoire, are locally reputed to have an underground outlet to Loch Glass, a tradition noted by Macfarlane (c. 1750), who says that its waters sanctify those of L. Glass. Between Kildermorie and Teaninich, on the north side of Loch Moir, is Allt na Fuirrid, Ir. furbaide, a cutting out?

Leathad Riabhach—The 'brindled hill-side,' north of Loch Moir—a precipitous rocky face.

Am Màm—' Màm,' large round hill; M.Ir. 'mamm,' breast. Cf. 'Cioch' as a hill name

Kinloch—Loch-end; at the end of Loch Moir.

Boath—Bothmore 1583; G. na Bothachan, the places of booths or huts. The name applies to the spacious strath, or rather half-strath, from Cnoc a' Bhoth, Hill of the booth, which runs north and south at its western end, to Cnoc 'Chroisg, Hill of the crossing. In Cnoc a' Bhoth is Creag a' Bhoth, Rock of the Booth, and under it, Both-bhig, with a field, am Blàran Odhar, the dun field, at the top of which is a sloping piece of grass called am Bard, the meadow, a name common in the district; not yet obsolete in Badenoch speech. Both-mhòr is next to Glaick. The great cairns of Boath are noted below. There are hut circles and numerous tumuli on Cnoc Alasdair, and on the highest of the hillocks to the east of Strone are the ruins of a hill-fort or broch with many tumuli on its south-east side, and a hut circle to the west.

Poll na Cuilc—Reedy pool, in the river east of Kinloch.

Strone—Nose; Cnoc na Srdin, the hill running to a point which separates Boath from Strathrusdale. West of the Strone peat road is Druim na Ceardaich, Smithy Ridge, with a curious circular ruin, said to have been a smithy. East of it An Ruigh Dreighean, Thorn-slope, with a small cairn.

Glaick—G. a' ghlaic, the hollow; part of the farm so called is the highest cultivated land in Boath. Near it is an t-Uchdan, the terrace, breast-let.

Duchan—Probably based on dubh, black; the little black place.

- Ballone—Bail' an loin, town of the loan, or wet meadow. Above the farm-house is Am Bard, the meadow.
- Allt na' Cnuimheag—Burn of worms; explained locally by reference to a skirmish with cattle-lifters which took place near it, after which the dead were left unburied.

Milltown-G. Baile-mhuilinn.

Cnoclea—G. An Cnoc-liath, grey hill, from the grey appearance given by the two great cairns on the moor. One of these has an oval megalithic chamber, once vaulted, and still over eight feet deep. The other is much destroyed.

Acharn—'Ach,' field; 'carn,' cairn. It is adjacent to the cairns; 'field of the cairns.'

Clais na' mial—A small winding glen opposite the road leading to Acharn; 'saltus pediculorum,' locally explained (1) from its convenient privacy, (2) from the poverty of its grass and consequent effect on cattle. But 'mial' is used here in its old general sense of 'animal'; 'beasts' hollow.'

Balnagrotchen—Bail' nan croitean, croft-township; the hill to the south west is Cnoc na Leacachan, Flag-stone hill; corruptly, Cnoc ar Leacachan. (O.S.M. Cnoc liath na h-Acain).

Balmainach—G. Bail' meadhonach, Middle-town; between Acharn and Loanroidge.

Loanroidge—G. An Lon-roid, wet meadow of bogmyrtle, which is very plentiful here. East of the farm-house is a pretty meadow by the river-side, called Bàrd nan Laogh, calves' meadow. Further along is *The Assarow*, G. an asaradh, a stretch of pasture sloping up from the river, based on fasair or asair, pasturage. It has no connection with Ir. Assaroe. Below the Assarow is *Am Poll Ruadh*, the red pool, the deepest in the Boath part of the river.

Pollag Aitionn—Juniper pool; in the river below Loanroidge Farm. Known also as Poll nam morbh, Pool of the fish spears. It is a good pool for salmon and sea-trout. East of it is

Poll na' Clàr—As this is a good place for crossing by leaping from stone to stone, the meaning may well be that seen in many similar Irish names, Pool of the Boards, i.e., planks to facilitate crossing.

Cnoc 'Chroisg—' Crasg,' a crossing; the hill over which the road crosses into Boath. The old road crossed rather to the west of the present road.

Lealty—Lealdy 1622; G. Lethalltaidh; 'leth-allt,' half-burn, i.e., the sloping land on one side of the burn, common as Leault, but here it shews the -ie termination. A 'Leault' is usually a 'one-sided' burn, and is so here. East of Lealty and north of Ardoch is a wooded hill, Cnoc Churadair, a name which looks like "hill of the sower," but it really stands for Cnoc Churadain, St Curitan's hill.

An Corran-Dimin. of 'coire,' corry.

Ardoch—G. An ardach, the high place. Below it, north of the present road, is An Cabhsair fliuch, the wet causeway, part of the old road.

- **Baddans**—G. Na Badanan, the little copses. A little south of the farm-house and east of the road is Am Bàrd, a nice flat field.
- Clais druim bhàthaich—Cleft of the byre-ridge. Auchvaich and Ardache appear in 1608 as pendicles of Contullich.
- Multovy Multowy 1490; G. Multabhaidh, an extension of 'mult,' wedder; place of wedders. Cf. Muckovie, place of swine. The termination represents an early -ab-, -ob-, -ub-. Cf. Cen-abum, Or-obis, Es-ubii.
- Cnoc Duchary—Probably 'dubh-chàthraidh,' the black-moss-place. A great cairn containing cists stood on its easter slope.
- Cnoc Céislein—Hill at back of Fyrish; a derivative of Ir. 'céis,' sow. It is a broad-backed hill, and faces Meall an Tuirc (Boar's Hill) on the west. Cf. the Boar of Badenoch and the Sow of Atholl. East of it is Poll a' Mhucainn, noted above.
- Averon—The local name of the Alness River. The local derivation is worth recording. Once on a time there lived at Kinloch a widow with two sons. One died suddenly, and not long thereafter the second was drowned in crossing the ford above Poll na Cuilc. When the sad news was brought to the mother, she exclaimed, "M' ath bhròn!" (My second sorrow!), whence the river is called Averon to this day. A similar derivation is locally given for Carn-averon in Aberdeenshire. The name is best regarded as an extension of O. Ir. ab, river, with diminutive termination—

Abh-ar-an. Strictly it is said to apply only to the part from L. Moir to the junction at Strath-rusdale. An equation with the Gaulish Avara, though tempting, would be rash. Cf. Strathrory, Avoch.

Ceann-uachdarach: "lands of Candwachterach with its brewhouse (cum brasina)," 1642—upperhead; beyond Kildermorie, but of old evidently a less lonely place than it is now. It was near the drove road from the north to Dingwall.

Carn Sonraichte—Cairnehondrig 1619; 'notable cairn,' north of Kildermorie.

Loch Bad-a-bhàthaich—Loch of the byre-clump.

About a mile to the east of it is Clach àirigh a'

Mhinistir, Stone of the Minister's shieling.

Creachainn nan Sgadan—Bare hill-top of the herring. There is a local tradition of a shower of herring, which may be founded on fact; for inland places in Ireland similarly named, see Joyce II., 312.

Bad-sgàlaidh—(Also Bothan Bad-sgàlaidh), about five miles beyond Kildermorie, and noted for ghosts; Ir. scàl, spectre; "Spectre-clump." In this direction, near the river, is *Braonan*, the little wet place; v. Fairburn.

KILTEARN.

Kiltearn—Kiltierny 1227, Keltyern 1296; G. Cilltighearn. Usually explained as 'Lord's Kirk,' either in the sense of 'Church dedicated to the Lord,' or from some early chief of the Munros having been buried there. As for the first of these explanations, there seems to be no parallel for such a dedication, though we find indeed Cill Chriosd. As to the second, the burying-place of the family of Fowlis, from the earliest times of which we have any record, was in the Chanonry of Ross, and it is in any case extremely improbable that the church should receive its designation from the burial of a chief. A third theory is a dedication to St Ternan, who is supposed to have been a contemporary and pupil of Palladius. This also is unsatisfactory, for though Ternan's name is preserved in Banchory-Ternan, dedications to him are extremely rare, and, moreover, it is difficult to see how Ternan would suit the phonetics, for the last syllable, '-an,' could hardly have been dropped. The most feasible explanation is a dedication to Tighernach. Cf. Kiltierny in Ireland with Kiltierny 1227.

The parish includes in its western part the old parish of Lumlair; Lemnelar 1227, Lymnolar and

Lumlar 1548; G. Luim na làr; luim, locative of lòm, a bare surface; làr is most probably genitive plural of làir, mare; làr, the ground, not being suitable in respect of meaning and gender. Names from the various words for 'horse'—each, capull, marc-are very common, arising from the old practice of keeping the horses on a pasture by themselves; cf. Glenmark, Glenmarkie, Ardincaple, Kincaple, Caplich, Dalneich. The church of Lumlair, according to the Old Statistical Account dedicated to the Virgin Mary, and in modern times known as St Mary's Chapel, stood at Lumlair near the sea-shore. The site referred to is close by the roadside, about two and a-half miles east of Dingwall. The foundations of the chapel are still visible, with an ancient and now disused burying-ground, called Cladh ma-Bhrì (Kilmabryd, Blaeu). This burying-ground is doubtless called after the saint to whom the chapel was dedicated, and who, moreover, from the above well-known modern Gaelic form of the name, could not have been Mary. Blaeu's Kilmabryd suggests Bridget, but her name in Gaelic is always Brid, never Bri. The only name that satisfies the phonetics is Brig, later Brigh. There were at least two Irish female saints so called.

Fowlis—G. Fólais (narrow o); cf. Allt Fólais in Gairloch (Loch Maree), Foulis in Aberdeen (G. Fólais), Fowlis in Perth, Fowlis in Forfar. The oldest forms of all are similar to the modern.

The phonetics indicate a lost 'g' or 'd' before 'l,' which suggests fo-glais, foghlais, from fo, under, and O.G. glas, water, 'Sub-water,' or 'Streamlet'; cf. for meaning Welsh 'goffrwd,' streamlet, the philological G. equivalent of which is 'fo-sruth.' (For the phonetic process involved, cf. 'foghnadh,' sufficiency, from O. Ir. fognam). A small burn, Allt Fólais, runs through the Glen of Fowlis, and there are burns near all the other places of the same name.

Drummond—G. Druimein, locative of drum, ridge; cf. Drymen, in Stirling.

Balconie—Balkenny 1333 and 1341; G. Bailenidh, based on baile, strong; Welsh balch, proud; for the extensions of the root cf. Delny. The Gaelic form is decisive against baile, a town or stead, and compels me regretfully to give up a former identification (by myself) of Balkenny of 1333 with Petkenny of 1281. The traditional explanation is Baile Comhnuidh, dwelling place, to wit, of the Earls of Ross; but the meaning cannot be other than 'the strong place.'

Teanord-G. Tigh 'n ùird, Ord-house.

Katewell—Catoll 1479; Keatoll 1608; G. Cladail; Norse kvi, fold; dalr, dale; cf. kvia-bolr, milking place; kvia-bekkr, fold-beck.

Swordale—Sweredull 1479; G. Suardal; Norse svörðr, sward; dalr, dale.

¹ Charters granted at Balkenny by Hugh, Earl of Ross, and by William, Earl of Ross.

² In 1281 William, Earl of Ross, granted a quarter of land, which was called Petkenny, to the Bishop of Moray. Petkenny cannot be located.

Balachladich-Shore-town.

Ardullie—G. Aird-ilidh; the latter part may represent 'ileach,' variegated, in which sense may be compared the uses of breac, riabhach, ballach, blar; 'speckled height.' Dilinn, as in leac dhilinn, natural rock, will not suit, as the i of Aird-ilidh is short.

Pelaig—Pellock 1583; G. Peallaig. Rob Donn uses 'peallag' in the sense of 'rough garment'—dimin. of 'peall,' hairy skin, borrowed from Latin pellis, hide. But the meaning is not satisfactory as a place-name, and the word may be non-Gaelic—as is indeed suggested by the initial 'p.' 'Peallaidh' is a Pictish river-name, seen in Obair-pheallaidh, Aberfeldy. Peallaidh is used in Lewis as the name of a water-sprite. (Cf. German quell, a spring).

Clachan Biorach—'Pointed' or 'standing stones they consist of two equal ovals joined to each other, and are described minutely by the late Mr Roderick Maclean in his "Notes on the Parish of Kiltearn" (Gaelic Society Transactions XV.) North of the Clachan Biorach is Cnoc an Teampuill, Temple Hill. There are also Clachan Biorach at the head of Clare.

Fluchlady—Fliuch leathad, wet hillside, with -aidh ending.

Bogandurie—Bogginduiry 1696; G. Bog an dùbhraidh, gloomy bog.

Culbin-Back of the hill.

Octobeg—G. An t-ochdamh beag, the small octave, i.e., eighth part of a davach; cf. Ochto, Kincardine.

Cnoc Vabin—G. Cnoc Mhàbairn, a name showing the good Celtic termination -ernos, but otherwise obscure; perhaps a personal name.

Fuaranbuy-Yellow-well.

Strongarve-Rough nose or point.

Skiach (water) — Scraiskeith 1479; G. Allt na sgitheach; O. Ir. sce, G. sgeach, hawthorn; a common element in names; cf. Altnaskiach, near Inverness.

Culnaskiach — Culnaskeath 1546; nook of the Skiach, or, of the hawthorn.

Teachatt (so, 1608)—G. Tigh-chait, Cat-house; cf. Cadboll.

Knockancuirn—Cnocan, dimin. of enoc; caorunn, rowan.

Rhidorach — Ruigh, slope; dorach, dark; dark slope.

Clare—Clearmoir 1608; G. An Clàr; but also, anns na Clàr; clàr, board, hence a flat place. But cf. Poll na' Clar in Alness.

Gortan-G. Goirtean, small field of corn.

Knockantoul-Barn-hill.

Druim—Ridge.

Achleach—Achlich 1608; Achleich 1633; G. Achleitheich, locative of "ach-leitheach," half-field, i.e., field on a hill side. A cold sunless place.

Sgorr a' Chléi'—Creel peak; an exceedingly steep piece of land, where, according to tradition, manure, etc., had to be carried in creels. Gleann and Meall na Speireig—Glen and Hill of the Sparrow-hawk—'speireag.'

An Socach—The Snouted Hill; a spur of Wyvis.

Cabar Fuais-The Antler of Wyvis.

Allt nan Caorach—Altnagerrack 1608; sheepburn; its precipitous sides are dangerous for

sheep.

Loch Glass and Glen Glass—O.G. glas, water; cf. R. Glass in Strathglass; Douglas Water, where Eng. 'water' is a translation of 'glas;' Glenfinglas (fionn-glas, white-water). Findglais and Dubglas appear in a list of 'healing waters' in Ireland (O'Curry, M. and C. III. 97). Dubglas (Blackwater) is somewhat disguised in Inveruglas (L. Lomond). The river flowing through Glenglass is called in its lower reaches, where it passes through the famous chasm of the Black Rock, the Allt-grannda, Ugly Burn. The old name, at least of the upper part, must have been Glass. The river flowing into Loch Glass is now known as Abhainn nan èun, Bird-river (O.S.M.)

Corrievachie—G. Coire-bhacaidh, an old locative

of Coire-bhacach, bent corry.

Cuilishie—G. Caolaisidh, the narrows. "The narrow passage at the lower end of Loch Glass. Here is the ford of the old drove road that passed that way."—Mr R. Maclean. Cf. Lienassie.

Kinloch—At the eastern end of Loch Glass.

Eileanach—Place of islands; it lies low by the river side, and is liable to be flooded.

Allt na Cailce—Chalk Burn; on its right bank is considerable deposit of lime, which is constantly added to by a tiny rivulet.

Cnoc a' Mhargadaidh—Market Hill. There is a tradition of a market, which is probably correct, in view of the nearness of the old drove road from Sutherland. Certain enclosures near the foot of the hill may be explained as connected with this market, or they may be very much older. There are numerous small cairns and some fine hut circles. There are traces of a road leading to the top, and on the top is black earth with charcoal fragments. At least one flint has been found on the top.

Coneas—The remarkable double waterfall below Eileanach. Con, together; eas, waterfall: 'combination of falls'; cf. Conachreig, Contullich, Contin, Conval, Conchra, Conglas, Conaglen.

Clyne—Clon 1231, Clonys, 1264, Clyne 1350-1372; G. an Claon, the slope; now Mountgerald. 'Amadan a' Chlaoin' (the Fool of Clyne) was a well-known character in the earlier half of the 19th century.

Kilchoan—Church of St. Congan, now Mountrich.

Loch nan Amhaichean—Loch of the Necks; Loch
Gobhlach (O.S.M. Loch nan Gobhlag), Forked
Loch; Loch Coire Feuchain (?); Feur Lochan,
Grassy Lochlet; Loch Bealach nan Cuilean;
Loch na' Druidean (O.S.M. Lochan Driogan),
Loch of the Starlings; Loch Mhiosaraidh (O.S.M.
Loch Measach), Loch of dairy produce, are all in
the uplands of the parish.

Allt Dubhag-The small black burn.

Ath a' bhealaich eidheannaich—Ford of the ivypass.

Balnacrae-G. baile na crè, clay-town.

Culcairn—G. Cul-chàirn, behind the cairn; the cairn exists no longer.

Dun-ruadh-Red fort.

Teandallan—Explained by Mr Maclean as "house of swingle-trees or plough-yokes." "A carpenter lived here, who made a trade of them." Dallan also means a winnowing-fan.

Altnalait—G. allt na làthaid, burn of the miry place; near Tulloch, and at the western boundary of Kiltearn. Based on root of làthach, mire, with ending seen in Bialid, &c.

Modern names are :-

Evanton—G. Bail' Eoghainn, or am bail' ùr, Newtown, as opposed to the old village of Drummond on the west side of the river. Evanton dates from about 1800.

Fannyfield—Part of Swordale; formerly am Bogriabhach, brindled bog.

Mountgerald, formerly Clyne, so called, says Mr Maclean, by a Mackenzie who owned the place about the middle of the 18th century, in honour of the supposed Fitzgerald descent of the Mackenzies.

Obsolete are:—Arbisak, 1608, and Badnagarne, a pertinent of Keatoll.

DINGWALL.

Dingwall—Dingwell in Ross 1227, Dignewall 1263, Dingwal 1308, Dingwall 1382. Norse, Thingvöllr, Field of the Thing, the Norse general court of justice. Dingwall was therefore the centre of the Norse administration in Ross. The most southerly Norse place-name in this direction is Eskadale (Beauly), but Norse influence doubtless extended further. A mound, supposed to have been the actual meeting place of the Thing, is referred to about 1503, when James, Duke of Ross, resigned the earldom, and reserved to himself for life the moot-hill (montem) of Dingwall beside the town, in order to preserve his title as Duke. Dingwall is in Gaelic In'ir-pheofharan, Inver-peffray, and Inverferan appears in a Bull of Pope Alexander IV., 1256 (Theiner Vet. Mon.).

Another term applied in a more or less familiar way to the ancient town is Bail' a' chàil, Kailtown, but of the antiquity or origin of this term we cannot speak with confidence. Under date 1526 appear the following names connected with the burgh of Dingwall:—Blakcaris-land, Gray Stane, Mill of Brigend, Acris Scotte, Schortaker, march of Fesallich (dirty bog channel), Thombane (white-hillock). In 1655 we have the Boig of

Dingwall within the Burgh thereof, called Boigmoir, including Boigmoir or Westerboig, the Midboig and the Eister Boig, within the parish of Dingwall.

Tulloch 1507, Tulch 1563; G. tulach, hillock; common also in locative case as Tullich.

Kildun—Thomas Dingwell of Kildon 1506, Kildun 1527; G. Cill-duinn, locative of Ceall-donn, brown church. Cf. Killin, from Cill-fhinn, white church; Seipeil Odhar, dun chapel; An Eaglais Bhreac, the spotted church (Falkirk).

Humberston — Formerly Upper Kildun. Major William Mackenzie, of the family of Seaforth, married Mary Humberston.¹

Pitglassie—Petglasse 1526; G. Bad a' ghlasaich, Lea-town; the change from 'pit' into 'bad' is very rare; but cf. Pitenglassie, G. Bad an glais tir.

Kinnairdie—Kynnardy 1479; G. Cinn-àrdaidh, head of the high ground; "the four Glakkis quhilkis are the ferd quarter of Kynnarde," 1539; "the demesne lands commonly called Kynnairdie, and the lands of Glakkis, a fourth part of the said demesne lands," 1584.

Drynie—Wester Drynee 1479; G. Droighnidh (no article); droigheann, thorns, with -aidh ending.

Other names in the lower part of the parish explain themselves: — Bakerhill, Blackwells, Knockbain, Allanfield, Croftandrum, Baddamhroy (copse of the red stag or ox).

¹ V. A. Mackenzie's "History of the Mackenzies," p. 331.

In the uplands are Cnoc a' Bhreacaich (O.S.M. Cnoc a Bhreacachaidh), hill of the spotted place; Leathad a' chruthaich (O.S.M. Leidchruich), hill-side of the quaking bog; cf. suil-chruthaich; Meall a' ghuail, Coal Hill, noted for excellent peats used for smithy charcoal, as was the regular custom before coals became available. Meall na speireig (hill of the sparrow-hawk, at the junction of Dingwall, Fodderty, and Kiltearn).

FODDERTY.

Fodderty—Ecclesia de Fotherdino 1238, Fotherdyn 1275, Fothirdy 1350, Fothartye 1548, Fedderdy 1561; G. Fodhraitidh (close 'o'). The spellings of 1350 and 1548 still represent the common English pronunciation. Fodder or fother, as a prefix, is well known on Pictish ground. Fodderty itself is the most northerly instance; in Inverness-shire is Fodderletter (Tomintoul); in Aberdeenshire, Fetterangus, Fetternear, and Fedderat (Fedreth 1205, Feddereth 1265); in Kincardine, Fetteresso (Fodresach, Pict. Chron.), and Fordun, which in St Berchan's Prophecy is Fothardun; also Fettercairn (Fotherkern, Pict. Chron.); and in Perthshire, Forteviot, the Fothuirtabaicht of the Pictish Chronicle. As a suffix it appears in the Annals of Ulster, under date 680 A.D., "obsessio Duin Foithir," and again, 694, "obsessio Duin Foter"—siege of Dunottar. The change to 'Fetter,' seen in the Aberdeen and Kincardine names, is curious, but mostly late, and perhaps a matter of umlaut in Scots dialect.

Fodder, early Foter and Fother (in modern Gaelic 'for' with close 'o'), is best regarded as a comparative of 'fo,' under, and may be compared with 'uachdar,' upper, from the root seen

in 'uasal,' high. The strong accent on Fodder, G. For, may have helped to obscure the second part of the compound. The ending -ty(n) is not uncommon on Pictish ground, and is always troublesome; cf. Cromarty, Navity, Auchtermuchty, Buchanty. It is, however, probably safe to say that the meaning of Fodderty must be something like 'Lower place,' in contrast to Achterneed.

The modern parish of Fodderty includes the ancient parish of Kinnettes—Kenneythes 1256, Kennetis 1561, Kynattas 1574; Gael. Cinn-it'ais, 't' soft. The name is now applied to the farm on the high ground to the west of the Spa. 'Cinn' is the locative case of 'ceann,' head. The ending, 'ais,' is seen in Allt-ais (Altas), Fearn-ais (Farness), Forres, Durrais (Dores), Dallas, Geddes, being practically a local suffix. The middle part-it- is obscure, but may possibly be referred to Welsh 'yd,' corn; O. I. ith; giving a meaning 'place of corn;' Kinnettes, head of the corn-land.

Achterneed—Wethirnyde 1476, Ouctirnede 1479; G. Uachdar-niad, the high ground rising up from the plain of Fodderty, Uachdar means 'upland'; niad can hardly be explained from any Gaehc or Irish source, but it would very well represent Welsh 'nant,' valley; cf. Welsh cant, Gael. ceud, W. dant, G. deud. Achterneed would thus mean, 'The land above the valley.' Above Achterneed is a cup-marked stone called a' chlach phollach, the stone full of holes.

Strathpeffer—G. Srath-pheofhair, 'Strath of the Peffer.' Peffer occurs as a burn name in Inverpeffray (Crieff), and there are two Peffer burns in Athelstaneford (Haddington), also a Peffer Mill at Duddingston. The initial 'p' indicates a non-Gaelic origin. Dr Skene, misled by the resemblance of Inchaffray (Insula Missarum, Mass Isle), has referred Inverpeffray and Strath-peffer to Ir. 'aifrend,' a mass, which is quite out of the question. The various Peffer streams are more likely to be connected with the root seen in Welsh 'pefr,' beautiful, fair; 'pefrin,' radiant; 'pefru,' to radiate.

Knockfarrel—G. Cnoc-farralaidh; 'far' in composition denotes 'projecting' or 'high'; e.g., 'far-bhonn,' fore-sole; Ir. 'for-dorus,' porch; G. 'far-dorus,' lintel; 'for-all,' high cliff. farralaidh, a of 'farr' is indefinite in quality, indicating that it has been affected by a succeeding slender vowel, which has become broadened in its turn. This gives an original far-eileach, in locative far-eiligh, 'high' or 'projecting stonehouse,' or 'stone-place,' with reference to the important vitrified fort which crowns the hill. For 'eileach' in this sense, cf. na h-Eileachan Naomha or Garvelloch Isles, Jura; also the great Irish Ailech. Cf. also Farrlaraidh, Rogart, from far-laraigh, old locative of larach; 'projecting site.'

Castle Leod—Contaneloid 1507, Kandinloid 1534, Cultenloid 1547, Cwltelloid and Cultaloid 1556, Cultalode 1575, Cultelloud, 1609, Culterloud 1618. From these old forms it appears that Castle Leod is a corruption, facilitated doubtless by the presence of the 'castle,' which bears date 1616. Contaneloid and Kandinloid represent 'Ceann an leothaid,' Head of the sloping hill-side; the other forms point to 'Cùl da leothad,' At the back of two slopes, to wit, the slope of Achterneed and that immediately to the west of the castle.

Ardival—Ardovale 1479, Le Tympane de Ardovale 1487, Ardwaill with its mill called Tympane Myln¹ 1586, half davach of Ardauell 1655; G. Aird a' bhail', Height of the town or farm-stead.

Kinnellan—Kynellane 1479; G. Cinn-eilein, Islandhead, from the small artificial island in Loch Kinnellan, "resting upon logs of oak, on which the family of Seaforth had at one period a house of strength"—New Stat. Acc.

¹ The site of the old mill is still well known, a little to the west of the present railway station, and just behind the stables. In 1681 it is mentioned as "Tympane mill, near Clach an Tiompan," the stone in the grounds of Nutwood near the public road, inscribed with an eagle and "horse-shoe" ornament. There seems now to be a tendency to the absurd corruption 'Muileann tiunndain' and 'Clach an tiunndain'-' turning mill' and 'stone of the turning,' a corruption arising from 'tiompan' not being understood in this connection. 'Tiompan' has two quite distinct meanings-(1) a musical instrument; (2) a rounded, one-sided knoll. In this sense it is common in place-names, and may be compared in point of derivation with English 'tump,' Greek 'tumbos,' Lat. 'tumeo,' Gael. 'tulach,' Welsh 'twmp,' a mound. In this particular case the 'tiompan' is the knoll on which the house of Nutwood stands, and which is exactly all that an orthodox 'tiompan' should be. I have been told that 'tiompan' is used in a third sense-viz., a narrow gully, or even the nozzle of a bellows; and in support of this was quoted the proverb : "Tha a' ghaoth cho fuar 's ged a bhiodh i tighinn a tiompan "-The wind is as cold as if it were blowing out of a bellows' mouth.

Ulladale—Elodil 1476, Ulladall 1479; G. Ulladal is Norse, and probably means Ulli's dale. Cnoc Ulladail is the hill above Castle Leod. Cf. Ulladale in Logie Easter, Ullapool, etc.

Park—Park 1476, le Park 1479; G. a' Phàirc. The battle of Park, Blàr na Pàirce, between the Mackenzies and the Macdonalds, took place about

1490.

Dochcarty—Dalcarty and Davachcarty 1541; G. Do'ach-gartaidh: dabhach of the corn-enclosure.

Davochcarn—Dalfcarne 1479; G. Do'ach a' chàirn, davach of the cairn.

Davochpollo—Dalfpoldach 1479, Dauchauchpollo 1526; G. Do'ach a' phollain, Davach of the pool.

Davochmaluag—Dalfmalawage 1497, Dalmalook 1584; G. Do'ach Mo-luaig, St Moluag's davoch.

These three were included in the farm of Brae, 1777. On the moor to the west of the Heights of Dochcarty, G. Brèigh Doch-gartaidh, are five stone slabs, heavy, broad, and pointed, marking an oval of about ten to twelve feet axis. They are called Na Clachan Gòrach, the silly stones, and are evidently part of what was once the central chamber of a large round cairn, now almost quite removed. They may be compared with the chambered cairn near Acharn, Alness.

Inchvannie—Inchevaynel, Enchewany 1554, Inchvandie 1584; G. I's-mheannaidh, probably from meann, a kid. These inshes were places frequented

by cattle.

Blarninich—G. Blàr an aonaich, Plain of the meeting, or, of the moor. It is near the church of Fodderty.

Inchrory—Chapel of the Virgin Mary of Inchrory 1349, Inchrory 1583, Inchrorie 1609. G. I's Ruaraidh. On the right bank of the Peffery, immediately opposite the old burying-ground of Fodderty. Here stood the chapel of Inchrory. To the north of the burying-ground was 'Croit an Teampuil,' Temple Croft, where stone coffins have been found (O.S.A.). "Rory's Mead."

Dochnaclear—Dauachnacleir with the mill 1533, Davachnacleir 1533; G. Do'ach nan cliar, davach of the "cliar"; cliar here has probably its old meaning of clergy; in modern Gaelic it means poet or hero. The place is above the farm of Fodderty.

Keppoch—G. a' cheapaich, the tillage plot. Common.

Bottacks—G. na botagan (close 'o'); botag in place-names means a sun-dried crack, or narrow channel.

Creag an Fhithich—Raven's Rock.

Rogie—le Rew 1476, Rewgy cum le Ess (with the waterfall) 1472, Rewy 1527, Rowe, Rowy 1575, Rowy 1614; G. Roagaidh, name of burn and district; ? Norse rok-á, splashing, foaming river; cf. Loch Roag, Lewis. Doubtful; cf. Errogie, Inverness.

Strathrannoch—Foreste de Rannach 1479, Strathrannoch 1542; strath of bracken. Cf. Rannoch and Loch Rannoch in Perthshire.

Allt a' choire ranaich—Burn of the bracken corry, in Strathrannoch.

Lùb a' chlaiginn—Skull bend; 'claigeann' is common in place-names, and is usually applied to a bare rounded knoll. When applied to a farm or field, it is said to mean the best arable land (New Guide to Islay, p. 42).

Allt coir a' chùndrain—I have failed to verify this name.

Meall a' ghrianain-Hill of the sunny knoll.

Beinn a' Chaisteil—Castle Hill; cf. Beinn a' Chaisteil, at the head of Glen Rosa, Arran.

Càrn nan aighean-Hinds' cairn.

An leathad cartach—'Cartach' may come from 'cairt,' bark of a tree, but in this particular connection it is, I think, more likely to come from 'cairt,' cleanse or scour; whence 'cairteadh,' muck. Thus the 'leathad cartach' would mean the 'scoury' hillside, i.e., liable to be scoured by water. 'Cairt' scour, is seen also in Glen Docharty, and Glendochart; cf. the rivers Cart.

Allt an eilein ghuirm—Burn of the green island; Meall nan sac, hill of burdens or loads.

Inchbae—G. I's-beith, Birch-haugh Allt na Bana-Mhorair—Lady's burn.

Gleann sgathaich—Doubtful; 'sgathach' means lopped branches, brushwood, from 'sgath,' lop. The 'a' is short, otherwise we may think of a derivative from 'sgath,' fear—'uncanny place.'

Ben Wyvis—G. Beinn Uais (but prosthetic 'f' seen in Cabar Fuais); High Hill; 'uais,' from the

root seen in 'uas-al,' high, noble; Gaulish ux-ellos; Gaulish 'x' becomes 's' in Gaelic, but in Welsh it becomes 'ch.' Thus 'ux-ellos' gives in Welsh 'uch-el,' high, whence Ochil, Oykel, Achilty. The height of Wyvis is perhaps best appreciated from the higher parts of Inverness and neighbourhood.

Bealach Collaidh—An ancient drove road to the west of Wyvis; hazel-gap or pass; an extension of 'coll,' the old form of 'call,' hazel, representing a primitive Coslacum. The forest of Colly, in Kincardine, appears in 1375, modern Cowie; cf. Kilcoy, and Duncow in Dumfriesshire.

URRAY.

Urray—Owra 1476, Urra 1479, Kingis Urray c. The New Stat. Acc. suggests 1560; G. Urrath. ùr-àth, new ford, from the tendency of the rapid Orrin, near which the church and churchyard are situated, to shift its fords. This, however, does not satisfy the phonetics either in respect of the quantity of the 'u' or the quality of the 'r.' The first syllable is rather the preposition 'air,' O. Ir. ar, air, Gaulish are-, meaning 'before,' and cognate with the English 'fore.' In Gael. compounds it appears as 'ur-' in 'ur-chair,' a shot (i.e., something cast forward), 'ur-sainn,' a doorpost (i.e., something standing forward), 'ear-ball' or 'ur-ball,' a tail. It is seen in such Gaulish names as Are-brignus ('brig,' hill) and Are-morica ('mor,' sea). The second part may possibly be 'ath,' a ford, which would give the not very satisfactory sense of 'projecting ford'; more probably it is 'rath,' a circular enclosure or fort, 'fore-fort,' or, 'fort on a projecting place.' For phonetics cf. urradh, person, security, = air + ráth (Macbain).

Brahan—Browen 1479, Bron 1487, Branmore 1526, Brain 1561; G. Brathainn, as if loc. of brath, a quern. W. brenan, handmill); "place of the quern" is the local tradition, which may be

correct.

Tollie—G. Tollaidh, from 'toll,' hole. There was a chapel and also a burying-ground at Tollie. Cf. Tollie, Ardross, and Tollie, Gairloch.

Jamestown-G. Baile Shiamais.

Bealach nan Còrr-Cranes' pass.

Moy—Half davach of Moy 1370, le Moye 1479, Moymore 1542; G. a' mhuaigh, locative case of magh, a plain. Moy Bridge is *Drochaid Mhuaigh*, and the ferry which existed before the bridge was *Port Mhuaigh*. (Moy, Inverness, is a' Mhoigh).

Ussie (loch and district)—Usuy 1463, Ouse 1476, Housy 1527, Lytill Usui and Mekill Usui 1583; G. ùsaidh; an obscure name, Pictish or pre-Pictish.

Balnain—G. Baile 'n fhàin, from 'fàn,' a low-lying place or gentle slope, not uncommon in placenames; cf. na fàna, the Fendom (Tain); am fàin Braonach (Aultbea), Forsinain (Sutherland).

Fairburn¹—The two Ferburnys 1476, Fairburneglis 1527, Eistir Farbrawne 1538, Kirkferbrune 1542, Farabren 1555, Avon Forbarin (Orrin River), Blaeu; G. Farabraoin, or simply Braoin; from 'far,' over, as in Cnoc Farrail, and braon, water, which in place-names is used to denote a wet spot, e.g. Brin, Daviot, G. Braoin; cf. Lochbroom.

¹ Local tradition connects the burning of the women of the Finn by Garry with the fort on Cnoc Farrail, and it is curious to find several old Gaelic poems on that subject, entitled "Losgadh Brugh Farbruin," the Burning of Fairburn Fort. A fragment of one is printed in "Reliquiæ Celtiquæ," I. 226. Another version with same title is printed in Campbell's "Leabhar na Feinne," p. 176.

Arcan—Arcoyn 1479, Arckyne 1561, Arcan 1584; from Old Gael. 'arc,' black; Welsh 'erch,' dusky. In a West Highland Fingalian tale, one of the characters is Arc dubh, where 'dubh' is a translation of 'arc.' Cf. Loch Arklet, in Stirling; Loch Arkaig, in Inverness-shire; and Arkendeith, in Black Isle.

Clachandhu-Black stones.

Achtabannock—G. Ach-da-bhannag, field of two cakes.

Aultgowrie—G. Allt-gobhraidh, Goat-burn. The regular Gaelic form would of course be Allt nan gobhar; but the formation seen here is not uncommon in Easter Ross; cf. Invergowrie, identified by Dr Reeves with "flumen Gobriat in Pictavia," Acta SS. Mart. II., p. 449.

Balloan—G. Bail' an lòin, town of the low damp place.

Teanafruich-Tigh 'n fhraoich, Heather-house.

Achnasoull—Auchansowle 1479, Auchnasoill 1538, Auchnasowle 1542—Barnfield.

Blackdyke—G. An Gàradh dubh, of which the English is a translation.

Clachuil—G. Clach-thuill, Hollowed stone. The name comes from a stone hollowed out as if for 'crocking' barley—'clach an eorna,' the barley stone—which may still be seen at the Inn of Clachuil. Cf. Clach-toll in Assynt.

Cornhill—G. Cnoc an airbh; cf. Cornhill in Strathcarron (Ardgay), formerly Knockinarrow.

Auchederson—G. Achd-eadarsan; it lies between the Gowrie burn and the Orrin, not far from their junction. The meaning is obviously 'the field between' (eadar), but the last syllable is puzzling. Perhaps with the extension of 'eadar' shown in Auchederson, we may compare 'tarsuinn,' from 'tar,' across, and 'ur-sainn,' from 'air,' before, in both of which the ending represents a primitive '-stan,' from root 'sta,' to stand.

Stronachro—Point of the fold or enclosure; on the opposite side of the Orrin is

Cnoc an dir-Gold hill.

Auchonachie—Ach Dhonnachaidh, Duncan's field. In the birch wood south east of it is Cnocan nam Brat, hillock of the mort-cloths, near a very small burying-ground, now disused and nameless.

Cabaan-Cadha bàn, white steep path.

Rheindown—Ruigh an dùin: Slope or stretch of Dun; adjacent to Dunmore.

Teandalloch—G. Tigh an dalach, House of the dale; cf. Ballindalloch.

Aultvaich-Byre-burn.

Aradie (in Glenorrin)—G. Aradaidh. It is at the junction with the Orrin of a stream flowing from a loch marked on the O.S.M. Loch Annraidh, but which is locally called Loch Aradaidh. The stream is also Allt Aradaidh. Aradie is thus a stream name, and we are safe in comparing it with Inversity (Inuerarethin 1250), in Forfar, now the name of a parish, but primarily the junction of the Arity streamlet with a small burn. There is also Arity Den, in Fife. The various streams Arity are probably to be connected with the Gaulish river Arar, of which Cæsar says that

its current is so extremely slow that the eye can hardly distinguish in which direction it flows. This again points to the root seen in the Welsh 'araf.' slow, still. Another Gaulish stream, apparently from same root, is the Arabo, and there is a personal name Arabus. The ending -ty is not uncommon on Pictish ground.

Dunmore-Great fort; there is a hill fort, of the

usual type.

Tarradale—Taruedal 1240, 1278; Constable of Taruedale 1278; Ouchterwaddale and Onachtervadale 1275-94; Taruedelle 1309, Tarridil 1372, Tarredill 1479; Norse 'tarfr-dalr,' bull-dale.

Balvatie—Bail' a' mhadaidh, Dog's or Wolf's town. Hughstown—from Hugh Baillie, son of a former proprietor; formerly 'Cnocan cruaidh.'

Hilton—Hiltoun 1456, Balnoknok and Hiltoun of Tarradaill 1586; G. Baile-'chnuic.

Gilchrist-Kylchristan 1569: 'Christ's Kirk.'

Balnagown -- Ballingovnie 1476, Balngoun 1479; Smith's town.

Blair—Balliblare 1475, Belblare 1479; G. Bail' a' bhlàir, town on the plain.

Carnaclasser—Cf. Kinkell Clairsair 1527; G. Càrn a' Chlàrsair, the Harper's cairn.¹

¹ The cairn is now gone, and its site matter of some uncertainty, but the oldest tradition available to me places it in the garden of the present school-house of Tarradale. The clarsair, according to the story, was slain by Iain Dubh Ghiuthais to prevent disclosure of a theft of mill-stones, of which he was unfortunate enough to be the spectator. But as this gentleman's father died about 1619 (Hist. of the Mackenzies), and we have seen the term 'clarsair' attached to Kinkell in 1527, it follows that, whoever killed the clarsair, if indeed he was killed, Black Fir John must be held innocent. Perhaps the origin of the name is, like the cairn, gone beyond recovery.

Fiddlefield-Recent and English.

Ardnagrask—Height of the crossings. 'Crasg' is usually applied to a crossing place in the hills; cf. Cnoc chroisg, Boath, Alness. Here, however, it is locally explained as from the old system, practised in Ardnagrask up to comparatively recent times, of cross rigs. On this system the arable land of the township was held in common, and allotments of rigs made at fixed periods in such a way that no two adjacent rigs fell to the same man, the idea being that so every man got his fair share of good and bad land. This is likely to be correct, and is favoured by the fact that in Ardnagrask 'crasg' is genitive plural, not singular as is usual elsewhere.

Broomhill—G. Cnoc a' bhealaidh, or An cnoc bealaidh.

Caplich—G. Caiplich; from 'capull,' horse, or mare—'place of the horses'; a name of frequent occurrence.

Croftnallan—G. Croit an àilein, croft of the green flat.

Balavullich—Bail' a' mhullaich, town of the summit.

Torris Trean—A pathetic attempt at G. torr a' phris draigheann, hillock of the thorn-bush.

Culach—The back place.

Highfield—G. Ciarnaig; a word of doubtful meaning, which may perhaps be compared with Achiarnaig (Aviemore),

Glaickerduack—G. Glaic an dubhaig, hollow of the small black burn; 'dubhag' is a fairly common burn name.

Chapeltown—G. Bail' an t-seipeil.

Dreim—The farm of Dreim (ridge) has swallowed up some small holdings such as Culblair, where some friends of Ewen Maclachlan's once lived, while modestly curtailing its own ancient name to a monosyllable. A reference to Blaeu's and Pont's maps shows it to be identical with Hilculdrum 1476, Kynculadrum 1479, Kilquhilladrum 1707. With the old forms may be compared Kincaldrum, in Inversity, Forfar; Kingoldrum, Forfar.

Balvraid—Ballibrahede 1476, Belbrade 1479, Esche (waterfall) of Balbrait 1527, Ballivraid 1648; G. Bail' a' bhraghaid, town of the upper part.

Tormuick—Swine's hill.

Febait—G. an thèith bhàite, drowned, or wet bog.

Balno—Am baile nodha, new-town.

Ord—Le Ord 1479; G. An t-Ord; Muir of Ord is Am Blàr Dubh. Near it are standing stones called 'na clachan seasaidh.'

Milton-G. Bail' a' mhuilinn.

Teanacriech—G. Tigh na crìche, march-house.

Corriehallie—G. Coire shaillidh, fat corry; noted for its grass; cf. Coire feòil, Contin. In Corriehallie Forest is Creag a' Bhainne, Milking-rock.

Droitham—Anglicised form of Drochaid riabhan, or Drochaid cheann a' riabhain, connected with

Canreayan—G. Ceann a' riabhain; 'riabhain' is a derivative from root of 'riabhach,' meaning

'dappled, speckled place.'

Lettoch—G. an Leithdach, i.e., leith dabhach, half davach. There are several Lettochs. Cf. Haddo, in Aberdeen, from Half-davach; Lettoch, Knockbain.

Teanalick—G. Tigh an t-sluic, bog-house; also given as Tigh-an-luig, house of the 'lag' or hollow.

Claisdarran—G. Clais an torrain, hollow of the hillock.

Tenafield-G. Tigh na fidhle, Fiddle-house.

Derrivorchie—G. Doire Mhurchaidh, Murdoch's copse.

Sron na saobhaidh-Point of the den.

Cnoc-ùdais—A hill at the entrance to Glen Orrin, with a large cairn on top, locally asserted to mark the grave of Judas! The ending -ais (open 'a') is that noted above in Kinnettes, and means 'place of.' The meaning of the root ùd- must be conjectural; but cf. Welsh 'ud,' howl, blast, which suggests 'place of blasts'—appropriate in point of sense.

Cuthaill Bheag and Cuthaill Mhòr. ? N. kúa-

fjall, cow-fell. Hills near Cnoc-udais.

Orrin River—G. Abhainn Orthainn, which would point to a primitive Orotonna or perhaps Orsonna. We may perhaps compare the Orrin with such names as the Fifeshire Ore, with which has been connected Ptolemy's Orrea, a town of the Vernicones; and with Or-obis, a river of Gallia

112 PLACE-NAMES OF ROSS AND CROMARTY.

Narbonensis; there was also a Gaulish highland tribe called the Orobii. The root syllable in all seems to be 'or,' which may or may not be the same as Latin 'or-ior,' start. The Orrin is notorious for shifting its channel during the sudden spates to which it is liable. The junction of the Orrin and the Conon is *Poll a' choire*, kettle-pool. Cf. Joyce II., 432.

URQUHART.

Urguhart — Utherchain 1275, Urguhard 1498, Wrchart (Blaeu); G. Urchadain, from the preposition 'air,' on, in front of, which in composition frequently becomes 'ur-'; and 'cardden,' a wood, brake; a word not found in Gaelic or Irish, but preserved in Welsh as above—Urquhart thus meaning 'wood-side.' The Pictish name Urquhart is closely paralleled by the Gaelic Kinkell (woodhead), which appears below as occurring in this parish. 'Cardden' is a frequent element in names of places on Pictish ground, especially in the compounds Kincardine passim (wood-head), and in Urquhart; cf. Glen-Urquhart, Inverness, Adamnan's Airchartdan; Glen-Urquhart in the parish of Cromarty (though this has been connected with the Urquharts of Cromarty), and the parish of Urquhart in Elgin. We have also Pluscarden in Elgin, and Carden-den in Fife.

The modern parish of Urquhart includes the old parish of Logie Wester (united about 1669); Logy 1498, Logy Westir 1569, Logwreid 1600. In 1238 it seems to appear as Longibride (Theiner's Vet. Mon.) and again in Baiamund's Roll we have Dunthard and Logynbrid, 1275. Logy, G. lagaidh, is from 'lag,' a hollow, with

the '-aidh' ending. It forms the south-west portion of the united parish, and the name still appears in Logieside, half-a-mile or so north-east of Highfield Home Farm.

In 1430 the King confirmed to Donald, Thane of Caldore (Cawdor in Nairnshire), the lands of Estirkynkelle and the mill of Alcok in the county of Ross. In 1476 the King united and incorporated into the one complete thanage of Caldor (unum et integrum thanagium de Caldor), having the liberties and privileges of a barony, certain lands in Nairn and Forres, as also the two Kinkells, Kindeis, Invermarky, Mulquhaich, and Drumvoourny in the county of Ross, all which he granted to his faithful William, Thane of Caldor. This explains the origin of Ferintosh, G. An Tòisigheachd, or an Tòis'eachd, 'The Thaneship,' from 'tòiseach,' the ancient Celtic dignitary ranking next to the 'mormaer,' who, in the language of feudalism, was translated into thane, while the mormaer became 'Comes,' or Earl. Ferintosh, 'land of the Toiseach,' is still the popular designation of the parish in English, as 'An Tòisigheachd' is in Gaelic. Of the places mentioned in the grant of 1476, the two Kinkells, Mulcaich, and Dunvorny are in Urquhart; Invermarky, now obsolete, was near Rosemarky. If there was a Kindeis in the Black Isle. I have failed to identify it, the only Kindeis known to me having been in Nigg, where it has now become obsolete, and whence it has been transferred to Kindeace in Kilmuir Easter.

Kinkell — Kynkell 1479, Kinkell Clarsair 1527, Kinkell Clarshac 1542, Kinkell Clairsheoch 1556; G. ceann na coille, wood-head. The similarity in meaning to the name Urquhart is worth noting. There are two Kinkells — Easter Kinkell and Wester or Bishop's Kinkell; and Kinkell Clarsair of the records is doubtless the wester one, which is nearer Muir of Ord, or Carn a' Chlarsair.

Mulchaich—Mulcach 1456, Mulquhaich 1476, Mulquhaisch 1507; G. Mul-caich; from 'mul,' rounded eminence; the '-caich,' or 'cathaich,' is doubtful.

Alcaig—Mill of Alcok 1430; "the Alcaikis with their pendicles, viz., Crostnahauin, and Bogboy, with the mill of Alcaik and the yare of Alcaik called Corrinagale," 1611; G. Alcaig; from Norse Alka-vík, auk's bay.

Bogboy is modern Bogbuie, yellow bog, two miles from Alcaig, beyond Easter Kinkell.

Crostnahauin, River-croft, is probably represented by the modern Teanahaun, a farm at the mouth of the Conon.

Corrinagale, from its description as a 'yare,' appears to be from Ir. 'cora,' or 'coradh,' a weir across a river; cf. the Irish Kincora and Tikincor, and, in Scotland, Achnacarry; Norsemens' Weir?

Dunvornie—Drumwarny 1456, Drumwerny 1458; Drumworny 1507; G. Dun-bhoirinidh; 'drum' and 'dun' frequently interchange, in some cases at least because there was both a drum or ridge, and a dun or fort, and this is the case with Dunvornie. The name seems to be from Ir. 'boireann,'

a rock, or a stony, rocky district—'Stony Ridge,' which would suit a locality where, as here, the rock frequently appears above the surface. In Ireland we have Rathborney, Knockanemorney,

and many other names of the same origin.

Findon—Fyndoun 1456, Mekle Findon 1574, Little Findon 1587; G. Fionndun, white fort. We have in 1608 "Baddrean and Teazet, pertinents of Mekle Findon." Baddrean, now Badrain, thorny copse; Teazet is a phonetic spelling of Tigh 'gheata, Gatehouse; it is now obsolete, but Knockgate is still part of Findon farm. Another pertinent of Findon, 1608, is Ballegyle, now Balgoil, Stranger's town.

The Querrel, near the shore, appears 1503;

obviously G. An Coireall, the quarry.

Culbokie—Culboky 1456 and 1542; Eistir and Westir Culboky 1563; G. Cuil-bhàicidh. The old form, retained in English, goes to prove that the original Gaelic was Cuil-bhòcaidh, the modern Gaelic showing the common change of 'o' to 'a.' This is confirmed by comparison with the less know Cuil-bhòcaidh in Strathcarron, parish of Kincardine. The second part of the compound appears to be from 'bòcan,' hobgoblin, Scottish bogie, the meaning being 'the haunted nook.' The name would, on this supposition, have been originally applied to the hollow near the ancient ruin, near the village, which is noted below, and which could hardly fail to have had uncanny associations.

Balgalkin — G. Bail' galcainn, from 'galc,' to thicken cloth, by a process akin to fulling—'Fuller-town.'

Leanaig — G. Lìanaig, diminutive of 'llana,' a meadow, swampy plain. This is a case of a feminine diminutive being formed from a masculine noun.

Cornton—G. Bail' an loch, Loch-town. West of it is

Cononbrae—G. Bog domhain, deep bog.

Ryefield-G. Ach an t-seagail.

Drummonreach—Speckled ridge.

Teandore—House of the grove; it was once a drinking place, but the name has no sinister implication.

Balnabeen—G. Bail' na binn; locally explained as Town of judgment, which is doubtless correct, seeing that near it is

Gallows Hill-G. Cnoc a' chrochaidh. Also

Crochair—G. Crochar, place of hanging; from 'croch,' gallows, modern 'croich.'

Teanagairn, House of the cairn, and Glascairn, G. Clais 'chàirn, are so called from the remarkable ruin in the wood about a quarter of a mile south of the west end of Culbokie. In Gaelic it is called Caisteal Cuil-bhàicidh, and also Caisteal Bhàicidh. It is circular, with two concentric walls, the inner of stone, and is surrounded by a ditch, now partly filled up. Some bones were found there about forty years ago, in the course

of removing stones for dykes, since when it has remained untouched. Close by it is a small loch.

Duncanston—A quite modern name—its eponymus is still with us—the Gaelic of which is Bog a' mhiodair. Local tradition says that the place was so named from the loss of a mitre there by the Bishop of Ross as he was going from his residence of Castle Craig to Chanonry. But it is much more likely to come from 'miodar,' pasture ground, or, possibly, 'miodar,' a round vessel of wood.

Greenleonachs—G. Lìanagan a' Chuil-bhàicidh, wet meadows of Culbokie.

Baluachrach—G. Bail' uachdarach, Upper town.

Balmenach-G. Bail' meadhonach, Mid-town.

Baliachrach—G. Bail' iochdarach, Lower town.

Balachladaich-Shore town.

Badenerb-Roe-clump.

Tore-G. Torr, rounded hill.

Crask of Findon—Crasg, a crossing place. It includes Boggiewell, G. Bog an fhuail, palus urinae.

Balreillan—'Rèidhlean,' a green, or level plain; a derivative of 'rèidh,' level. Some graves were found in the neighbourhood.

Loch Sheriff-G. Loch an t-Siorra.

Bracklach.—G. Breaclach, spotted place; cf. 'garbh-lach,' rough place.

Knockandultaig — G. Cnoc an dialtaig, bat's hillock.

Balloan—G. Bail' an lòin; town of the low, damp meadow.

Coulnagour-Goats' nook.

Balavil—G. Bail' a' bhile, town on the brae-edge.

Cocked-Hat Wood—A small plantation, so named by the late Sir James Mackenzie.

Mossend-G. Ceann a' mhonaidh.

Sunny Brae—A euphemistic rendering of G. 'am braighead mosach,' nasty upland.

Cnoc na fanaig—G. Cnoc na' feannag; probably from 'feannag,' a 'lazy-bed,' but of course 'feannag,' a hoodie-crow, is quite possible.

Cnoc an araid, a mile or more west of Culbokie, most likely from 'anart,' linen, which in E. Ross becomes 'arad.'

Logieside, at the west end of the parish, preserves the old name of Logy.

Dugaraidh, on Ord. Sur. map Dungary, near the border of Urray—Dubh-garaidh, black den or thicket; the lengthening of 'dubh' is owing to the stress of the accent; cf. Dùloch and dùlan, also, Dougrie in Arran.

Balvaird—Bail' a bhàird, Bard's town. Or it may be from 'bàrd,' a meadow, paddock; in Badenoch still used in the sense of 'meadow' in common speech.

Tigh na h-innse — Meadow-house—near Alcaig Ferry.

Cnoc 'chòis-Hill of the recess.

RESOLIS.

Resolis—G. Ruigh-sholuis, slope of light, or bright In 1662 the Commissioners for the slope. plantation of Kirks united the parishes of Cullicudden and Kirkmichaell into one parish church, to be called the Parish Church of Kirkmichael, and to be built at Reisolace. site of the parish church has not been shifted since, it is clear that the name Resolis originally applied only to that slope on which the church now stands, a spot with a bright south-easterly The New Stat. Acc., written by Rev. exposure. Donald Sage in 1836, records that Resolis rather than Kirkmichael was then the name in popular usage. It has now practically become the official designation also.

Cullicudden included the western portion of the united parish. In addition to the early mention of it noted below, it appears as Cultudyn in 1275 among the churches taxed by the Holy See for relief of the Holy Land. The church was dedicated to St Martin of Tours, and the name of the parish in Gaelic was regularly Sgire Mhartuinn. Hence such names as Kilmartin (where the old church of Cullicudden stood, with its burying-ground), Achmartin, St Martins. In

1641 Charles I. granted to Inverness the fair of 10th November, "quhilk was haldin of auld at Sanct Martenis Kirk in Ardmannoche now lyand waist."

Kirkmichael is the eastern portion of the united parish. The church was known in Gaelic as Cill Mhìcheil, and the parish itself as Sgire Mhìcheil. The site of the church was at the east end of the parish, close to the firth; and Hugh Miller, in his "Scenes and Legends," gives a wild legend bearing on its churchyard. The same legend is current with regard to the churchyards of Dalarossie and of Petty, in Inverness-shire.

Culbo — Eistir Culbo 1557, Eistir and Wastir Culboll 1560; G. Cùrabol; from Norse 'kúla,' a ball or knob, and 'bol,' a farm-stead. Kula is applied in place-names to a rounded hill; cf. de Kool o' Fladabister in Shetland (Jacobsen). Gaelic 'r' is due to dissimilation.

Balblair—Belblair 1551, Eistir Belblair 1557; G. Bail' a bhlàir, town of the plain.

Kinbeachy—Kynbarch 1561-66, Kinbeachie 1565-71; G. Cinn a' bheathchaidh, head of the birch wood (beitheach). Cf. Kinveachy, Aviemore. It is to be taken in connection with

Birkis 1551; G. a Bheithearnaich, still known as 'The Birks'; beith-ar-n-aich; for the formation cf. Muc-ar-n-aich, from 'muc,' pig; preas-ar-n-ach, from 'preas,' bush; etc.

Drumcudden—Drumcudyn 1528 and 1546; Drumcudden 1458; G. Druimchudainn, also

Cullicudden—Culicuden 1227; G. Cùil a' chudainn, or, as a variant, according to the New. Stat. Acc., 'Coull a Chuddegin.' The N.S.A. makes it "the Cuddie Creek—that species of fish being formerly, though not now, caught in great abundance in a small creek on the shore of Cullicudden, and a little to the west of the old church." G. 'cudainn,' or 'cudaig,' a cuddy.

Braelangwell—Braelangwell 1577; a hybrid; G. 'bràigh,' an up-land, and Norse 'langvöllr,' longfield. There is Langwell in Strathcarron; also

Langwell, Oykell.

Balliskilly—Bowskaly 1551, Ballaiskaillie 1580;
G. Baile sgèulaidh, story-town, or town of the story-teller.

Brae—Brey 1533; town of Braire c. 1560; 'braigh,' up-land.

Woodhead—The Wodheid c. 1560; near it is am Bàrd Gobhlach, the forked meadow.

Castle Craig—Craighouse c. 1560; G. Tigh na creige.

Tighninnich—Tawninich (Blaeu), east of Balblair; G. Tigh 'n àonaich, town of the market; there was a market at Jemimaville until recent times.

Badgrinan-Copse of the sunny hillock.

Chapelton-G. Bail' an t-seipeil.

Kirkton:

Drumdyre—G. Druim(a)doighr; doubtful; Daighre was an Irish personal name; MacIruanaidh ua Daighre occurs in the Four Masters; but it does not seem to occur in Scotland.

Bruichglass—Green brae.

Poyntzfield of old Ardoch, the high place.

Ballicherry—G. Bail' a' cheathraimh, town of the quarter (davach).

Cavin-Smooth pass.

Toberchurn-Well of the cairn.

Capernich—G. Ceaparnaich, or 'a' Cheaparnaich,' an extension of 'ceap,' a block, whence 'ceapach,' tillage plot; cf. for formation 'a' Bheithearnaich' above.

Fleucherries—G. Fliuchairidh, the wet place; a locative of 'fliuch-ar-adh,' from 'fliuch,' wet. The ''s' is the English plural, as in Geanies, Pitnellies, &c.

Jamimaville: a modern name.

Am Bàrd Loisgte—The burnt meadow, near St Martins.

Burnside-G. Tigh an daimh, ox-house.

Camperdown—G. form not found; named after the battle of 1797.

Obsolete are :-

Rostabrichty, situated, according to Blaeu's map, a little to the north-west of Braelangwell; later Rosabrighty, 1740.

Auchnintyne 1580, a pendicle of 'Ballaskaillie.'

Wester Ballano 1580, mentioned in connection with the same.

Milltoun (Blaeu), on the 'burn of Milltoun,' apparently now Allt Dubhach (O.S.M.)

CROMARTY.

Cromarty—Crumbathyn 1263, Crumbauchtyn 1264, Crumbhartyn 1296, Crombathie 1349, Cromady and Crombathie 1349-1370, Cromardy 1398, Cromaty and Crumbaty 1479. G. Cromba'. From an inspection of the old forms two things are clear -first, that the modern English form, Cromarty, is the descendant and representative of the ancient Crumbauchtyn (with accent on first syllable); and, secondly, that the second 'r' of Cromarty is not radical, but was developed at an early stage through sympathy with the 'r' of the first syllable; cf. Eng. bride-groom, from A.S. brid-guma, literally 'bride-man.' Further, these forms, as well as other considerations, negative the derivation Crom-bàgh, bent bay. The base is doubtless crom, bent; the question is whether we are to regard the b of Cromba' as radical or as developed. Developed b after m is seen in lombar, from lom; Ir. crompán, a sea inlet, from crom; and in the common Crombie applied to bent streams and to places at a bend, e.g., Crombie in Fife; also Dalcrombie, G. Dul-chrombaidh, a place on a bend of

¹ Hugh Miller (Scenes and Legends," p. 49), mentions an ancient custom seal or cocket, supposed to belong to the reign of Robert II., and then in the Inverness Museum, bearing the legend 'Crombhte.'

L. Ruthven, Inverness. On this theory we have (1) crom as base, (2) developed b, (3) terminations -ach, place of, and -dan or -tan, diminutive, all meaning Little place of the bend; cf. Loch Saileach in Ireland, called by the Four Masters Loch Sailcheadáin, also Ardochdainn, Lochcarron. On the other theory it would be possible to suggest crom-bath, with extension, bath being an O. Ir. word glossed sàile and muir, sea.

Cromarty Firth-G. Caolas Chromba'.

Navity—Navitie 1578; G. Neamhaididh. The lands of Navity formed the endowment of a chapel in the Cathedral of Fortrose. Hence from 'neimhidh,' church-land; Gaul. 'nemeton.' There is another Nevity in Fife; Nevody 1477, Navety 1531, which was also church-land.

Davidston—Dauidstoun 1529 and 1578; G. Baile Dbà' idh.

Williamstoun appears on Pont's map east and north of Davidston.

Peddieston—Peddistoun 1578; the proper name Peddie occurs frequently in the session records.

Farness—Farnes 1576, Eistir Farnes and Litill Farness 1578; G. Fearnais, place of alders; from 'fearn,' with termination '-ais,' for which see Kinnettes in Fodderty. For the meaning cf. Allerton. Cf. Glenferness, near Forres.

Udale—Vddall 1578; G. Uadal, from Norse 'y-dalr, yew-dale.

¹ Joyce, Irish Names of Places II., 36.

The Souters—"Craiges callit the Sowteris" appears in an Act of Par., 1593; G. na Sùdraichean. Various theories have been offered in explanation of the name, the favourite being 'sutor,' a shoemaker. The Gaelic form favours a derivation from sùdaire, a tanner, which gives rise to many names in Ireland. Na Sùdraichean would thus mean the place of tanners, or the tanneries. "The Souter" is a hill in Strathglass, G. an t-ùtar, Mullach an ùtair, and there is Souter Head between Aberdeen and Cove.

Banans—The Gaelic is not forthcoming, but it is probably an English plural of 'beannan,' a hillock.

Ardevall-Height of the township.

"Castlehill of Cromarty, called the Mothill of the same," 1599.

Glen-Urquhart is supposed to have been so named by or from the Urquharts of Cromarty; but cf. the parish of Urquhart.

Rosefarm, originally Greenhill; so called after Mr

Rose of Tarlogie.

Easter Ardmeanach, on the summit of the ridge, retains the old official name of the Black Isle—Mid-height.

English names for which no Gaelic has been found are:—Newton, Neilston, Allerton, Woodside, Muirtown, Whitebog, Lambton, Blackstand, Colony, Gallow hill.

Obsolete is

Arnoche 1644, 'place of sloes.'

Chaplainry of St Regule 1561 is located by Hugh Miller, as also the Chapel of St Bennet and St Duthus Well. He also mentions a curious spring called Sludach.

ROSEMARKIE.

Rosemarkie — Rosmarkensis Episcopus c. 1228; Rosmarky 1510. G. Ros-maircnidh or Rosmarcanaidh; also Ros-mharcanaidh; in Book of Clanranald Ros-mhaircni. Invermarky 1476 Reg. Mag. Sig. proves that we are dealing with a stream name; cf. Marknie Burn flowing into L. Killin, Whitebridge. Marchaidh, or by regressive assimilation Maircnidh, is based on marc, horse, and might well be the old genitive of marcnach, place of horses; for formation cf. Muc-an-ach, place of swine; Clach-an-ach, place of stones. Here, however, it is better regarded as showing the -ie ending so common in stream names, e.g., Feshie, Mashie, Tromie, representing an old -ios. Ros may mean (1) cape, point; (2) wood, but as Rosemarkie is situated at the base of Fortrose point, the whole name means Point of the horseburn rather than wood of the same.1

Fortrose—Forterose 1455. G. a' Chananaich, the Chanonry, lit. Place of Canons, which has eclipsed the true Gaelic form of Fortrose just as that of Tain is eclipsed by Baile Dhubhthaich. The

¹ Dr Reeves (Culdees p. 45) quotes the Martyrology of Tamlacht—
"16 March: Curitan epscoip ocus abb Ruis mic bairend," and amends to
Rosmbaircend, yielding "Curitan bishop and abbot of Rosmarky." The
Martyrology of Donegal has Curitan of Rosmeinn.

strong accent on the first syllable of Fortrose shows Fort to be prepositional or adjectival; probably it is foter, a comparative of fo, under. The second part may be ros, promontory; and the name may have been given to a part of the promontory in contradistinction to Rosemarky.

Balmungie—"The lands of Balmongie with the mill of Rosmarky" 1567. G. Baile-Mhungaidh, possibly Mungo's stead, but more probably from mong, mongach, a plant name; mongach measca glosses "simprionica," and is rendered mugwort by O'Reilly; mong mhear is explained as hemlock.

Platcock—"Platcok within the bounds of the college of the Chanonry" 1615; an obscure name of which the Gaelic form cannot be recovered. Plotcok appears in Kyle, and near Beauly is Platchaig, G. Plat-chathaig, Jackdaw Flat. On the West Coast Platch is fairly common.

Eathie—Ethie 1593; G. àthaidh; a stream name, applying here primarily to the Eathie Burn; cf. Inversithie, Tain; àthaidh represents a primitive Celtic ātia or ātios, in root identical with àth, a ford. The name, like other stream names in -ie, is doubtless Pictish.

Learnie—Larny 1576; G. Leatharnaidh, locative of leatharnach, from lethoir, side, meaning 'place on the side of the slope.' Lernock, Stirling, may be regarded as an accusative, Leatharnach, cf. Dornie as against Dornoch and Dornock. Near

Inverness is a farm Castle Heather, formerly Castle Leather. *i.e.*, lethoir, Lordship of Leffare, 1460.

Kincurdy—Kincowrdrie 1591; chapel of Kincurdie 1615 and 1641; G. Cinn-chùrdaidh. With it goes Cnoc-gille-chùrdaidh, Avoch, Englished Hurdyhill, and probably Kincurdy on Speyside, G. Cinn-chaordaidh, where the difference in vowel sound may be dialectic. This very difficult word might be compared with Cùrr in Duthil, G. cùrr, corner or pit, Welsh cwr, corner, but for the fact that the formation Cnoc-gille-chùrdaidh strongly suggests some proper name.

Raddery—Ratherie and Wester Ratherie 1576;
G. Radharaidh from radhar 'an arable field not in tillage' (H.S.D.), pasture ground, with -ach suffix, giving radharach, place of pasture, old locative radharaigh. In Perthshire we have "na radharaichean,' the places of pasture. 'Daimh mhòr Radharaidh,' the big oxen of Raddery, is part of a local saw, which may, however, be really aimed at the people of Raddery.

Broomhill-'The Inche and Bromehill,' 1576.

Ardmeanach—Mid-height, *i.e.*, between the Cromarty and Moray Firths; interesting as retaining the old official designation of the Black Isle.

Boggiewell—G. Bog an fhuarain; there is a fine spring just below the farmhouse.

Corslet—Probably Crois-leathad, cross-slope; it is by the road just above Rosemarkie, and may commemorate the site of one of the sculptured crosses. Flowerburn—No Gaelic has been found for this modern name, but *Kinnock* of Blaeu and records appears to be now Flowerburn Mains.

No Gaelic has been found for Hillock, Feddenhill, The Gamrock, Berryhill, Ryeflat, Muiryden, Weston, Claypots; while Pettyslanis or Petslaw of the records is obsolete; its latest form is Piddslaw, and it seems to have been near Petconnoquhy, now Rosehaugh.

AVOCH.

Avoch—Baronia de Auach 1328; Auauch 1338 (Reg. Mor.); Alvach 1493; Awoch 1558; G. Obh'ch (for Abhach with change of α to o), from O. Ir. ab, later abh, a river, with -ach suffix: River-place. Cf. Loch Awe, Gael. Loch Obha. described by Adamnan as "stagnum fluminis Abae," the loch of the river Aba. The stream on which Avoch stands is called in its upper reaches the Gooseburn, G. Allt nan geadh, and appears in 1676 as "the Goossburn" in connection with "the Goosswell of Killeane."

Rosehaugh—A name imposed by Sir George Mackenzie towards the end of the 17th century. The old name was Petconachy 1456, Petquhonochty 1458; Pettenochy 1526; Petconnoquhy 1527 (with a mill), i.e., Pit Dhonnachaidh, Duncan's stead. The spot where the gardens of Rosehaugh house now stand is still known as Pàirc an Leothaid. Hill-side Park.

Castleton—Castletoun 1456; G. Bail' a' Chaisteil, from Ormond Castle hard by. The ruins of this once great and important seat may still be seen on Ormond Hill, also known as Ladyhill, from the fact that there was a chapel on or near it dedicated to the Virgin Mary (Reg. Sec. Sig. 1528).

The Castle of Ormond appears to have belonged to the De Moravia or Moray family from thirteenth century times, but there is little mention of it in records subsequent to the middle of the fourteenth. Frequent mention, however, is found of the Moot-hill (mons) of Ormond, in connection with the titles of Earl, Marquis, and Duke of Ormond.

Muiralehouse—Muirailhouse 1611 explains itself. Halloch—G. ? (S)halach; doubtful.

Lochala—G. Loch-àla, an obscure name, but cf. Welsh 'alaw,' water-lily.

Bennetsfield — Bennatfeld 1456; Bennatisfelde 1458; Bannathfield 1527; Bannagefield 1541; Bennetisfield 1548; G. Baile Bhenneit, Town of Bennet, i.e., St Benedict. Near it is Clach Bhenneit, Bennet's stone, immediately below which is the holy well called Tobar Chragag, well of the little rock, still frequented on the first Sabbath of May.

Ballone—G. Bail an lòin, town of the wet meadow. Corrachie—G. Corrachaidh, from corrach, steep.

Arcandeith — Arkyndwycht 1586; Auchindeuch 1611; Arcanduth 1641; G. Arcan-duibh, Black Arcan; cf. Arcan, Urray. Here 'duibh' is obviously a translation of Arcan, the black place. On the place are the ruins of a small fortalice, whence the local explanation, airc-Eoin-dhuibh, Black John's ark, or fortress. A Highland reaver, Black John has been evolved to lend colour to this piece of popular etymology, but the phonetics do not suit.

Newton-? Newton 1456; G. am baile nodha.

Insch—The Inch 1576; G. an i's, the meadow (innis).

Rhives—G. given as (1) na Ruighean, the slopes; (2) (ann an) Ruigheas. The latter may be a Gaelic pronunciation of the English form. Rhives in Kilmuir is 'na Ruigheannan;' Rhives, Golspie, na Ruigheach.

Coulnagour-G. Cùil nan gobhar, goats' nook.

Killen—Kyllayn circ. 1338, Killan 1456; Killane 1524; G. Cill-Annaidh or Cill-Fhannaidh. The Gaelic form puts Cill-fhinn, White-church, or Church of St Fionn out of the question, and there seems to be no saint whose name will suit the dedication. St Anne, which would suit the phonetics, is hardly to be thought of on Celtic ground.

Near Killen is Cnoc-an-teampuill, Temple-hill.

Auchterflow — Ochtercloy 1456, Achtirflo 1560, Ochtercloy 1568; G. Uachdar-chlò. Clò is glossed by O'Mulconry 'gaoth,' wind. In the Psalms we have 'clò codail,' 'vapour' of sleep. The word appears to be obsolete in spoken Gaelic, but 'windy upland' gives good sense.

Buntàta proinnt' is bainne leo Biadh bodaich Uachdar-chlò!

Pookandraw—G. bog an t-strath, Strath-bog, in the Strath of Auchterflow.

Blairfoid (really pron. Blairwhyte) — Blairfoyde 1627; G. Blàr-choighde, Moor of Coit, with which may be compared Erchite, Dores, G. Airchoighd.' This spelling represents the Gaelic pronunciation of this doubtless Pictish name, which may, perhaps, be compared with Teutonic hag, hedge.

Shawpark—G. Pàirc an t-sèadh; doubtful.

Ordhill—G. Cnoc an ùird.

Templand—Tempilland 1586; no Gaelic found.

Geddeston—G. Baile na' geadas; ? Town of the tufty heads.

Pitfuir—Pethfouyr circ. 1338, Petfure 1456; Petfuyr, with its mill called Denemylne, 1526; G. Pit-fhùir, Pasture-stead, a Pictish name; cf. Dochfou: Balfour, Pitfure (Rogart), Inchfuir, and Polin. The mill is now called the Mill of Den.

Lochlaichley—G. Loch Ligh, spate-loch; cf. Loch Ligh in Contin. Achalee appears in 1458.

Bog of Shannon—Boigschangie 1586; G. Bog na' seannan, ? seann àthan, bog of the old fords.

No Gaelic has been found for the following:—Crosshill, Tourie-lum, Gracefield, Knockmuir, Coldhome, Limekilns.

KNOCKBAIN.

- Knockbain—G. An Cnoc-ban, white-hill, is now the name of the joint parishes of Kilmuir Wester and Suddy (united 1756).
- Kilmuir—Kilmowir 1561; G. Cill Mhoire, Mary's Church. The old church stands near the seashore. The graveyard contains many stones of considerable antiquity, with late Celtic carving similar to that seen on the stones in Killianan at Abriachan and at Glenconvinth Chapel.
- Suddy—Sudy 1227; Suthy 1476. G. Suidhe (bheag is Suidhe mhòr), Seat; the absence of the article in Gaelic is noteworthy.
- Kessock Ferry—Land and ferry of Estir Kessok 1437. G. Aiseig Cheiseig, generally connected with St Kessock; the Gaelic use, however, shows no sign of Kessock being regarded here as a personal name.
- Bellfield includes what is known in Gaelic as Ceiseig uachdarach, Upper Kessock; also partly covers the old Do'ach Cheiseig, Davach of Kessock. Near the firth is Tigh a' mhuilinn, Mill-house.
- Redfield—G. an raon dearg. Broomhill, G. an cnoc bealaidh, is now part of it.
- Arpafeelie—G. Arpa-philidh, also Arpa-philich, an obscure name. The first part may be 'alp,' an

eminence. In it is included Glaickmore, G. a' ghlaic mhòr, the big hollow.

Cotterton-G. Achadh nan coitear.

Allanbank—G. an Réim, 'the course'; O. Ir. réim Near it is *Quarryfield*, G. Tigh an rothaid, Road-house.

Teablair—G. Tigh a' bhlàir, House of the moor. Near it is *Teawig*, G. Tigh a' bhuic, Buckhouse.

Teandore—G. Tigh an todhair, Bleaching-house. There is another near Drynie.

Allangrange —Allangrange 1574. G. Alan (no article); a Pictish name for which v. Alness. Part of it is Bog Alain, the Bog of Allan.

Allanglack-G. Alan nan clach, Stony Allan.

Allanrich—G. Alan an fhraoich, Heathery Allan.

Whitegate—G. An geat ban—modern name.

Belmaduthy — Balmaduthy 1456, Bowmalduthy 1538; G. Baile mac Duibh, Stead of Duff's sons; cf. Pitmaduthy. This disposes of the idea that the old Church of Suddy was dedicated to St Duthac of Tain, if, as the Editor of the Orig. Paroch. states, "the sole ground for conjecturing this is the local name Belmaduthy, interchanged in old writs of Tain with Balleguith or Bailedhuich."

Balnakyle—G. Baile na coille, Wood-town.

Balnaguie—G. Baile na gaoith, Windy town; cf. Ardgay, without the article—an older formation.

¹ Balleguith stands rather for Balkeith, q.v.

Muirends or Muirtown—? Merane 1456; Muren 1458; Meran 1478; G. Mòrdun, Great Fort; the strong accent on mòr has shortened dùn to dun; cf. Findon, G. Fionndun. There is a stone circle in a wood in this place.

Roskhill-G. An Roisgeil.

Belton-G. not known.

Shantullich-G. An t-seann tulaich, Old-hillock.

Braevil—G. Brèigh a' bhaile, Upland of the stead.

Drumderfit — Drumdafurde 1456; Drumdervate 1539; Drumdarwecht 1564; G. Druim(a)diar. Locally explained as "ridge of tears." Its former name was Druim dubh, but it became the scene of a battle so sanguinary that of the beaten party only one survived. Hence it was said "Bu druim dubh an dé thu, ach 's druima diar an diugh," Black ridge wert thou yesterday, but ridge of tears to-day. The legend as to the change of name is significant in view of the double form in Gaelic and English. The probability is that we are dealing with a word of Pictish origin, of which the Gaelic speakers took the part that seemed to them intelligible, dropping the rest which appears in English as -fit, and in the records as -vate, etc.

Drynie—Dryne 1586; G. Droighnidh (no article), place of thorns. Above it is *Creagaidh thom*, little rock of hillocks or humps. Drynie includes

¹ With this may be compared the legend given in the Book of Deer as to the origin of the name Deer: "tángator déara drostán arscartháin fri collumcille; rolaboir columcille, bedéar ánim óhúnn ímaic"; Drostan's tears came on parting with Columcille; Columcille said: "Be Dear its name from hence forth."

Ceann an achaidh, head of the cultivated field; Bail' a' bhlàir, Muirtown; Srath fhliuchaidh, strath of wetness; Tigh an t-sluic, house of the pit; An Lainnsear, Englished Lancer, a doubtful word perhaps, based on lainn, an enclosure.

Yairhead—G. a' cheir-éud, on Munlochy bay; the G. form, if it is not the English form taken over,

is beyond me.

Slagaharn—G. Slac a' chàrn, Hollow or Slack of the cairn. Near it is Muileann an t-sàil, Salt-water mill, once a tidal mill.

Drumsmittal—G. Druima-smiotail, probably by dissimilation for Druim-spiteil, ridge of the Spital, or hostelry. The Spittal wood is well to the west.

On the ridge are:—An Carn Glas, the grey cairn; also Am Blàr Liath, the hoary moor, with many tumuli.

Isteane—G. I's-dian; 'i's' is the reduced form of innis, haugh; 'dian' from the lie of the land cannot mean 'steep'; it must, therefore, mean 'sheltered.'

Coldwells-G. am Bealaidh, the broom.

Charleston—G. baile Thearlaich, after Sir Charles Mackenzie of Kilcoy. The first house here was built 1812.

Craigbreck—G. a' chreag bhreac, the dappled rock. Glaickarduich—G. a' ghlaic, the hollow; also Glaic ar dubhaig, hollow of the little black stream or place, ar being a corruption of an, the article. Cf. Glaic an dubhaig in Urray.

Croftnacreich—G. Creit nan Crioch, boundary croft.

Pitlundie—Petlundy 1456; G. Pit-lunndaidh, the stead of Lundy. Lundy, G. Lunndaidh, adjoins, and is very marshy. Also Loch Lundy, an ugly, dark loch, reputed of great depth, and the haunt of a 'tairbh uisge,' water bull, whose herd may be heard in winter bellowing beneath the ice. For meaning v. Maoil Lunndaidh, Contin.

Sligo—Slego 1579. G. Sligeach, (the) shelly place. It is on the south shore of Munlochy Bay.

Bayfield, formerly Creit Seocaidh, Jockey's croft.

Craigiehow—G. creag a' chobh, rock of the cave.

Cobh is doubtless to be compared with the Ir.

diminutive cabhán, a hollow, Welsh cau, Lat. cavea.

In this cave lie the Feinn, awaiting the blowing of
the horn which is to rouse them from their sleep.

It is, or was, believed to extend to Loch Lundy.

A dropping well at the mouth of the cave was
resorted to until quite recently to cure deafness.

"Ged is mòr Creag a' Chobh, is beag a feum";
though big is Craigiehow, small is its use.

Arrie-G. an airigh, the shieling, on the top of

Craigiehow.

Tigh na h-irich, locally connected with 'fireach,' a hill, or steep declivity, which suits the place;

but this would require tigh an fhirich,

Teandore—G. Tigh an todhair, Bleaching-house.

Near it is an Raoid'as, an obscure name. Also

Creit a' chlobha, Tongs-croft; but perhaps clobha

(N. klofi) is here used in its primary meaning of

'fork,'

- Paulfield—G. am Bard, the meadow.
- Tullich—G. An Tulaich, the hillock.
- Munlochy—Munlochy 1328, Mullochie 1605; G. Poll-lochaidh. Both the English and the Gaelic forms are corruptions of Bun-lochaidh, root or inner end of the loch, *i.e.*, Munlochy Bay, which in Gaelic is Ob Poll-lochaidh.
- Hurdyhill—G. Cnoc-gille-chùrdaidh, cf. Kincurdy. This hillock is famous for fairies, and possesses a holy well once in great vogue and still visited.
- James Temple—G. Cnoc-Seumas-Chaisteil, as if 'Hill of James of the Castle.' There is on it what may be the remains of a prehistoric fort.
- Ord Hill—G. Cnoc an Uird, with remains of a large fort, with extensive vitrifaction.
- Blar na Còi—G. Blàr na Cùinge, Field of the yoke, with tradition of a battle in which, as at Luncarty, the event was decided by a plough-yoke.

KILLEARNAN.

Killearnan—Kilernane 1561; G. Cill-iùrnain; there is also Carn-iùrnain in this parish. In Kildonan, Sutherland, is another Killearnan, the Gaelic form of which is exactly the same. Iurnan is, of course, the name of the saint who founded the 'cill,' or to whom it was dedicated. Ernan, St Columba's nephew, does not suit the Gaelic phonetics, but we find exactly what we want in Iturnan, of whom the Chronicle of the Scots records, under date 665, 'Iturnan et Corinda apud Pictones defuncti sunt.' A fragment of Tighernac's Annals reads— '668 Itharnan et Corindu apud Pictores defuincti sunt.' The name of Iturnan, who died among the Picts circ. 665, will, with the regular aspiration of intervocalic t, become I(th)urnan.

Carn-iurnain, Iurnan's cairn, suggests the possibility of the saint having been buried there. Local tradition, as recorded in the new Stat. Acc., connects the name with Irenan, a supposed 'Danish prince.'

Redcastle—G. an Caisteal ruadh. It is now agreed that the modern Redcastle represents the ancient castle of Edirdovar, founded by William the Lion in 1179. Edirdovar is from eadar, between, and O.G. dobur, water, between the waters, from

¹ Or. Par. Scot. II. 2, Killearnan.

its position between the Beauly and Cromarty Firths.

Kilcoy—Culcolly 1294 and 1456, Culcowy 1479 and 1511; G. Cul-challaidh. Cul is perhaps cùil, nook, rather than cùl, back; callaidh is to be compared with Bealach Collaidh, between Wyvis and Inchbae, both being based on coll, Welsh and O.I. for hazel, with -ach suffix, representing a primitive Coslacon. Kilcoy thus means nook (possibly back) of the hazel wood. 'The wood (bosco) of Culcolly' appears in record in 1294.

Drynie Park—Drynys 1579; G. Pairce Dhroighnidh, park of the thorn-place.

Muckernich—G. a' Mhucarnaich, the swine-place, common.

Tore—G. an Todhar, the bleaching spot; cf. Balintore; at Tore is Cnoc-an-acrais, Hunger-hill, where a market used to be held called Féill Cnoc-an-acrais.

Croftcrunie—G. Creit a' Chrùnaidh; can hardly mean Crowner's croft, though such appears on record somewhere between this and Avoch; perhaps a Pictish word based on root seen in W. crwn, round, Ir. crón, a circular hollow. What appears to be the article a' may be only the common 'sporadic vowel,' as in Cill(e) Mhoire.

Drumnamarg—Drumnamarg 1456, Drumnamergy 1458, Drumnamarge 1511; G. Druim-nam-marg, merk-ridge, or ridge of the merk-lands.

Teanahuig—G. Tigh na h-ùige, House of the nook, a term often applied on the West Coast to a small inn or shebeen. Ryefield—G. Ach an t-seagail.

Colington—G. Baile Chailein, after Sir Colin Mackenzie.

Whitewells—G. am Fuaran bàn, includes the small farm of Allt-an-digeadair, Dyker's burn.

Spittal—G. Spiteil, from hospital, a place of entertainment.

Garguston—Gargastoun 1456; G. Baile-ghargaidh. The form Gargastoun points to a personal name, or rather nickname, garg, fierce; garg, however, seems to occur in genuine place-names; cf. Lùb a' ghargain in Contin.

Blairdow-G. am Blar dubh, the black moor.

Milton-G. Bail a' mhuilinn.

Fettes—Called after Sir William Fettes; includes An Clàran, the little flat; Am Baile Nodha, Newtown; A' Cheapaich, the tillage plot; Burntown, Bunchairn, Barntown, and Drumore, most of them holdings of fair size. Near it is na Peit'chan, an interesting formation from the Pictish pett, a stead, formed on the same principle as na Bothachan, Boath. The formation shows how thoroughly the Pictish pett became a Gaelic word.

Chapelton—G. Bail' an t-seipeil, now part of Fettes.

Parktown—G. Baile na pàirce.

Coulmore—Culmor 1394; G. A' Chùil-mhòr, the big nook, which describes it.

Balguneirie—G. Baile gun iarraidh, town without asking; perhaps to be compared with the English Unthank, the name of three places in Cumberland and two in Northumberland, which, Canon Taylor

says, denotes a piece of ground on which some squatter had settled 'without leave' of the lord.

Balgunloune—G. Baile gun lionn, town without beer; perhaps modelled humorously on the preceding. There are local tales, too pointless to relate, as to the origin of both names.

Ploverfield—G. Blar nam feadag.

Lettoch—Westir and Estir Haldach 1527, half the lands of Dawaucht 1530, lands of Haldacht with the kiln of the same called Toldegormok 1580, Wester Half Daokis 1586; Haddoch and Torgarnoche 1611, Leadanach and Torgormack 1639; G. An Leithda'ch, the half-davach. The record forms quoted show clearly the transition from the Gaelic Leith-dabhach to the hybrid Haddo. Part of Lettoch is Bog na h-eileig and Loch na h-eileig; eileag is doubtful, but may, perhaps, be a formation from ail, rock, used in the sense of eileach, a contrivance for catching fish; cf. Allt Eileag. Seawards of this loch is Torgorm, green knoll, referred to in the record as Toldegormok, Torgarnoche, and Torgormack.

Corgrain—G. Coir' a' ghràin.

Wellhouse-G. Tigh an fhuarain.

Linnie—G. An linne, the pool; also Linn' a' bhuic bhàin, pool of the white buck. Linne Mac Vain in old rental.

Gallowhill-G. Cnoc na croiche.

Cnoc-an-eireach—Hill of the assemblies or meetings (eireachd).

Artafaillie—Ardirfalie 1526, Arthirfairthlie 1584; G. Airt-a-faillidh. From the old spellings and the t of Airt in Gaelic it appears that a word ending in r and beginning with d, or better t, has been curtailed to a in the middle of the name, thus giving Ard-tir-faillidh or Ard-dor-faillidh. Faillidh is probably genitive of falach, place of sods, falaigh, with regressive assimilation. The whole word would thus mean 'High land of the place of sods'; 'High water of,' &c., does not suit the place. With Faillidh of Drochaid Faillidh, Faillie Bridge and farm of Faillie in Daviot, and for meaning Fadoch in Kintail.

In 1456 appear on record the Smithy croft, the Forestercroft, the Portarecroft, the Marecroft, the Sergandcrofft, the Crownarecroft; and in 1479 the Currourecroft—probably connected with Redcastle.

CONTIN.

Contin—Conten 1227, Contan 1510; G. Cunndainn. Contin is primarily the district at the confluence of the rivers Conon and Blackwater; from this the name has been extended to cover the extensive Highland parish which stretches from Contin proper to the neighbourhood of Kinlochewe. The Old Stat. Acc. suggests as a derivation 'con-tuinn,' from 'con,' together, and 'tonn,' wave, meaning 'meeting of the waves,' an explanation which satisfies the phonetics; cf. Contullich, from 'con' and 'tulach.' The question, however, is whether 'tonn' would be naturally applied to the water of a river, and it will, I think, be agreed that such a usage would be very difficult to parallel, 'tonn' being, except in the language of poetic metaphor, confined to the waves of the sea. The first syllable is certainly 'con,' together, and the meaning is doubtless something like 'confluence.' If we turn to Gaul, we find that the stock name for a confluence is Condate, represented in modern French by Condé. This name appears often on the map of ancient Gaul at the junction of streams, and we find also Condatomagus, plain of the confluence, as well as Condatisco. In ancient Britain, Condate appears once, at the junction of

the? Weaver (Cheshire) with a small stream. The word is analysed into 'con,' and the root 'dhe,' set, a root familiar in Latin and Greek, the etymological equivalent of Condate being in Greek 'syn-thesis,' and in late Latin 'con-ditio,' from 'condo,' a setting together. It is tolerably certain that in Contin we have the representative of some such word as 'Condationn-,' an extension of Condate. As a Scottish place-name, Contin, though rare, is not unique. Dr Macbain, in his Badenoch Place-names, notes that Killiehuntly in Badenoch is in Gaelic 'Coille Chunndainn,' the Wood of Contin, and refers also to Contuinn in Ireland, on the borders of Meath and Cavan. There is also Bohuntin in Glenroy, Gaelic Both-chunndainn. Both these Scottish names apply to confluences. Cf. also Confluentes, now Coblenz.

Achilty—Auchquhilye 1479, Hechely (Easter and Wester) 1528, the two Achelies 1529, Auchelle 1539, Achillie 1681; G. Achillidh. The 't' of the English form is late and euphonic, and appears also in Achiltybuy, in Coigach. Achilty is a Pictish name, of the same origin as Welsh 'uchel,' high, seen in the Ochil Hills and in Oykel, Ptolemy's High Bank. The variation between 'o' and 'a' is common; cf. Scone, old Gaelic Scoan, genitive Scoine; modern Gaelic Sgàin.

Coul—Cwyl 1476, alehouse of Coul 1576; Essy Coull and the mill of the same 1586; Escoule (Waterfall of Coull) 1669; G. a' Chùil, the corner, recess.

Comrie—Cumre 1479, Cumerley 1528, Cumry 1529; G. Comraidh, from 'comar,' confluence, meaning Place of the confluence. The confluence is that of the Conon from Lochluichart, and the Meig from Strathconan. Cf. Comar in Strathglass, Comrie in Perthshire, and elsewhere. It appears also in Cumbernauld, i.e., 'comar-nan-allt,' where it has developed a 'b,' just like the English 'number' from Latin 'numerus.' There is a Combaristum in Gaul, on a tributary of the Liger.

Scatwell—Litill Scathole, Scathole Mekle 1479; the two Scatellis 1529; G. Scatail beag and Scatail mor; from Norse scat-völlr, i.e., common grazing land, the holders of which paid scat or tax for the grazing privileges.

Strathconon —? Strathconon 1309, Strquhonane 1479, Strachonane 1538; G. Srath-chonuinn. The initial difficulty about Strathconon is that its river, which by all analogy ought to be the Conon, is the Meig. There is a local saying—

Abhainn Mìg tre Srath-chonuinn, Abhainn Conuinn tre Srath-bhrainn, Abhainn Dubh-chuileagach tre Srath-ghairbh; Tri abhnaichean gun tairbh iad sin.

The River Meig through Strathconan, The River Conon through Strathbran, The River of black nooks¹ through Strathgarve; Three rivers without profit these.

¹ Possibly 'River of black flies.'

The omission of the two last words of the fourth line would be an improvement; but I give it as I got it, and it is a hard saying at best. In the first place, Strathbran has a river of its own, the Bran, which, as is proper, gives its name to its strath. The head waters of the Bran come from the watershed west of Loch Chroisg (Loch Rosque), and the river is called Bran the moment it leaves that loch. Thence it flows through Strathbran, widening out to form Loch Achanalt, Loch a' Chuilinn, and finally Loch Luichart. Issuing from Loch Luichart, it has a course of a little over a mile before it joins the Meig above Comrie, and it is in this last short stretch that it is called the Conon. Thenceforward the Conon is the name of the joint stream. The solution of the difficulty that occurs to me is that the name Conon applies properly only to the stream below the junction with the Meig. On this supposition Strathconon would originally have been restricted to the valley of the joint stream, but in time extended to the valley of the Meig, of which it is a continuation. This would be natural enough, and it would also be natural to extend the name of Conon to the short stretch of river from Lochluichart, though, as this latter valley is a continuation of Strathbran, the original name of its stream most probably was the Bran, and the name Strathbran would have covered the whole valley down to the junction. Such a change of name would be helped by the size of Loch

Luichart, and the increased volume of water issuing from it.

A somewhat similar difficulty is presented by Stratherrick (Inverness) and the river Faragaig. The Faragaig ought to be in Stratherrick, G. Srath-fharagaig, but in point of fact it flows

through a neighbouring glen.

As to derivation, it is natural to connect Strathconon with the personal name Conan. Conan was the name of a Fenian hero; also of a Celtic missionary, whose name appears in Killachonan, Fortingall, Perth, and perhaps in the R. Conon, Uig, Skye, G. Abhainn Chonnain, where Connan is a diminutive of Conn, a proper name. There is, however, no authority for the connection of either hero or saint with Strathconon, nor will either Conan or Connan suit the phonetics of Srath-chonuinn. I should suggest that Conon represents a primitive Conona; -ona is a good Gaulish river termination, and Endlicher's glossary (in a 9th century MS.) actually explains onno as flumen, river. For con we have three choices con, together; con from Gaulish kunos, high; con, stem of cù, dog, giving respectively jointstream, high-stream, dog-stream. If we could be certain that onno was a genuine Gaulish name, and not merely a termination raised to the standing of an independent word, it would be natural to render Conon as 'Joint-stream." This, however, is uncertain; 'Dog-stream' is unobjectionable; 'High-stream' does not suit the physical requirements. The tidal part of the Conon appears in the Dingwall charters as Stavek, which may be N. staf-vík, staff-bay; cf. Stafá, Staff-river; and Stafa-holt, Staffwood, in Iceland; Staffa, the isle, is N. Stàf-ey, Staff-isle, from the columnar formation of its rocks.

Loch Beannacharan — Kenlochbenguharene 1479. Kinlochbanguhare 1538, Kinlochbeancharan 1571; G. Loch Beannacharan; 'beann,' a top, horn, peak, gives adjective 'beannach,' peaked, pinnacled; whence 'beannachar,' place of peaks, of which 'beannacharan' is a collective form. The classical representative of 'beannach' is probably seen in Lake Bēnacus, the 'horned lake,' in Cisalpine Gaul, now Lago di Garda. Loch Beannach, horned loch (from the shape), is a common High-The best known Beannachar is land name. Bangor in Ireland, whence the Welsh Bangor. Another well-known Irish form is Banagher. locative formation from 'beannachar' is seen in Banchory Devenick and Banchory Ternan. Loch Beannacharan, then (for which the Ord. Survey Beannachan is a mistake) means 'the loch of the place of the peaks,' a name appropriate and On the north side is Allt an descriptive. Fhasaidh, Burn of the dwelling, O.G. fasadh, at a green place with signs of old habitation. On the south side is Allt na Faic', Burn of the lair or hiding-place, half-way up the hillside from which is Bac an Airigh, doubtful; ? shieling. At the west side is Cnoc a' Mhinistir, Parson's Hill, and near it a small graveyard. A large rock on the loch side is called na Caidhean, perhaps from caid, a rock, summit (O'Reilly). At the outlet of the loch is

Carnoch—G. a' Chàrnaich, from 'càrn,' a cairn, place of cairns; to be taken in connection with Beannachar as far as meaning is concerned.

Invercoran—Innerquhonray 1479 and 1538, Innerchonray 1571, Inverchonran 1633; G. Inbhir chorainn (o nasal). The 'inver' is the confluence of the stream flowing through Glencoran with another small burn just before it reaches the The old form shows 'n,' which has disappeared, but has left its influence on the nasal 'o.' Còran is a stream name, and its old form, Quhonray, or rather Conray, is paralleled by the stream Conrie, flowing through Glenconrie in Strathdon, Aberdeenshire, into the Don. Both are high-lying streams, which suggests the first syllable to be the Gaulish 'kunos,' high; it can hardly be 'con,' together. The second part may be the root seen in 'drùdhadh,' oozing; cf. the stream Druie in Strathspey; Gaulish Druentia. This would give 'con-druent-,' which, with assimilation of 'd' to 'n,' would become 'connruent-,' resulting in 'còrrainu,' high oozing stream. Opposite Invercoran, on the river, is Creag Iucharaidh, probably based on iuchair, fish spawn, whence iucharach, place of spawn.

Main and Glenmeanie — Meyn in Strquhonane 1479, Innermany 1479 and 1539, Meyn in

Strachonane 1538, Maneye 1543, Mainzie 1633; Gaelic Gleann mèinnidh; Leithdach Mèinn (half davach of Main); from 'mèinn,' ore; cf. Allt na mèinn in Edderton, Lub na mèinn in Kincardine. The term is applied usually where the water is marked by the rust of oxidized iron. Innermany is the junction of the stream Mèinnidh flowing through Glenmeanie with the Meig. Opposite it, and west of Baile na Creige, Rocktown, is an Annaid, The Annat, or early church, a triangular piece of ground.

Teanacallich—Old woman's house.

Craigdarroch-Oak rock; there are still oaks.

Drumandarroch-Oak ridge.

Carn na buaile—Cairn of the cattle fold.

Glascharn-Grey cairn; common name.

Carn Sgolbaidh and Loch Sgolbaidh—Cairn and loch of splinters; showing old locative of sgolbach.

Curin—G. Caoruinn, place of rowans; in Old Irish we have Caerthend, dative Caerthiund, from which latter comes our name Caoruinn.

Loch a' mhuilinn-Loch of the mill.

Allt na Fàinich—Burn of the flat place, from fan; also Poll na Fàinich, in the river. O.S.M. Allt tuill an fhàire còise!

Càrn na cloiche mòr—Cairn of the big stone.

Loch na làrach blàire—Loch of the white-faced mare.

Loch an uillt ghiuthais—Loch of the fir burn.

Balnault-G. Bail' 'n uillt, Burn-town.

Càrn na h-Annaid—Cairn of the Annat. Annat has been already explained. We have here also Allt na h-Annaid, Cladh na h-Annaid, Clach na h-Annaid, so that there is strong place-name evidence of an early Celtic religious settlement.

Glacour—G. a' Ghlaic odhar, dun hollow (among hills). There is another Glacour in Kilmuir-Easter.

Achlorachan—From the root seen in 'loirean,' a bedraggled or bemired person; 'loireachan' thus means a boggy or wet place, which applies exactly. Loireag means a water-sprite.

Drumanriach— Druimeinn riabhach, brindled Drummond, 'druimeinn' being the locative of 'drum,'

ridge.

Cnaigean na leathrach—Leather knoll; a knoll east of the bridge over the Meig, not far from the U.F. Church of Strathconon. When the river is high, this knoll is surrounded by water, and it was used of old in connection with the process of tanning leather.

Dalnacroich—Hanging or gallows plain. There is also a hillock called Cnoc na croiche, where malefactors are supposed to have been buried.

Cnoc na h-ùige—Hill of the recess, or retired place.

Cnoc na carrachan-Hill of wild liquorice.

Porin—G. Porainn. This is one of the best preserved examples in Scotland of the Pictish word so common in the aspirated form—'four,' e.g., Pit-four, Doch-four. The root is that seen in the Welsh 'pori,' to graze, eat; and 'poriant,'

pasture. The Strathconon Porin is a flat piece of land by the river side. Cladh Phòrainn, Porin graveyard, was formerly Cladh Mèinn, Main graveyard, and one good authority says that he has heard it called Cladh Ceann-loch-Beannacharan, but this is probably a confusion with the graveyard at the west end of that loch, noted above.

Milltown—G. Bail' a' mhuilinn; close by is Allt a' mhuilinn, Mill-burn.

Dalbreac—Speckled dale.

Crannich — G. a' Chrannaich, place of trees; common.

Blarnabee—G. Blar na bith; 'bith' means resin, pitch; the name having doubtless arisen from the presence of fat fir-wood in olden times, either as growing trees, or more probably as 'stocks' in the moss.

Allt a' choir' aluinn—Burn of the beautiful corry.

Carn Uilleim—William's cairn; Loch Gruamach, gloomy loch; Creag ghaineamhach, sandy rock; Loch an spardain, from 'spàrdan,' a roost, but also, metaphorically, a level shelf or resting-place in a hill-side; cf. suidhe in this sense; Meall Giuthais, Fir-hill; Corry sleuch and Allt coire na sleaghaich, cf. Slioch, Gairloch.

Scardroy—G. Sgard-ruaidh. 'Sgard,' a scree, is in common use, as is also its diminutive sgardan. Scardroy means 'red scree.' Popular etymology has explained it from a circumstance connected with the over-driving of cattle by

Lochaber raiders, who had lifted a 'creach' from the Strathconon direction, and were being hotly pursued. The tale appears in Mr Dixon's "Gairloch."

Corriewick-G. Coir' a' bhuic, buck's corry.

Glenuag, Gleniak, or Glenevaig—Gleneak (in Kintail) 1542; G. Gleann fhiodhaig, glen of the bird cherry tree. Cf. Loch fhiodhaig in

Lairg.

Meig—The Meig is the river of Strathconon. Its source is at the head of Gleniak, and, after a course of about ten miles, it widens out into After the junction with Loch Beannacharan. the stream from Loch Luichart, it is merged in the Conon. The Gaelic is Mig (i long and nasal). The long vowel before 'g' points to compensatory lengthening from the dropping of an original 'n,' while the 'g' itself is reduced from an original 'c.' This gives a primitive 'minc,' with which we may compare the Mincius, the stream of Cisalpine Gaul which flows by Virgil's birth-place, Mantus. It is a curious coincidence that our Meig flows through Loch Beannacharan, while the Mincius comes from the lake Benacus. The root I take to be that seen in Latin mingo, mic-turio; Old English migan; Lithuanian miglà, mist; Welsh, migen, a bog; the root in all cases being 'mic-,' and the notion involved, that of 'pouring forth.' Cf. the Fife Strathmiglo, with its river, the Miglo, known also as the Eden; perhaps also Loch Meiklie in Glen-Urquhart, G. Loch Miachdlaidh; Meigle in Perthshire, which appears in the legend of St Andrew as Migdele; and Maikle.

Sron na Frianaich—Frianach occurs in Loch na Frianaich, far up the R. Orrin, and in several other places; meaning doubtful, but it may possibly be friamhnach, place of roots. (In Ross

freumh is, of course, pronounced friamh).

Maoil Lunndaidh (3294)—'Maoil' as a hill name is common, and is to be compared with G. maol, bald, and Welsh moel, a conical hill. It is applied to bare, rounded hills. Lunndaidh is Englished Lundy, a name of very frequent occurrence, always in connection with lochs or bogs. We have lochs of this name in Lochalsh, Applecross, Knockbain, Golspie, near Invergarry, and in Forfarshire. There is also Lundin in the parish of Largo, Fife, but these are sufficient to show the frequency and area of its occurrence. In certain parts there may still be heard in common speech the word 'lunndan,' meaning a green spot, but apparently primarily a green wet place.1 From all this it is clear that Lunndaidh or Lundy means a wet place, a boggy loch or stream. As to derivation. it may be regarded as a nasalised form of 'lod,' a puddle, the root of which is seen in Latin lutum. mud. Hence, most probably, London, Latin Londinium; and we may compare Lutetia Parisiorum, the muddy town of the Parisii, now

¹ For this, as for much more information, I am indebted to the Rev. Charles M. Robertson.

Paris, if, indeed, the reading Lutetia can be accepted as correct. South of Maoil Lunndaidh is

Maoil Choinnl'mas—Candlemas Bare-hill, a very curious term.

Sgùrr nan Conbhair — Conbhair (1) dog-kennel (H.S. Dict.); (2) greedy person (E. Ross); (3) dog-man, attendant on dogs (W. Ross). 'Peak of the dog-men' is most likely to be the meaning here. There are legends of Fingalian hunters attached.

Sgùrr a' Chaoruinn (3452 ft.)—'Sgùrr' is locative of 'sgòr,' a sharp rock, and is applied to sharp-pointed rocky hills. 'Rowan Peak.'

Sgùrr nan ceannaichean—Merchants' Peak. I do not know the legend annexed, if there is one.

Càrn Eiteige-Quartz Cairn.

An Crom-allt-The bent burn at head of Gleniak.

Loch Coireag na' mang—Loch of the little corry of the fawns.

Cnoc an t-Sithein—Hill of the sithean, or small fairy mound.

Càrn Mhàrtuinn, Loch Carn Mhàrtuinn, and Allt Carn Mhàrtuinn — Cairn, loch, burn of Martin.

Leanaidh—Locative of lèanach, based on lèan, a swampy plain.

Càrn Chaoruinn—Rowan cairn; Allt na crìche, Boundary burn.

Camasie — G. Camaisidh, a stream name, also applied to the sheep farm; from 'cam,' bent.

The stream is very winding. Cf. for ending Lienassie, and for meaning Crombie.

Càiseachan—Apparently a collective from 'càiseach,' abounding in cheese, a reminiscence of shieling times.

Càrn na Fèith-rabhain—Rabhan is said to mean refuse left by the tide or by a stream in flood; cf. Bad-a-rabhain, Dunrobin Glen.

Badanluchie — G. Bad-a-fhliuchaidh, clump of wetness.

Achanalt—Auchnanald 1682; G. Ach'-an-allt, Field of the burns.

Sgùrr a' ghlas-leathaid—Peak of the grey hill-side. Sgùrr a' mhuilinn—Mill-peak.

Sgùrr ronnaich—'Ronnach,' of which 'ronnaich' is locative, means 'abounding in saliva.' There is a cliff over which there is a continual drip of water.

Loch Rosque—G. Loch 'Chroisg, loch of the crossing; from 'crasg,' a crossing. The crossing referred to is that from Kinlochewe through Glen Docharty, and so on to the low lands. Around Loch Rosque are the three following:—

Bad a' mhanaich—Monk's clump; not so strange a situation for a church-name when it is considered that it lay in the regular track from Kinlochewe to the east.

Lùib—Locative of lùb, a bend, 'loop'; distinguished also as Lùb a' Ghargain, bend of the rough place.

The old inn of Luib was once a welcome stage

between Achnasheen and Kinlochewe, and thus appears in song:-

'S e tigh-òsda Chailein Dh' fhàg mo phòcaid falamh ; 'S ioma stòp is glainne 'Chuir mi 'n tarruing ann.

Leanach—Place of swamp meadows, on the south side of the loch.

Loch Crann, tree loch; Lochan Sgeireach, skerry lochlet.

Allt Ducharaidh—Cf. Cnoc Ducharaidh, Alness, locative of dubh-chath'rach, a place of black broken ground.

An Cabar—The antler.

Ledgowan—Leathad 'ghobhainn, hillside of the smith; also Loch Gowan.

Dosmuckaran—G. Dos-mhucarain, clump of the place of swine; mucaran is from mucar, place of swine; cf. Crochar, Beannachar.

Achnasheen—Auchownosein 1633; G. Ach-na-sìn', field of storm; sìan, stormy weather, gen. sìne.

Garve—G. Gairbh, rough (place); cf. R. Garry; probably here also a river name, since we have Strathgarve. The river is now the Blackwater. The N. Stat. Acc. says it was known as the Rasay, but if that was so, the name has completely gone. Yet the Life of St Cadroe mentions the river Rosis in these parts, and it might well be Norse hross-á, horse-river.

- Garbat—Garrowbat 1633; rough clump garbh bad.
- Gorstan of Garve—G. Goirtean Gairbh, or simply 'an Goirtean,' the small corn-enclosure, from 'gort,' cognate with 'garth,' garden, hortus. The old 'in-town' of Garve.
- Loch Garve—In G. Loch Maol-Fhinn, Loch of the shaveling or follower of St Fionn, to be connected with Killin, G. Cill-Fhinn, at the west end of the loch. Taken together these names are conclusive as to the existence of a saint named Fionn, to whom the Garve Killin, and probably other places of the same name, were dedicated. "Cill-Fhinn's Cill-duinn, 's Cill-Donnain, na trì cilltean is sine an Albainn"; Killin, Kildun, and Kildonan, the three oldest churches in Alba.
- Dirriemore—G. An Diridh mor, 'the great ascent'; the highest part of the road between Garve and Ullapool. Strath Terry, Straintirie 1635; G. Srath an Diridh, Strath of the ascent.
- Tarvie—G. Tairbhidh, from 'tarbh,' bull; 'place of bulls.' Cf. Tarvie and Tarvie Burn in Glen Brerachan; Tarvie Burn in Banff; Tarves, Aberdeenshire. Here may be noted the local saw: daoine beaga Roagaidh, 's crogaichean Thairbhidh, buic Srath-Ghairbh, meanbhlach Srathbhrainn, fithich dhubh Loch-Carrainn, 's clamhanan Loch Bhraoin; the little men of Rogie, the crogs (i.e., worn-out sheep) of Tarvie; the bucks of Strathgarve; the slender folk of Strathbran; the black ravens of Lochcarron, and

the kites of Lochbroom: names descriptive of the people of these districts.

Loch na cròic—Antler loch; it is shaped like the tine of an antler.

Achnaclerach, on the road from Garve to Ullapool, Clerics' field, probably identical with Auchinaglerach 1479; to be connected with Killin.

Loch an Droma—Ridge-loch, between Loch Garve and Loch Achilty.

Am Fireach—'Fireach' is a mountain acclivity or hill ground; 'fireach an fheidh,' hill of the deer. This is the mountain-side along the left bank of the stream from Loch Luichart.

Glenmarksie—G. Gleann-marcasaidh; there are also Sgùrr Marcasaidh and Sàil Marcasaidh, Peak of Marxie and Heel of Marxie. Marcasaidh is based on marc, horse; cf. Rosemarky; -asaidh is difficult. It may be regarded as a double extension of the root, and compared with Lienassie, G. Lianisidh, and Livisie, G. Libhisidh, Glen-Urquhart, but might here be the locative of fasadh, dwelling; marc-fhasaidh, horse-stead. As coupled with glen, we should expect it to be a stream name, but Sàil Marcasaidh and Sgùrr Marcasaidh rather point to its being primarily here the name of a place.

Some easy names follow:—Strone, near Loch Achilty; Altnabreac, trout-burn; Loch an eich bhàin, Grey-horse loch; Loch a' chlàrain, Loch of the small flat place; Loch ruigh a' phuill, Loch of the marshy stretch; Creag a' chaoruinn, Rowan

rock; Cadha fliuch, wet pass; Loch nan eilid, hinds' loch; Loch na' sgarbh, cormorant loch; Loch a' chairn dhuibh, black-cairn loch; Loch a' bhealaich (thrice), Loch of the gap; Loch nan dearcag, berry loch; Loch a' choire léith, grey corry loch; Loch Bhaid ghaineamhaich, sandy-clump loch; Loch a' Chuilinn, Holly loch; Dubhchlais, black hollow; Loch an alltain bheithe, Loch of the birch burnlet; Carn na Crè, Clay cairn.

Lochluichart—Locative case of 'longphort,' an encampment, or simply shieling, in which sense it is used here. Longphort is primarily a harbour, from 'long,' ship, and 'port,' harbour, but passes into other derivative meanings. From it come 'lùchairt,' palace; and the place-names, Camusloncart on Loch Long, bay of the encampment; Lungard and Loch Lungard in Kintail; Luncarty.

Ardachulish—G. Aird' a' chaolais, Height of the Kyles, or narrows, where Loch Luichart contracts at its lower end.

Cnoc na h-iolaire—Eagle hill, on north-east side of Loch Luichart.

Corriemullie—Mill-corry; G. Coire mhuillidh, v. Corriemulzie in Kincardine.

Dorrygorrie—Doire Goraidh, Godfrey's grove; Gorry, from God frid, God's peace, was a favourite name among the Macdonalds (Macbain).

Strathvaich—Strathwaith 1635; from 'bàthach,' cow-house, a frequent element in place-names.

Lubfearn-Alder bend, or angle.

Druimbuidhe—Yellow ridge; Lubriach, brindled bend; Sròn gorm, green point; Meall an torcain, hill of the young boar; Drumanguish, fir-ridge; Tombàn, white hillock; Coire nan laogh, Calves' corry; Meallan donn, brown hillock; Coir' a ghrianain, corry of the sunny hillock; Allt coir a' chliabhain, Corry of the little creel; Meall na glaic bàine, hill of the pale hollow; Allt beithe, birch burn; Allt a' ghlastuill mhòir, burn of the great green hollow; Creag Rainich, bracken rock; Creag mholach, shaggy rock; Carn gormloch, green-loch cairn; Creag chlachach, stony rock; Toll-muic, sow hollow; Clach sgoilte, split stone (at the meeting point of three estates); Glenbeg, small glen.

Kirkan—G. na Cearcan, the hens; there are numerous boulders, whence apparently the name. Glascarnoch—G. Clais-chàrnaich, cleft of the

Carnach, or stony place.

Aultguish-G. an t-Allt giuthais, Fir burn.

Meall Mhic Iomhair-Maciver's Hill.

Strathbran and River Bran—'Bran' is an obsolete word meaning raven. As applied to a river, the reference is not very clear, but it may have been given simply from ravens having haunted some parts of it. It is possible to suppose the name to have been given from the black colour of the water; most probably, however, there is a mythological reference. The Ross-shire Bran must be carefully distinguished from the Perthshire Bran, the Gaelic of which is Breamhainn.

Loch Fannich—G. Loch Fainich. In spite of its Gaelic ring, Fanaich is rather an obscure and difficult word. Assuming that the 'f' is radical and does not represent an aspirated 'p,' we may compare with Welsh 'gwaneg,' a surge, 'gwanegu,' to rise in waves, Welsh 'gw' corresponding to Gaelic 'f,' as in W. gwern, G. fearn, alder. Another step backward would lead us to an early Celtic 'van-' or 'ven-,' which suggests a comparison with the Gaulish Lacus Ven-etus, now Lake of Constance, and the two Gaulish tribes of Veneti, both maritime. But the name is one on which it is unsafe to be positive. In point of fact, when stormy winds from Strathcromble and from Cabuie meet at the nose of Beinn Ramh, the effect on the loch is said to be tremendous.

Grudie, G. Grùididh, is the river from Loch Fannich falling into the Bran half-way between Loch-a-Chuilinn and Loch Luichart. There is an Allt Grùididh on the south side of Loch Maree, and an Abhainn Grùididh in Durness, Sutherland, also Gruids, near Lairg, so named from Allt Gruididh from Loch na Caillich and Lochan na fuaralaich which flows at the back of it. I am not aware of any to be found further south, but the examples given above go to show that we are dealing with a river-name. The root is most likely 'ghru,' gritty, which is at the bottom of such words as 'grothlach,' a gravel pit; 'grùdair,' a brewer; 'gruid,' lees; 'gruthan,' the liver; allied with Eng. grit, Welsh grut, grit or fossil. The notion

involved may be either 'gravelly,' or 'full of sediment.' Near the end of the wood on the Fannich road is Lèum Ruaraidh, Rorie's leap, close to a fine fall on the river. Further up is an t-Eilean Crithinn, aspen isle, in the river, with many aspen trees.

Eiginn—The Hill Difficulty, a hill with bare ribs of rock at the north-east end of Loch Fannich. Near its west end is *Beinn Ràmh*, hill of oars or of rowing; it is at a very stormy part of the loch.

An t-Alltan Mailis—The sweet burn, at Eiginn; its water is good; mailis is a variant of meilis, the usual Ross form of milis, sweet.

Aultdearg—G. an t-Allt Dearg, Redburn; on the way to Fannich.

Aultchonier—G. Allt a' Choin uidhir, burn of the dun dog, i.e., the otter; Otterburn.

Nedd—G. an Nead, the nest; the finest of the magnificent corries of Fannich forest.¹ In it is Comunn nan Caochan, meeting of the streamlets, a point where five small burns meet. Other corries are an Coire Mòr, the big corry, with Cadh' a' Bhoicionn, Path of the goat-skin, at its upper end at the west; an Coire Riabhach, the brindled corry; an Coire Beag, the little corry, with, at its top, Coire nam Mang, Fawns' Corry. At the east side of Coire Beag is Gob a' Chùirn, Beak

¹ In 1542 appear "the waste lands of lie Ned, between Lochboyne on the north, Lochtresk on the south, lie Ballach on the west and Dawelach on the east." Lochboyne is either Lochivraoin (Lochaidh Bhraoin) or Loch Broom; Lochtresk (? Loch-cresk) is Loch Chroisg; which Bealach or Gap is referred to as the western boundary, is hard to say. Dawelach I cannot identify.

of the Cairn, a remarkable projecting mass, with broad top almost perfectly flat and grassy.

Meall nam Peithirean—Lump (i.e. shapeless hill) of the foresters; origin unknown; also Cadh' a' Bhàillidh, the bailiff's path; both behind Fannich Lodge.

Sgùrr nan Clach—Stony skerry; on its side, very high up, is éigintoll, difficulty hole, a small corry

dangerous and difficult of access.

Sgùrr Mòr 3637—Great skerry; a peak from which on a clear day may be seen practically all Scotland north of the Grampians.

Fuartholl Mor and Fuartholl Beag—Little and big cold-hole; wild corries adjacent to each other.

Loch Ligh—Spate loch; above it is Toll Ligh, spate-hole, a deep and narrow corry; from it goes Allt Gus-ligh, probably for Giuthais, fir-wood of Li.

A' Bhiacaich—The place of bellowing; also Cadha na Biacaich, path of the same; a place where

stags roar.

An Coileachan 3015—'The cockerel'; the application is difficult, but we say 'that an coileachan air siubhal an diugh' of a fall when spray is seen rising off it; 'tha coileachan math air a' ghaoith' of a gale; 'tha coileachan air an loch' of waves. On the other hand the name may mean literally 'Place of grouse cocks,' which is the accepted meaning of Kyllachy, G. Coileachai(bh).

Meallan Rairigidh—(O.S.M.) Is not known in

Fannich.

Cabuie—G. an Cadha Buidhe, the yellow path. Behind Cabuie Lodge is an Sgaoman, the stack,

from its sharp conical shape.

Strathcromble—G. Srath chrombail, 'winding strath.' 'Crom,' bent, here develops a 'b' before the suffix, as it does in Aber-crombie, Dalcrombie. Similarly from 'lom' we get Innis-lombaidh (Rosskeen), and 'lombar,' a bare place. The last example suggests that the form 'crombail' may have arisen by dissimilation from 'crombair,' parallel to 'lombar.' The Gaelic for Grantown-on-Spey is the same.

Loch Droma—Ridge Loch; the ridge on which it lies is the great ridge of Drumalban, which forms the natural division between the east and west of Scotland, running from Argyllshire northwards.

Loch a' Gharbharain—Loch of the rough place, is the first of a series of five lochlets, connected by a stream running almost due south. Into this, the largest of the five, flows also Allt Mhucarnaich, Burn of the place of swine.

Loch Coire Làir, north of the last mentioned loch. Into it flows Allt Làir. Here làr is used in the sense of 'low place,' or 'place at the foot"; e.g., làr a' ghlinn, lower part of the glen; cf. Lair, Lochcarron.

Loch na Still—Loch of the Spout; from 'steall,' a spout of water, or long narrow strip of anything, e.g., grass, ribbons.

Loch Prille, a curious word, suggesting comparison with Welsh prill, a little brook or rill; cf. Lacus Prilius in Etruria. Loch Tuath—North Loch; the most northerly of five small lochs.

Seann Bhràigh'—Old upland.

Fionn Bheinn (3060)—White Hill, south-west of Loch Fannich.

Airiecheirie and Allt Airiecheiridh—G. Airighchéiridh, waxen shieling, from céireach, waxen. The local explanation, which seems sensible enough, is that in summer, in walking through the grass, one's boots get a yellow waxen coating, testifying, as was thought, to the excellence of the pasture.

GLENSHIEL.

Glenshiel—Glenselle 1509, Innerselle 1571, Glenschall 1574; G. Gleann-seile, named, as usual, after its river, Abhainn Seile. The Moidart Shiel, which is the same word, appears in Adamnan's Life of Columba as Sale, and again in the Dean of Lismore's Book as 'selli.' The root is 'sal-,' flow; cf. 'seile,' saliva; 'sil,' to drop; 'seileach,' willow; and the Continental rivers Sala. Shiel is doubtless a Pictish word.

Morvich—G. A mhor'oich (mormhoich), the sea plain (Ir. 'mur-magh'); a very common name. Cf. a Mhor'oich, the Gaelic of Lovat; the Morrichmore at Tain; Mor'oich Cinn-déis, the Carse of Bayfield. In Badenoch there is a moor called 'a Mhor'oich,' an instance of its use away from the sea.

Eilean nan Gall-Lowlanders' isle.

Uchd an t-sabhail-Barn-knoll.

Achadh-ghiùrain — Auchewrane 1543, field of giùran. The 'giùran' is a tall umbelliferous plant closely resembling the wild hemlock, and of the same family. It grows plentifully here, and in E. Ross. O.S.M., Achadhinrain.

Torrluinnsich—Torlouisicht 1543, Torloiford (Blaeu), lounging knoll, from 'luinnse,' a loafer, which comes from the obsolete English word 'lungis,' lounger. The natives say that it is a knoll where lazy people used to lie to the sun; and it is very suitable for the purpose. O.S.M., Torrlaoighseach.

Ach-nan-gart — Achnangart, Auchnagart 1543, Achengart (Blaeu), field of the corn enclosures.

Ràtagan and Bealach Ràtagain—The Rateganis 1543. A diminutive of Ràtag, which again is diminutive of Ràt, i.e., 'ràth,' with excrescent or strengthening 't.' In Badenoch we have Raitts, G. Ràt. The Irish 'ràth' was a fortified enclosure, usually circular; cf. Màileagan, below.

Along the south side of Loch Duich we have

Cill-Chaointeort — To be identified with Kilkinterne 1543, Kentigerna's cell. Kentigerna is in Irish 'Caintigerna,' kind lady (Cain, G. caoin), and the slight corruption at the end of the Gaelic form, Cill-chaointeort, is due to the strong accent on 'chaoin,' which caused the final part of the compound to be pronounced indistinctly. There is an old burying-ground here, now disused. The last burial took place some thirty years ago.

Eaglais Riabhachain — Church of the brindled place, is the parish church of Glenshiel, just west

of the last-named.

Saraig—Norse Saur-vík, muddy bay.

Leacachan—Lakachane 1543, place of flagstones.

Letterfearn—Alder slope.

Ach na Taghart—Achniterd in rental of 1727; difficult; taghart may be for 'taobh-ghart,' sidecornfield, which suits the place; 'Field of the side-cornfields.' Druideig—The little shut-in place; G. druid, to close.

Totaig—G. an Tobhtaig; also Coille na tobhtaig; tobhta means the remains of a ruined house.

Aoinidh—Eunich (Blaeu), the steep place; also Aoineadh, which is nom. or acc. case.

Ard an t-sabhail—Barn promontory.

Camus nan gall—Lowlanders' bay.

An Garbhan Còsach—The little rough place of caves or fissures.

The "five sisters" at the head of Loch Duich are given on the ground as—

Sgùrr na mor'oich (2870) (O.S.M., Sgùrr na mòraich)—Peak of Morvich.

Sgùrr nan saighead (2750)—Arrow peak.

Sgùrr U(dh)ran (3505)—? Oran's peak; Oran, G. Odhran, from 'odhar, dun, is in the Dean of Lismore's Book written phonetically 'ooran.' Equally possible, however, is odharan, the plant cow-parsnip. The O.S.M. has Sgùrr Fhuaran, as if Well-peak, but the local pronunciation is quite against this.

Sgùrr nan càrnach—Peak of the stony places, or place of cairns; not on O.S.M.

Sgurr nan cisteachan dubh (3370)—Peak of the black kists. Under it, but not marked in O.S.M., is

Sgurr na' Spainnteach—Peak of the Spaniards, just above the site of the battle of Glenshiel, 1719.

Beinn Fhada (3383), best known as Ben Attow, the long hill.

Sgùrr a' bhealaich dheirg (3378)—Peak of the red gap.

Càrn na Fuaralaich (3378)—Cairn of the cold place; cf. Lochan na fuaralaich, Rosehall, Sutherland.

A' Chràileag (3673) (O.S.M., Garbh-leac), appears to be a variant of 'cròileag,' a circular place.

Sgùrr nan conbhairean (3634)—Peak of the dogmen; *i.e.*, attendants of hunters; this is the local explanation, which seems right. It may, however, mean 'Peak of the dog-kennels,' in allusion to some feature known to hunters.

Carn Ghluasaid (3000)—Cairn of moving—from its screes.

Druim nan cnaimh—Hill of bones.

Na Paiteachan—The humps, on Loch Loyne.

Creag a' mhàim (3103)—Breast rock.

Aonadh air chrith (3342)—Shaking precipice; 'airson gu bheil e cho biorach,' because it is so sharp-pointed and dangerous a ridge.

Maol cheann-dearg (3214) — Red-headed brow (accent on 'cheann').

Sgùrr coire na Féinne—Peak of the Fenians' corry. Sgùrr an lochain (3282)—Peak of the lochlet.

Sgùrr beag (2750)—Small peak; Creag nan damh (3012), stag rock; Sgùrr a Bhac Caolas, not known in Glenshiel; Sgùrr na sgine (3098), knife peak, from its sharpness; An Diollaid (3317), the saddle; Sgùrr na creige (3082), rock

peak; Sgùrr leac nan each (3013), peak of the flat rock of horses; Sgùrr a' ghairg gharaidh, peak of the rough den.

Sgùrr 'ic Mharrais (O.S.M., Sgùrr Mhic Bharraich), appears to mean peak of the son of Maurice. It is

near Shiel Inn.

Allt Undalain — Near Shiel; probably a Norse compound involving dalr, ? with suffixed article. The burn flows into the river Shiel through a small flat. Opposite Shiel Schoolhouse is a disused burying-ground, called Cill Fhearchair, Farquhar's Cell or Church. St Ferchar does not seem to be otherwise known.

Allt Coire Mhàileagain—Malegane 1543. have Coire Mhàileagan in the parish of Kincardine; Loch and Allt Valican in Glen Girnag, Perth; Cnoc Malagan, Sleat. These again cannot be separated from such names as the River Maillie and Invermaillie, Kilmaillie in Inverness, Culmaillie in Sutherland, and Dalmally, Oban, all of which have the '-maillie' alike 'maili' in Gaelic. The root is 'mal,' probably identical with Ir. 'mál,' noble (from a primitive 'mag-lo-s'), of which Lhuyd has a feminine 'an mhal,' the queen. This latter agrees well with the form 'mal-ag-an,' meaning 'little queenly one'; cf. for meaning Glen-elg, noble glen. Phonetically 'màl' could come equally well from 'mad-lo,' wet, Latin 'mad-eo,' but though the root 'mad-' is found in Celtic, we have no instance of it with this particular suffix.

Allt Coire Làir into Loch Cluanie—Burn of the low corry; possibly Mares' Corry, or Mid Corry. Near it, but in Inverness, is Loch Lundie.

Gleann Lic — Glenlik 1509; Glenlic 1633; from 'leac,' a flag-stone, not leac, a cheek; the glen is narrow, with steep sides reaching a height of about 3000 feet. At its head is Coire dhomhain, deep corry. In Glenlik, at the foot of Ben Attow, is Ach-a-dhachd, where, according to local legend, Diarmid died. At his dying wish for water a well burst forth, which is still well known as Tobar an Tuire, the Boar's Well. Diarmid was buried at Dùnan Diarmaid, near the manse of Kintail.

The stream through Glenlik is called Abhainn a' Chrò, from the Crò of Kintail at its mouth. The first deep pool is called Fianntag, heathberry. There is also Innis a' chrò, meadow of the Crò. The famous Crò of Kintail is a fine hill-girt circular flat.

Abhainn Conag—The river Conag joins the Crò river. The local account is that a man was drowned therein in presence of his wife, whence the river was called Conag—'airson gun do ghon bàs a fir i.' With this may be compared the derivation of Averon from 'ath bhròn.' The name is probably connected with 'con,' from 'cù,' dog. Just beyond the head of this glen is Loch a' Bhealaich, loch of the gap or pass, to wit, the well-known pass leading into Glen Affric, appearing in 1542 as 'lie ballach.' It is interesting to know that it is also known as Cadha Dhubhthaich,

St Duthac's pass, a name which implies that it was by the Bealach the saint travelled from Easter Ross to Loch Duich.

Dorusduan, at the junction of Connag and a burn called Allt an leothaid ghaineamhaich, burn of the sandy hillside. The Gaelic is Dorus-dubhain. Dubhain is very distinctly two syllables, and therefore may be regarded as from 'dubh-an,' black-water; 'an,' genitive 'aine,' being an O. Ir. word for water. Dorusduan thus means Black-water door. There is here a ford over the Connag, in crossing which Donnachadh nam Plos was drowned on a Friday.

Loch Loyne—G. Loch Loinn, Loch of shimmer or glitter; this seems better than to take loinn as genitive of lann, an enclosure. Cf. Loch Neimhe in Applecross.

KINTAIL.

- Kintail—Kyntale 1342, Kyntaill 1535; G. Cinn t-sàile, 'head of the salt water.' The parish of Tongue in Sutherland is Cinn t-sàile 'ic Aoidh. Cinn t-sàile nam bodach 's nam bò; Kintail of carles and cows. Cf. Ir. Kinsale.
- Lienassie G. Lianisidh; based on lèan, a moist meadow; for terminations cf. Caoilisidh, Camaisidh.
- Dùnan Diarmaid—Diarmid's little fort; "Dounan Diarmod, a circular stone building, 20 feet high and 20 feet wide, near the manse of Kintail" (O.S.A. 1790).
- Ruarach—Roroch 1571; G. an Ruadhrach, the red place, from the screes immediately behind the farm house. In 1727 divided into Mickle Oxgate, Middle Oxgate and Culmuiln.
- Tigh a' mholain—House of the little sea-beach (of shingle), mol.
- Loch nan Corr—Loch of the cranes.
- Achadh an droighean—Achadrein 1543, Achidren 1727, field of thorns; where the manse is. Behind it is Sgùrr an Airgid, silver peak, otherwise Tulach àrd or Ard-tulach, Artullich 1727, high hillock. "Tulach-àrd" was the rallying cry of the Mackenzies.

Clachan Dubhthaich—St Duthac's Kirktown; the old chapel and burying-ground.

Torr Chuilinn-Hazel Tore, above Kintail Church. Inverinate — Innerenede 1571; G. In'ir-lonaid. applied now to the district from west of Clachan Dubhthaich to the burn from Coire Dhuinnid, called in G. Leitir Choill, Hazel slope; Letterchall 1509, Lettirchoull 1586, 1633. The only "inver" is that formed by the burn referred to, where it enters Loch Duich, and though the phonetics are not all that could be wished, In'ir-lonaid can hardly be dissociated from Coire Dhuinnid, Corry of the 'Duinnid.' Duinnid might be the genitive of an abstract noun meaning 'brownness,' but it is better regarded as a river-name formed from donn, brown, after the model of the Irish river-names Dianaid, dian, swift; Buanid, buan, lasting. Part of the corry is an Lethallt, Half-burn; cf. Lealty.

Keppoch—Water of Keppach 1509, Keppach 1571;

G. a' Cheapaich, the tillage plot.

Carr—Creag Charr, Carr rock; carr means a rocky shelf, or projecting part of a rock; from the root kars, rough, seen in carraig, carrach. Near it is Creag a' Chriabaill (a nasal), Rock of the Garter.

Claonaboth—Climbo 1571, Clunabol, Blaeu; Clinbow 1727, claon-both, awry or inclining booth; the intervening a is the 'sporadic' vowel. Claonabol is also heard with l developed through sympathy.

¹ There is a stream Dèinaid in Strathardle.

Dornie-G. an Dòirnidh, the pebbly place, an old locative of Dornach, pebbly, from dorn, fist. This will be found descriptive of all the places of the name Dornie, Dornoch or Dornock, Durno. Mr J. Macdonald (Place-names in Strathbogie. p. 112), mentions Craigdornie, and near it Beldornie; Drumdurno, formerly Drumdornach; Mindurno, formerly Mondornach; and Edindurnach, in all which dòrnach is adjectival, pebbly. He thinks it is doirionnach, stormy. As applied to the village, Dornie is modern. The old name was Bun dà loch, foot of two lochs, to wit, Loch Long and Loch Duich, but this is applied now to the 'east end' of the village only. The original Dornie was at Castle Donan, and applied primarily to the passage from the shore to the castle, easily fordable at low water, and strewn with rounded stones. Between Dornie and Bundalloch is Carn dubh, black cairn, a part of the village. Beyond Bundalloch is Tollaidh, place of the holes, at the narrowest part of Loch Long.

Ellandonan — Alanedonane 1503; G. Eilean Donnain, (? St) Donan's Isle. It is an island only at high water. Ellandonan was a place of strength from 13th century times, until its castle was battered by cannon in 1719. But there are clear indications that even before the days of castles it was the site of a vitrified fort.

Cnoc an Tuairneil—Near Dornie, ? hill of dizziness.

Perhaps rather a variant of tuairnean, a mallet, beetle; mallet-hill. Cf. Ord.

Creag a' Chaisil—Rock of the bulwark or wall; cf. Coill' a' mhùiridh in Applecross.

Camuslinnie-G. Camas luinge, Bight of L. Long.

Killilan—G. Cill Fhaolain, St Fillan's Church. Here is the site of a chapel, and a burying-ground still used, regarding which there is a tradition current that funerals come to it in threes. Some seven miles beyond is *Maol Buidhe*, yellow rounded hill.

Camaslongart - Bight of the encampment or

shieling.

Fadoch—Nadoch, Blaeu; G. an Fhàdaich, place of fàd, turf or sod. In Ireland fód, sod, gives rise to many names. It applies to a smooth grassy place; cf. Swordale; Artafaillie.

Coille-righ-So spelled means King's wood; but it

is really Coille-ruigh', Wood of the slope.

Glen Elchaig—G. Gleann Eilcheig, so named from its river Abhainn Eilcheig, a diminutive of eileach, meaning in modern G. a mill lade, but based on ail, rock or boulder, and therefore primarily rocky or place of rocks; cf. Craig-ellachie, the Irish Ailech, and Alesia, better Alixia, the Gaulish rock fortress. Thus Eilcheig is 'the little rocky one.' In its upper reaches it widens into Loch na Leitreach, loch of the hill slope, with Carnach, G. a' Chàrnaich, rough place, or place of cairns, at its head. It rises in Loch Muireagan.

Glòmach and Allt na Glòmaich, place of the chasm, from glòm, a gloomy hollow or chasm, gorge, applied in Lochcarron to the chasm or gorge of the river Taodal, which on a smaller scale resembles the terrific gorge of Glomach; cf. the Gloume or Castle Gloom, Dollar; now Castle Campbell.

Abhainn Gaorsaig, also Loch Gaorsaig, Sgurr

Gaorsaig; doubtful; ?gaorr, a thrill.

On the river is Loch thuill easaidh, loch of the waterfall hole; easaidh being old genitive of easach; cf. Essich, G. Easaich, near Inverness.

Gleann Shiaghaidh and Abhainn Siaghaidh—possibly from O. Ir. ségda, stately, handsome.

The river flows east into Loch Lungard, loch of the encampment or shieling, whose waters go to

Maol-àrdaich (Loch Mullardoch).

Càrnan Cruithneachd 2386—The little cairn of the Cruithne, or Picts; the meaning of wheat seems impossible. The article is prefixed, but that sometimes happens when the sense of the second part being a proper noun is lost, e.g., an Fheill-Dubhthaich, St Duthac's Fair.

Riochan—G. Riabhachan, the brindled place; deerforest.

Càrn-éite 3877 — Cf. Carn-éit in Contin; Allt-éiteachan in Kincardine parish; Tobar na h-éiteachan in Nigg; Loch-éite and Gleann-éite, Loch Etive and Glen Etive; Allt Chill-éiteachan near Ullapool. Whether the base in all these cases is the same is doubtful. The éite of Gleann-éite applies no doubt primarily to the stream of that glen, and the accepted etymology is from the root seen in Lat. i-re, to go, with extensions,

with which may perhaps be compared Gael. éite, éiteadh, stretching, extending. The connection in Càrn-éite is not clear.

Mam Sabhal 3862—Rounded hill of barns; noted for grass.

Càrn-éite nan gobhar, 's Màm-sabhal an fheòir. Càrn-éite of goats, and Màm-sabhal of grass.

Gleann Choilich and Abhainn Coilich—Glen and river of the rapid; coileach is applied to the crests of broken water.

Coileach is Siaghaidh is Bràigh Ghlinne-ghriabhaidh.

Mamag—The little mam, or rounded hill; beyond

Coille righ, opposite Carnoch.

Càrn na Breabaig—Beyond Carnoch; 'cairn of the little kick or start'; the term 'breabag' is applied to a hill in which there is a cleft such as might be supposed to have been caused by a sudden start; cf. Breabag adjoining Ben More in Sutherland.

Ach-a-ghargain—Field of the rough place, near Kilillan; cf. Gargastoun.

Lochaidh Mhuireagain—(O.S.M., Loch Muirichinn), Muireagan's Lochlet. The proper name Muireagan means 'mariner,' based on muir, the sea.

An Creachal Beag 2854; perhaps a variant of 'creachan,' a bare hill top.

River Ling—Abhainn Luinge, Ship's river. Loch Long—Ship loch.

LOCHALSH.

- Lochalsh Lochalsche 1464; Lochalch 1472; Lochelch 1510; Lochalse 1576; G. Loch-aillse or Loch-ai'se (with *l* dropped before *s*, as usual); undoubtedly the Volsas or Volas Bay of Ptolemy, the geographer of the early part of the second century. The modern Gaelic favours an origin from Volsas, and Dr A. Macbain would connect with a root vol, to roll, as a wave; Eng. well, Lat. volvo. Loch Alsh, in Sutherland, is the same in Gaelic.
- Ardnarff Ardnanarf 1554; Ardenarra 1574; Ardonarrow 1607; G. Ard-an-arbha, Promontory of the corn.
- Inchnairn—Inchenarne 1548, 1554, and 1607;
 Inchnairnie 1574; G. Innis an fhearna, Alderhaugh.
- Fernaig—Fairnmoir and Fayrineagveg (big and little Fearnaig) 1495; Fayrnagmore and Fayrinaegveg 1527; G. Fearnaig, place of alders.
- Achmore—Achmoir 1495, 1527; Auchmoir 1548; G. Acha-mór, Big Field; with it went Killochir 1548, 1607, or Cuylohir, 1527? cùil odhar, dun nook; seemingly obsolete.
- Achachonleich Achechoynleith 1495; Achchonelyth 1527; Auchachondlig 1633; G. Ach-achonalaich. There is a confluence at the spot, and

the name seems to be based on coingeall, a whirlpool, 'Field of the place of the Whirlpool'; cf. Connal Ferry.

Braeintra—Brayeintraye 1495; Brayeintrahe 1548; Breaintread 1633; G. Braigh' an t-sratha: Upper

part of the strath.

Craig—Cragy et Harsa 1548; 1554 lie Craig; Craig et Harsa 1607; G. a' Chreag, the Rock; with it goes Duncraig, the old name of which was am Fasadh, the dwelling, otherwise am Fasadh àluinn, the lovely dwelling. Harsa seems obsolete.

Achandarach—Achenadariache 1495; Achendariach 1527; Auchnadarrach 1548; G. Achadh nan

darach, Field of the oaks.

Achnahinich — Auchnahowgych 1548; Auchnahenych 1554; Auchinnahynneych 1574; Auchnahinginche 1607; Auchnahenginche 1633; G. Achadh na h-ìnich. Duncan Matheson, a Matheson historian, spells it Acha na Shinich, and he says that at Achadh da Tearnaidh (Field of two descents) here, the Mathesons used to rally as to a rendezvous when they took the field. They drank of the sacred stream of Alltanrabhraidh (Burn of the murmuring) and started. Achnahinich is for Achadh na h-iongnaich (h-inich), Field of the Nail-place, i.e., of the point; ionga, a nail, is common in Irish names in this sense.

Balmacarra — Ballimacroy 1548; Ballamaccarra
 1554, 1607, and 1653; Ballemakcarrane 1574;
 G. Baile mac Carra, or possibly Baile mac Ara,

Township of the sons of Carra or Ara. MacAra or MacCarra is a Perthshire name. For the formation cf. Belmaduthy, G. Baile mac Duibh.

Auchtertyre—Wochterory 1495; Ochtertere 1527; Ochbertirie 1548; G. uchd-a-rire, or Uachdarthire, Upper part of the land; cf. Iochdar-thire or Iochdar-rire, Englished Eastertyre, in Strathtay.

Achtaytoralan—Auchtatorlyne 1548; Auchtatorlane 1554; Auchtatorrellane 1574; Auchtatorrellan 1607; G. Achadh-da-torralan; a doubtful word; perhaps 'Field of two descents,' from torluinn; perhaps a derivative of torran, hillock, from torr. With Achtaytoralan went Ardach 1548, Ardache 1607, Ardacht 1574, High-field.

Nostie—Nostie 1548, 1574; Noyste 1554; Nostie 1607, 1633; G. Nosdaidh for 'n osd-thigh, the inn, with the article in the dative or locative prefixed as in Nonach. There is tradition of an inn here.

Ardelve—Ardelly 1548; Ardelf, 1554; Ardillie 1574; Ardelleive 1607; Ardelve 1633; Ardhill 1691; G. Ard-eilbh or Aird-il' (locally cf. 1691 spelling); Féill na h-àirde, Ardelve market; most probably for Aird-eilghidh, Height of the fallow land.

Conchra—Connachry 1548; Concry 1554; Conchra 1574 and 1633; Conchara 1607; G. Conchra, Place of Cruives, from con, together, and crà, which is a variant of crò, fold, but specialised in the sense of cruive.

Sallachy—Sallach 1548; Salche 1554; Sallachie 1574, 1633; G. Salachaidh, Place of Willows; O.G. sailech, willow, now seileach; Scottish sauch for salch, O.E. salt; cf. Sauchieburn for older Salchie (Stirling), where possibly the word is Scottish; also Salachar, Applecross.

Port a' Chuilinn-Holly Port.

Plockton—G. am Ploc, the Lump, applied to the humpy promontory which ends in Ruemore, Gaelic Rudha-mór, Big-cape.

Duart-G. Dubh-aird, black point.

Strathy—G. an t-Srathaidh; abhainn an t-Srathaidh, Strathy river; these G. forms prove Srathaidh to be singular number, and I take it to be a diminutive, meaning Little Strath. It is very small for a strath.

Seann-chreag-Old rock.

Port-an-eòrna—Barley Port; Port-na-cloiche, Port of the stone.

Badicaul-G. Bada-call, Hazel Clump.

Kyle of Lochalsh-G. an Caol, the narrow.

Glen Udalan—Udalan is a derivative of G. udail, to be unsteady, to rock; 'the rocker'; applied primarily to the stream. Udalan in common speech means a swivel or swingle-tree, with same notion. Cf. Ben Udlamain, east of Loch Ericht, a different formation from the same word; and, for meaning, Aonadh air Chrith in Glenshiel.

Ullava—An islet near Duncraig; N. úlf-ey, Wolf's Isle; probably Ulf was a person's name. On the mainland is *Uaimh Ulabha*, Cave of Ulva; cf.

Ulva near Mull.

- Duirinish—Durris 1548, Durness 1554, Dowrnes, Durinische 1607; N. dyra-nes, Deer's headland; cf. Duirinish in Skye and Durness in Sutherland.
- Erbusaig—Arbesak 1554, Erbissok 1633; G. Earbarsaig, with developed r, for which cf. Cromarty. It appears to mean Erp's bay, Erp being a personal name borrowed by the Norse from the Picts. The Gaelic form of Erp is Erc, e.g. Fergus MacErc, the first King of Dalriada.
- Stromeferry—A hybrid; ferry is English; Strome, N. straumr, current, stream, common in the Orkneys and Norse regions generally; G. Port an t-Sroim, where the presence of the article with Sroim shows it to have come to be felt a Gaelic word. The Castles of Strome and Ellandonan were of old the chief fortresses of the West Coast.
- Pladaig—N. flatr, flat; aig is either vik, bay, or possibly a G. diminutive terminative.
- Scalpaidh—N. skálp-á, ship-river; Scalpa, Skye, is Ship-isle, and in the Orkneys it is for Ship-isthmus (ei3); G. Scalpa 'Chaoil, Scalpa of the Sound, i.e., Kyleakin.
- Reraig—Rowrag 1548, Rerek 1554, Rerag 1607;
 G. Rèaraig, N. reyr-vík, Reed-bay. There is another Reraig in Lochcarron.
- Avernish—Avernis 1495, Awnarnys 1527, Avarrynis 1548, Evernische 1607, Averneis 1633; G. Abhairnis; probably N. afar-nes, Big or Bulky Ness.
- Ceann-an-oba—G. Ceann an dib, head of the bay; N. hop, borrowed into Gaelic; cf. Oban, Obbe in

Harris, Ben Hope in Sutherland. Ob an duine, Man's bay, is in Plockton.

Palascaig—G. Palascaig, but Loch Fealascaig;
N. fjalla-skiki, Hill-strip; cf. Pladda from N. flatr.

Strathasgag—G. Srath-asgaig, a hybrid; G. srath, strath; N. á-skiki, river-strip; cf. Arscaig on Loch Shin.

Lundie—Lunde 1495, Lundy 1527; G. Lunndaidh v. Maoil Lunndaidh, Contin. There is also here Loch Lundy. The name is Pictish. It is a marshy place.

Kirkton—G. an Clachan Aillseach, the stone church of Lochalsh; dedicated to St Congan.

Near the burying-ground is *Cnoc nan Aingeal*,

Angels' knoll; possibly knoll of beacon fires.

Kinnamoine—G. Ceann na mòine, Moss-head.

Eilean Tioram—Dry Island (a common name), at the entrance to Loch Long. Between it and the mainland is an t-saothair, where the rising tide rushes with great speed.

Aultnasou-Auldinssie 1691; G. Allt nan subh,

Raspberry burn.

Nonach—G. 'Nonach; Loch na h-onaich, not far off, shows that we have here the article an with onach; cf. Onich, near Ballachulish, from Omhanach (locative omhanaich), Place of foam.

Poll-an-tarie—G. Poll an tairbh, Bull's pool, where a legendary battle between the Mathesons and

Sutherland men took place.

Patt-G. a' Phait Mhonarach, Hump of Monar.

Loch Calvie—G. Loch Cailbhidh, Loch of shoots; there is good grass here; G. cailbh, shoot, twig; cf. Glencalvie.

Coire na sorna—Corry of the furnace, or furnace-shaped gully, interesting as giving a fem. genitive to G. sorn, but the word was both mas. and fem. in early Irish. We have the correct genitive in Loch Hourn, G. Loch Shuirn, cf. the Dean of Lismore's Book—

Leggit derri di wurn eddir selli is sowyrrni

an end of merriment is made between Shiel and Hourn.

i.e., in the Clan Ranald country.

Loch Monar—Monare 1542¹; G. Loch Mhonair; G. 'monar' means a trifle; a trifling thing; but the place-name is probably quite different. It applies primarily to the place; Loch Mhonair is the Loch of Monar, and Monar may be a Pictish name based on root of monadh, viz., men, high, and meaning 'the High Land.' Near it is Innis-lòicheil: Ir. lochall or lochull is explained as 'the plant called broomlime'; the o in the place-name is, however, long, and may be the old adjective lòch, black, which would give lòch-choille, Black-wood; Blackwood-haugh.

¹ In 1542 appears: "the waste lands of Monare, between the water of Gleneak on the north, the ridge of Laudovir on the south, the burn of Towmik and Inchelochill on the east, and the water of Bernis running into the water of Long on the west." Gleneak is Gleann-fhiodhaig in Contin; Laudovir I cannot identify; burn of Towmik is Allt-Toll-na muice, east of Loch Monar; the water of Bernis is still called Uisg' a' Bhearnais, water of the Cleft.

Beinn Dronaig—Probably from the root seen in G. droineach, ragged; for meaning cf. Beinn Féusaig.

Loch Cruoshie—G. Loch Cru'oisidh; Loch of the hard place, based on cruaidh, hard, with the extensions seen in Caolisidh.

An Ruigh breac—The dappled reach (O.S.M. Carn an Réidh bhric).

Loch Anna-G. Loch an aini'.

Creag nan Garrag (=garradh)—Rock of the dens; O.S.M. Creag na Cairge.

An Fhrith-ard—Freeard 1691, the small height; G. frith, small.

Càrn nan Dobhran-Otter-cairn.

Drochaid Cnoc-a-chrochaire — Hangman's Hill Bridge.

Apparently obsolete are:—Fadamine 1495, Fynimain 1527, Fineman 1548, Acheache 1495, Acheachy 1527, and Auchcroy 1548, 1607, Auchnacroy 1611, mentioned in connection with Fernaigbeg. The two merklands of Culthnok, Achnacloich, Blaregarwe, and Acheae appear in 1495 and 1527. With Achtertyre goes Achich 1548, Achiche 1607. Fuday (a Teiroung) 1627, Idiu 1691, Innershinak 1691, Auchowlosk 1633, Auchanloisk, Auchinleisk 1669, Auchalloch 1699.

LOCHCARRON.

Lochcarron—Loghcarn 1275 (Theiner Vet. Mon.); Lochcarryn 1474; G. Loch-carrann, from the river Carron, which enters the sea loch after a course through Glen-carron and Strath-carron. There are in Scotland some half-dozen or more rivers Carron, all with rough and rocky beds. The root is 'kars-,' rough, seen also in 'carraig,' a rock, and 'carn,' a heap of stones. Ptolemy's Carnonacæ, on the west coast of Ross, are the 'men of the cairns' or of 'the rough bounds.' On. the analogy of such Gaulish river names as Matrona, the primitive form of Carron, which is doubtless a Pictish word, would be Carsona; cf. Carseoli in Italy; and for Gaelic 'rr' arising from 'rs,' cf. Marr and the Italian tribe Marsi. But cf. also the G. words barr and earr.1 The old graveyard at the old parish church is Cladh a' Chlachain.

Kishorn—Kischernis 1464; Kissurine 1633; G. Cis-orn, Norse 'keis-horn,' bulky cape. Blaeu's Atlas put Combrich at the head of Loch Kishorn, confusing with Applecross.

Tornapreas—G. Treabhar nam preas, bush-stead. The English form is deceptive.

¹ A. Macbain's Gadic Dictionary.

- Courthill—Cnoc a' mhòid: the moot-hill in question is close to the north side of the burying-ground below Courthill House. Behind the house again is Cnoc na croiche, Gallowhill. At the burying-ground was a chapel called Seipeil Donnain, St Donan's Chapel.
- The Dun: quarter of Doun 1495, Doune 1633, near Cnoc na croiche, was evidently once a township. The hill-fort from which it took its name is still traceable, though much broken. G. Lag an Dùin, Hollow of the Fort.
- Ach-a-bhànaidh—Auchvanie 1633; probably based on bàn, white, yielding bànach, white place, or untilled field. (Also Achbane 1548, Davach of Achwanye 1583).
- Seafield—G. An rudha, the point; also Rudha Nòis; perhaps Rudha 'n òis, stream-mouth point; it is right opposite Russell Burn, on the other side of the loch.
- Sanachan—Tannachtan 1548; Safnachan, 1583; G. Samhnachan; G. samh, sorrel, with extensions; Little place of Sorrel.
- Arddarroch—Oak-promontory; south-east of it is Ardochdainn, Little Highfield.
- Achintraid Auchnatrait 1623, shore-field; cf. Balintraid in Kilmuir Easter. The stream which enters Loch Kishorn at this point is commonly called the Kishorn river; O.S.M., Amhainn Cuag a' Ghlinne.
- Goirtean na h-Airde—The small corn enclosure of the point.

- Camusdonn—Brown bay; Meall na h-àirde, hill of the promontory.
- Loch Reraig—G. Rèaraig, Norse 'reyrr-vík,' reed bay. There is another Reraig in Lochalsh. Rerok 1583.
- Eilean na beinne—Island of the peak. Beann is here used in its primary meaning.
- Ardnaniaskin—G. Aird an fhiasgain, mussel promontory.
- Strome—Strome Carranache 1495; Norse 'straumr,' a stream, current, race. There are Stròm mór, Stròm meadhonach, and Stròm Carranach.
- Bad a' chreamha—Clump of the wild garlic; behind Strome Castle.
- Slumbay—Slomba 1495; Slumba 1633; G. Slumba; probably Norse 'slaemr-vágr,' slim or small bay.
- Lochcarron Village, or Janetown, formerly Torr nan clar, Torr of the staves or boards. Referring to its change of name and improved houses, there is a local rhyme, ascribed to the Rev. Lachlan Mackenzie—

Faire faire, Torr-nan-clàr! Baile Séin' th' ort an drast, Chan 'eil tigh air an teid fàd [air teine], Nach bi similear air no dhà.

Out upon thee, Tornaclar!
Town of Jane thou now art called;
Not a house on which goes sod,
That has not chimneys one or two.

Behind Janetown is An Teanga Fhiadhaich, the wild tongue; a very rugged piece of land.

Achintee—Achintee, 1633; Achnanty (Blaeu); G. Achd an t-sithidh, as if from sitheadh, force; sith, an onset; ? 'Field of the blast'; cf. Achnasheen.

Eas an teampuill—Temple waterfall, a very fine and wild double fall, fifteen minutes' walk from Strathcarron Station. The 'temple' is said to have stood near it on the right bank of the burn, where there are some ruins. A further ecclesiastical trace is found in Alltan an t-sagairt, priest's burnlet, a little to the west, near Achintee. Both are no doubt to be connected with the Clachan at Lochcarron. Blaeu places Clachan Mulruy near Achintee, but west of it. The Temple fall is on the river of

Tao'udal, Englished Tweedle; the birch and fir copses fringing its banks are called 'doire Thao-udail,' copse of Taodail; ? Norse haga-dalr, pasture-field, with the usual prefixed t. The dale is of course on the lower reaches of the stream.

Attadale—? N. at-dalr, fight dale; the Norsemen were fond of horse-fights, hesta-at, and this fine level strath would have been a suitable place for that purpose; cf. Attadale in Applecross.

Camallt-Bent burn.

Strathan-Little strath.

Immer—G. An t-iomaire, the rig, or ridge of land; also Carn an iomair, Cairn of the ridge.

Cnoc nam mult-Wedder hill.

Coulags—G. Na Cùileagan, the little nooks, or back places. Sgardan nan Cùileag, Scree of the little nooks, is a brae on the road near.

- Balnacra—G. Beul ath nan cra, Ford-mouth of the cruives.
- Arinackaig—Arimachlag 1543; G. Airigh-neacaig; 'neacaig' looks like the genitive of Neachday, feminine of Neachdan, Nectan.
- Loch Dughall—L. Dowill (Blaeu); Dougald's loch-Achnashelloch Auchinsellach 1584; Auchnashelloch 1633—Willowfield.
- River Lair, Coire Laire, and Farm of Lair: from Lar in the sense of a low place, bottom.
- Gorstan—G. an Goirtean fraoich, the small corn enclosure among the heather.
- Lon Coire Chrùbaidh—Moist flat of the bent corry.
- Loch Sgamhain—'Sgamhan' means (1) lungs or lights, (2) corn or hay built up in a barn. Local authority connects the name of the loch with the former: when the water-horse devoured a man, the victim's lungs or liver usually floated to the shore. But the more peaceful alternative is preferable.
- Beinn Féusaig.—Beard-hill; it is bare on one side, and has long heather on the other.
- Coulin, Loch Coulin, River Coulin Coullin 1633; G. Cùlainn ('u' strongly nasal). The word can hardly be other than a locative of 'conlann,' meaning either 'high enclosure' ('kunos.' high), or 'collection of enclosures' ('con,

^{1 &}quot;Coulin (or Connlin) is from Connlach, a Fingalian hero, who was buried on a promontory in the loch. The site of his grave is still pointed out "---Mr J. H. Dixon's Gairloch.

together). 'Lann,' enclosure, is found alone, as An loinn, the enclosure; and in composition as An garbhlainn, near Loch Ruthven (Inverness), which appears on the O.S. map as Caroline. The Kinlochewe tenants of old had their shielings where Coulin Lodge now stands. The old name of the spot is still remembered, and appears in the couplet—

Cumain is snàthain is im'ideil ¹ Ceithir thimchioll Lùb Theamradail.

Milk pails and threads and coverings All round the bend of Temradal.

Teamradal, N. Timbr-dalr, timber-dale.

Torran cuilinn—Holly knoll; at the east end of Loch Coulin.

Loch Clair—G. Loch Clair, loch of the level place.

Loch a' Bharranaich (O.S.M. Loch Maireannach), Loch of 'barranach,' very long and strong grass with broad leaves like corn, growing in lochs. Fionnaltan, Whiteburns, is at its head; Lochan an iasgaich, lochlet of (good) fishing; Lochan gobhlach, forked lochlet (has a fork at either end).

Sgurr Ruadh (3141)—Red peak; Maol cheann dearg (accented on 'cheann') (3060), red-headed brow; Ruadh stac (2919), red 'stack,' or steep hill, are all of the red Torridon rock. Na cinn liath, the grey heads, are quartzite. Carn breac, spotted cairn; Fuar tholl, cold hole; Cnoc na

¹ Im'ideal; this was a vessel for carrying cream and milk home from the shielings. Its mouth was covered with a piece of skin (called in the Reay country iolaman), tied below the brim with thread (snathan). The word is doubtless imbhuideal.—Rev. C. M. Robertson.

h-àthan, kiln-hill; Torr na h-iolaire, eagle torr; Glas bheinn, green hill.

Blaad—Bleyat, 1548; Blaad 1633; G. Blathaid; O. Ir. bla, glossed faithche, a green; blà, a place, glossed baile (both apparently the same word); with the suffix seen in Bial-id, Caol-id, &c. 'Place of the green.' The place is noted for its pasture.

New Kelso—G. Eadar dha Charrainn, between two Carrons. The river Carron makes a large bend round it. Edira-carrain, Blaeu.

Dail Mhàrtuinn—Delmartyne 1633; Martin's dale, marching with Balnacra.

Dail Charmaig-Cormac's dale.

Revochan—Where the smithy is, a mile west of New Kelso. Ruboachane 1546; G. Ruigh-Bhuadhchain; near it is Abhainn Bhuadhchaig (O.S.M. Abhainn Bhuidheach); also Buadhchaig; Buadhchain is genitive of Buadhchan, probably Buadh-ach-an, place of victory, or place of virtue (i.e., efficacy); Buadhchaig is merely a variant with feminine termination. The 'virtue' may have been in the place itself, i.e., in producing herbs of worth; or in the water of its river. Abhainn Bhuadhchaig, however, means 'River of Buadhchag,' the inference being that Buadhchag is primarily the name of the place, not of the river. Cf. however Ir. river name Buaidnech.

Tullich—G. an Tulaich, the hillock; but of old an Tulchainn.

Brecklach-G. a' Bhraclach, the dappled place.

Coire Fionnarach—May be a formation from fionnar, cool (Ir. fionn-fhuar, white-cold), or it may come directly from fionn, white; cf. ruadh'-rach, from ruadh, red; 'Cool Corry,' or 'Corry of the white places (or white water).' The river from Loch Coire Fionnaraich is Fionn Abhainn, white river, from the clearness of its water. About midway between the loch and Allt nan Ceapairean is Clach nan Con Fionn, Stone of the White Dogs; a tapering stone about 10 feet bigh, to which local legend says the hero Fionn used to fasten his dogs. It is all worn by their chains. Probably a trysting place for hunters and their dog-men.

Allt an ruigh' shleaghaich—(O.S M. Allt reidh sleighich). Cf. Slioch in Gairloch. It rises in

Mòin' a' Chrèathair, sieve moss.

Allt Doir-ithigean—West of Cnoc na h-àthan; obscure; perhaps contains a proper name.

Allt a' Chonais—Burn of Coneas; G. an Conais; this was a homestead by the burn. For Coneas cf. Coneas in Kiltearn, and na Coineasan, in English 'the Rockies,' a series of pools and falls in the Gruinard River.

Coire Liridh—Liridh is doubtless connected with G. Lirean, meaning the green slimy stuff that forms in quiet water; cf. the Līris, a river of Italy; Līriope, a fountain nymph. Līridh is probably a Pictish stream name, primitive Līrios; root lī, smooth, polished, seen in Lat. limo, polish; G. liobh; cf. Glenlyon, G. Lī'un, primitive Līvona.

- Sgùrr nam Feartag—'Peak of the sea-pinks,' which grow there (O.S.M. Sgùrr na Fiantag). From it comes Coire Bhànaidh, cf. Achvanie.
- Eagon (2260)—A hill; probably a formation from eag, a notch; 'Place of the Notch, or, of Notches."
- Moruisg (3026)—G. Mórusg; first part is mór, great, the strong accent on which has reduced the second part to obscurity.
- Poll Druineachain—On the stream that twice crosses the Dingwall road, near the junction with it of the road from Strathcarron Station. The more easterly of the bridges is Drochaid Poll Druineachain; the other is Drochaid na h-Uamhach, Cave-Bridge. Between that and the head of the loch is Cladh nan Druineach, Burial-place of the? Druids, where cists are said to have been found.
- Peitneane 1563—Now obsolete, shows Pictish influence. There is still *Pitalmit* in Glenelg, G. Bail' an Ailm.

APPLECROSS.

Applecross-"Malruba fundavit ecclesiam Aporcrosan 673" (Tighernac's Annals). This is also the form which occurs in the Aberdeen Breviary; but Ablecross 1275 (Theiner Vet. Mon.). The old forms show the meaning to be 'estuary of the Crosan,' and the best native authority available to me gave the name of the Applecross river as Abhainn Crosan. There is also a field by the river side known as Crosan, and entered under that name in the valuation roll. Crosan may be a genuine old river name, Crosona, with which cf. the River Crosa, now Creuse, a tributary of the Vienne, which again is a tributary of the Loire.1 The parish, however, in Gaelic, is always spoken of as 'a' Chomraich,' the girth, from the right of sanctuary, extending, it is said, for six miles in all directions, possessed by the monastery founded by Malruba. 'In Applecross' is idiomatically 'air [not anns] a' Chomraich." The minister of Applecross is, however, not 'Ministir na Comraich," but, logically enough, 'Ministir a' Chlachain' (Minister of the Clachan), and the hill behind the church and

¹ The usual explanation of Crosan is "Place of Crosses." This would, of course, imply that the name was given subsequent to the arrival of the Christian settlers, a rather difficult supposition in view of the Pictish 'aber.' The word is more likely to be Pictish throughout.

manse is Beinn a' Chlachain, the 'clachan' denoting primarily the cell or the church of stone used by the early missionaries. Ecclesiastically there is no spot in Ross, nor, indeed, with the exception of Iona, in Scotland, more venerable than the churchyard of Applecross, which contains, according to Dr Reeves, the site of that monastic settlement which was founded by Malruba, and from which he laboured as the Apostle of the North. Malruba's grave is still pointed out, marked by two low round pillar stones, and within a yard or two of the spot so marked there was excavated, in the incumbency of the late minister, what appears from the present indications to have been a cist burial. Nor has the belief, mentioned by Dr Reeves, died out, that the possession of some earth from the saint's tomb ensures safety in travelling, and a return to Applecross. The sculptured stone on the left as one enters the graveyard, known as 'Clach Ruairidh mhóir Mhic Caoigean,' has been described by Dr Reeves; but he did not see the beautifully carved fragments of a cross shaft which are built into the wall of the small chapellike building at the east side, showing spiral, fret, and interlaced ornament.

It is said that when the present church was built several carved stones were buried under the gravel path near the south wall.

The Strath of Applecross is 'Srath Maol-chaluim'—Strath of Malcolm. This, which is

the name given by the oldest inhabitants, is being corrupted into 'Srath Maor-chaluim,' or, worse still, 'Cul-chaluim.'

The holy well by the roadside, west of Applecross House, is unfortunately nameless. Near it are the four trees in the form of an oblong, which, with a (supposed) crab-apple tree in the centre, were absurdly propounded as the origin of the name Applecross. This is the supposed site of Malruba's cell, and is called Lagan na Comraich, the little hollow of the sanctuary.

Rudha nan Uamhag—Promontory of the hollows, or the small caves, the most southerly point of Applecross; named from

Uags—G. Na h-Uamhagan, the hollows. It is a tiny township.

Toscaig—Toskag 1662; G. Toghscaig (close o); 't-hauga-skiki,' how-strip; 'hauga,' a cairn, barrow, how. There is also Abhainn Thoghscaig, the river of Toscaig, and Loch Thoghscaig, the loch of Toscaig.

Coillegillie-G. Coille-ghillidh, Gilli's wood.

An Airde Bhàn—The white promontory; also Sròn na h-àirde bhàn, nose of the same.

Culduie—G. Cuil-duibh (locative), the black nook.

Am Poll Creadhaich (O.S.M. Poll creadha)—Clay pool.

Camusterach — G. Camas-teirach; am Macan earach, north of it, on the shore, is a rock column. Probably Camas(t)-earach, Easter bay, with developed t; cf. an dràst for an tràth-s'.

Camusteel—G. Camas-teile; ? Linden Bay, from G. teile, borrowed from Latin tilia, a linden tree.

Milton—G. Bail' a' mhuilinn; also Loch a' mhuilinn.

An Fhaoilinn—The beach-field, opposite the manse of Applecross. Behind it is Cadha na Faoilinn, pass of the 'faoilinn.'

Applecross Mains—Of old Borrodale, from N. borgr, a burg or stronghold, and dalr, a dale; 'Fort-dale'; Gaelic curiously accents the second syllable, which suggests that some third element, e.g. á, river, has to be reckoned with. Near this appears to have been Sardale, muddy dale. A third Norse name in dale is Coire Sgamadail, Corry of Scamadale, from N. Skam-dalr, Short-dale. It is west from Coire nan àradh, Ladder Corry. Langwell, Longfield.

Hartfield—G. Coille-mhùiridh, wood of the bulwark; mùrach, place of the mùr, or rampart, bulwark, which here would serve to keep the river to its channel. A local song has 'Coille-mhùiridh da thaobh na h-aibhn''—on both sides of the river. DrRee ves takes it to be 'Coille Mhourie,' Malruba's wood, but accent and quantity combine to make this impossible. Near the keeper's house is a pool called *Poll a' bhior* or a' Bhior-pholl; bior is an old Ir. word glossed 'water' and 'well'; 'Well-pool.'

An t-allt Mor, big burn, comes down opposite. Its head branches are Allt a' chùirn dheirg, from Carn

Dearg, Red Cairn (2119), and An t-allt grànda, ugly burn.

Maol an uillt mhòir-Bare hill of the big burn.

Coire Attadale—Corry of Attadale. Attadale seems to have been the Norse name of what is now called Srath-Mhaol-Chaluim. It is a very wild corry, branching off at right angles from the head of Srath-Maol-Chaluim. G. Coire Atadail; cf. Attadale, in Lochcarron.

An Crua'ruigh—Hard slope, west of the manse. Rudha na guaille—Shoulder-promontory; also Allt

na guaille.

Allt na mucarachd—Burn of the piggery.

Allt Tausamhaig (O.S.M. Allt sabhsach)—Norse 't-hausa-vík,' skull bay.

Cruinn-leum, the round leap, is a narrow, rounded bay; cf. the common Cuing-leum, narrow leap, in English Coylum.

Sand-G. 'sannd,' Norse 'sand.' Behind it is

Am meall gaineamhach-Sandy hill.

Salachar (final 'a' open), on a small burn; an extension of 'sailech,' willow; with meaning 'place of willows'; cf. Croch-ar, place of the gallows; also the common Sallachy. There are, I am told, no willows now.

Ard na claise moire—Point of the big gully.

Lonban—G. An Lòn bàn, white damp meadow; near it are Rudha na mòine, peat point; and Allt na mòine, peat burn. Near Lonban is a cave on the sea shore called an Eiginn (é), perhaps meaning 'the place of resort in danger.'

Calnakil—Culnakle 1662—Harbour of the cell; an old church name. G. Cal na cille.

Cùaig—Norse 'kúa-vik,' cow bay; the bay is now 'òb Chùaig.' There are, besides the bay and township, rudha Chùaig, abhainn Chùaig (the latter from Loch gaineamhach), and eilean Chùaig.

Rudha na fearna-Alder point.

Ob na h-Uamha — Cave bay; also Creag na h-Uamha, rock of the cave. The cave in question is on the east side of the headland, facing the north-eastern bight of Ob na h-Uamha, and is called an Uaimh Shiannta, the charmed or tabooed cave. The most northerly point of Applecross, Sròn an Iarruinn, Iron point, wrongly given on the O.S.M. as Rudha na h-Uamha, which latter name belongs to the headland that projects north-westward into Ob na h-Uamha.

Fearnmore and Fearnbeg—"The Farnacks Litill and Meikil" (Ret.): big and little Fearn; from 'fearna,' alder. The two places are commonly called na Fearnan.

Faingmore, and Roinn an fhaing mhòir—Big fank and big fank point.

Rudh' a' chamais ruaidh-Red bay point.

Sgeir an eòin (O.S.M., Sgeir neonach)—Bird skerry.

Airigh nan Cruineachd (O.S.M., Arrin-a-chruinach)—'Cruineachd,' wheat, as the writer of the
Old. Stat. Acc. saw, is out of the question; and
we can hardly escape the conclusion that here we
have to do with the Cruithne, the Gaelic name of

the Picts. Cf. An Carnan Cruineachd, in Kintail. The Old Stat. Acc. says "Arenacrionuic, literally, sheiling of wheat, is clearly a corruption of 'arenan Druinich,' of the Druids," which is still the popular notion. There is another place of this name near Scourie.

Camas an eilein—Island bay; the island is An garbh eilean, the rough island, called in O.S.M. Eilean mór. Further on is Glas sgeir, grey skerry.

Kenmore—G. a' Cheannmhor; ceannmhor (Ir. cend-mór or cendmár) means 'big-headed'; cf. ceanndearg, red-headed. This adjective seems to be here used as a noun fem. The G. of Kenmore in Perthshire is the same, and both are accented on the first syllable. Sròn na Ceannmhoir, Kenmore Point.

Loch Cràiceach, or Loch a' chràicich (O.S.M., Loch Creageach)—'Cràiceach' or 'cròiceach' means (1) rising into foam; (2) full of cast seaweed (H.S.D.); and the latter meaning suits very well here. At the head of the loch is an Cràiceach, the place where the sea-weed collects.

Ardheslaig—? Ardestag 1662; G. Ard-heisleag; Norse 'hesla-vík,' hazel bay; thus, with Gaelic 'àrd' prefixed, meaning point of the hazel bay.

Sròn a' mhàis—Point of the buttock; màs Airdheisleig and màs Diabaig or màs na h-Araird opposite it, two great ice-smoothed and rounded rocky promontories, are known as An dà mhàs, the two buttocks.

Ob na h-acairseid—Bay of the anchorage; a narrow cleft in the eastern side of Ardheslaig.

Inverbane—G. an In'ir-ban, white estuary; the outlet of the Abhainn Dhubh from Loch Lundie.

Rhurdin-Seal point.

Doire-aonar—Lonely copse; and Ceann locha, loch head, at head of Loch Shieldaig.

Shieldaig—G. Sildeag, Norse 'sild-vik,' herring bay; the herrings are not now as numerous as they were. There is another Shieldaig in Gairloch. In Shieldaig Bay is Erlean Shildeig, with Clach na h-Annaid, Stone of the mother-church, facing the village, the name of a mass of rock which fell from the cliff above, and said to be modern. Behind the village is Gascan, G. an Gasgan, the little tail, extremity; applied to a place where a plateau ends in an acute angle and narrows down to the vanishing point; cf. Gask. On the north side of Ben Shieldaig is Creag Challdris, or rather Challdarais, rock of the gloomy hazel wood; G. call, hazel, and dubhras. a dark wood. An Corran, the Point.

Bail' a' Mhinistir—Minister's town; Camas an leum, Bay of the leap; Camas ruadh, Red bay; all on east side of Loch Shieldaig.

Badcall—Hazel-chump; inside the narrows (O.S.M., Badcallda).

Casaig—On east side of Loch Shieldaig, is a perpendicular rock; from cas, steep, 'the little steep one.'

Eilean a' chaoil—Strait isle, at entrance to Loch Torridon.

- Doir' a' chlaiginn—Skull copse; the 'claigionn' is an ice-rounded hill.
- Ob 'mheallaidh—Deceitful bay; it is dangerous owing to large boulders. Its south-west angle is Camas dà Phàidein, Bay of two Patons or Patricks.

Camas a' chlàrsair—Harper's bay.

- Balgy—Balgy 1624; G. Balgaidh; a township near the mouth of the river Balgy, from Loch Damh; 'bubbly stream.' Cf. Strathbogy, G. Srathbhalgaidh. Balgy is a fairly common stream name.
- Badan Vugie (Mhùgaidh)—As the article is not prefixed, the second part is probably a proper name; perhaps Mungo's little clump.
- Ob gorm beag and Ob gorm mor—Little and big green bay; two pretty inlets, near Dubh-airde (Duart), black point.
- Camas Drol—Rather Camas Trol; the burn falling into it rises in *Coire Rol*, and is called *Allt Coire Rol*; G. rol, a roaring noise; the burn runs a very steep course over numerous boulders. The name of the bay, Camas Trol, probably contains the same word with t developed between s and r.
- Annat—G. an Annaid, 'the mother church,' with an ancient grave-yard and chapel; dedication unknown. Behind it is Beinn na h-Eaglaise, Church-hill.
- An t-Ath Darach—The oak ford; below Annat Bridge.

Loch Neimhe—(O.S.M. Loch nam Fiadh); from its situation can hardly be connected with neimhidh, seen in Dalnavie, &c. Lhuyd gives neimh, brightness (dealradh), which would give good sense: 'Gleaming Loch'; cf. Loch Loyne. From it comes

Abhainn Tràill—Cf. Poll Tràill, Monar; this rather obscure name may be from traill, a trough (Lhuyd), a loan from Lat. trulla. 'Trough pool' is good sense, nor is 'Trough river' inappropriate.

Torridon—Torvirtayne 1464; Torrerdone 1584; G. Toir(bh)eartan; cf. Ir. tairbhert, to transfer, carry over, the infinitive of tairbrim; this would give the meaning of 'Place of transference,' with reference to the portage from the head of Loch Torridon through Glen Torridon to Loch Maree. It can hardly come direct from G. tairbeart, a portage, as the b of 'tairbeart' never aspirates. The name applies specially to the strip of land at the head of the loch.

Liathach (3456), pronounced Liathghach, the gh developing naturally; 'the hoary place.' The name is more appropriate to Beinn Eighe, which, except for the deep gash separating the two, is a continuation of Liathach towards Kinlochewe, and, enveloped in hoary gray screes, forms a striking contrast to the ruddy tiers and buttresses of its neighbour. A common derivation is Liaghach, place of the ladle or ladles, but this seems merely absurd. An Rathan, 'the pulley,' designates two jagged stumps of rock near the

top of the mountain, and seen from the sky-line from the head of Loch Torridon. 'Rathan' is the local name for the grooved pulley at the end of the spindle of a spinning wheel which receives the driving cord. Another place-name at Torridon contains the word. The ridge falling eastwards from the highest point of Ben Alligin is deeply notched three times, so that it presents a serrated outline of three peaks and notches, and these are named na Rathanan, 'the pulleys.'

Liathach 's a mac air a muin. Liathach with her son on her back.

Spidean a' Choire Léith, Pinnacle of the gray corry, is the highest peak of Liathach.

Sgorr a' Chadail-Sleep scaur.

Fasag—G. Am fasag, a hardened form of the O. Gael. 'fasadh,' a dwelling; cf. An Cromfhasag (Cromasag), near Kinlochewe; Fasnakyle, Fassiefern, Dochanassie, the Perthshire Foss, Teanassie, etc.

Am ploc, or Ploc an Doire—The lump, or lump of the grove, a small rounded projection with narrow neck extending into the loch. It has an arrangement of stone seats, once used for open air services. Cf. Plockton.

Coire mhic Cròmuil, also Coire mhic Nòbuill.

Corrivicromble 1793; Corrivicknobill 1633, 1672,

Corrivicknoble 1668, 1672, 1741; these forms go
to prove Coire mhic Nòbuill to be the older form
of the name. MacNoble was a common surname,
though now only Noble.

- Beinn Dearg (2995)—Red Hill; west of which is Beinn Ailiginn (3232)—Ben of Alligin; there is also the township of Alligin and
- Inveralligin G. Inbhir-àiliginn, which proves Alligin to be a stream name. It is usually connected with àilleag, a jewel, a pretty woman, which may possibly be correct; but the single *l* in àiliginn is a serious difficulty.
- An t-Alltan Labhar—The loud little burn, from Loch na Béiste, the Monster's Loch. O.S.M. Allt Lair.
- An Lagaidh dhubh (O.S.M., Lagan dubh)—The black hollow, a patch of land among the rocks, facing seawards. North of it is
- Port Laire—Port of Lair; Lair is the name of the place, meaning probably here 'low place.'
- An Araird—The Fore-headland; G. air, aird; cf. Urard at Killiecrankie, at the junction of Tummel and Garry.
- Creag nan caolan—Gut-rock, between Araird and Port Lair, so called from pegmatite veins in it.
- Diabaig Norse 'djúp-vík,' deep bay; cf. the numerous Dibidales. The bay itself is deep, and is surrounded by hills. Its remoteness and security are indicated by the saying—"'S fhada bho 'n lagh Diabaig, 's fhaide na sin sios Mealabhaig"—Far from the law is Diabaig, yet farther is Melvaig. "A far cry to Lochow."

We shall now take the principal names of the interior of Applecross, which have not yet been mentioned.

A' Bhinn Bhàn (2936)—The white hill; the highest in Applecross proper.

The corries on the north side of A' Bhinn Bhàn are—Coire Each, Horse corry; Coire na Feòla, Flesh corry; Coire na Poite, Caldron corry; Coire an Fhamhair, Giant's corry; all magnificent corries.

Sgùrr a' Chaorachain (2539)—(O.S.M., Sgorr na Caorach). Based on 'caoir,' a blaze of fire, with the secondary meaning of torrent. The mountain is extremely steep on the Kishorn side.

Meall Aoghaireachaidh (O.S.M., Meall an fhireachan)—'Hill of shepherding.' It is N.E. of Beinn a' Chlachain, and marks the spot where the green plain of Srath Maol-chaluim changes into the bleak uplands of Applecross. Near it is Meall nan doireachan, hill of the copses.

Eas nan cuinneag—Waterfall of the buckets, in a dangerous gorge beside the path at the head of Applecross Glen. The buckets are pot-holes. Cf. Carn Cuinneag, in Rosskeen.

Fuaid, or an Fhuaid (O.S.M. Meall na h-uaidne)—
'Fuat' appears in the Lecan glossary as 'bier.'
There is a Sliabh Fuait in Ireland.

At its foot, not far from the path, is Uamh an righ, the king's cave.

Cròic bheinn-Antler-hill.

Staonag—The bent or crooked hill, E. of Loch Lundie; a fem. diminutive from staon, bent.

Loch Lundie—G. Loch Lunndaidh, a Pictish name; v. Maoil Lunndaidh, Contin.

- Loch Gobach (O.S.M. Loch Ceòpach)—Snouted loch.
- Loch na maola fraochaich (O.S.M. Loch Meall an fhraoich)—Loch of the heathery brow.
- Loch na h-oidhche (O.S.M. Loch na h-eangaich)— Night loch. The name is common, and is applied to lochs that fish best at night. It is near the bigger of the two lochs Gaineamheach.
- Coire nan àradh ('dh' hardened to 'g')—O.S.M. Coire nam faràdh; ladder corry. Through it there was once, before the Bealach road was formed, a ladder-like path ascending by tiers of steps in the rocky face.
- Bealach an t-suidhe—Pass of sitting or resting; the route of pedestrians between Applecross and Shieldaig.
- Am Bealach—The gap or pass, or Bealach nam Bò, Pass of Kine, is the name of that remarkable road, rising among barren rocks and frowning precipices to a height of 2054 feet, which affords the only means of entrance to Applecross by land.
- Loch an loin—Loch of the damp meadow. It is really part of the larger
- Loch Coultrie—G. Loch Caoltraidh, Loch of the narrow place, an extension of 'caol,' narrow, with developed 't'; 'caolt-ar-adh.' Cf. 'bog-ar-adh.'; Kildary. Caoltraidh is at the south end of the loch.
- Loch Damh and Beinn Damh—Stag loch and hill. Beinn Damh gives its name to the deer forest. Also Doire Damh, Stag thicket.

- Srath a' Bhàthaich—Byre-strath, opening on to Loch Damh. Cf. Strathvaich, in Contin. Na Mulcanan, innumerable hillocks filling part of Strathvaich, exactly resembling the Coire Ceud Chnoc formation in Glen Torridon. Mulcan is used in common speech as equivalent to bucaid, a pustule; hence na mulcanan means the little mounds.
- Loch Dùghall—Dougald's Loch, in Glen Shieldaig.

 Sgùrr na bana-mhorair—The Lady's scaur; the lady was placed on the top of it by her cruel lord. and fed with shell-fish. The shells may still be seen!
- Loch Uaill—Proud loch; above it is Meall Loch Uaill, in O.S.M. Meall a' Ghuail, Coal or Charcoal hill—a very natural mistake, which is corrected with certainty only from the name of the loch.
- Na Botagan and Creag nam Botag—There are three little flats, terraced one above the other, at the foot of the rock (creag). The natives assert the meaning to be 'the little flats'; but bota locally means a wet or soft channel in a peat moss. Cf. Bottacks at Achterneed.
- Loch na(m) Frianach—Loch of the place of roots; also Cadha na' Frianach, Path of the same; cf. Sròn na Frianaich in Contin.
- Airigh nan Druineach—Shieling of the ? Druids; cf. Càrn nan seachd Druineachan in Glenfintaig, and Poll Druineachan, etc., in Lochcarron.
- Loch an Turaraich—(O.S.M., Loch an Treudaich), also *Creag an Turaraich*, Loch and Rock of the rumbling or rattling noise.

- Rassal—Rassor 1583; Rassoll 1633; G. Rasal; N. hross-völlr, Horse-field; cf. Rossal in Sutherland.
- Russel Ressor 1583; G. Riseail; N. hryssa-völlr, Mare-field.
- Aridrishaig G. an airigh dhriseach, thorny shieling.
- **Orowlin Islands**—G. Crólaig, but also Crólainn; An Linne Chrólaigeach, the pool of Crowlin, between these islands and Scalpay.
- Coire Ceud Chnoc—Corry of a hundred knolls, on the road between Kinlochewe and Torridon. The corry is literally packed with small rounded hillocks, a formation seen often elsewhere in the Highlands, but nowhere perhaps in such perfection. Cf. Na Mulcanan.
- Allt nan Corp—A tributary of Abhainn Tràill; Burn of the Bodies, to wit, bodies of clay, placed there for evil purposes of magic.
- Cadha nan Sgadan—The part of the path leading to Strathcarron on the slopes of Meall Loch Uaill. "Path of the herrings"; cf. Creachann nan Sgadan.
- Sgeir an t-Salainn—Skerry of the salt. A rock, uncovered at low water only, where formerly, it is said, the fat of seals and porpoises used to be melted down.
- Port an t-Saoir—Wright's haven.
- Torr Fhionnlaidh—Finlay's rock, where a Kintail man, Finlay Macrae, who hanged himself, is buried.
- Creag Raonailt—Rachel's rock; N. Ragnhildr,

Còs Dubh Bean a' Ghranndaich—The black nook of Grant's wife; where the original owner of the famed Annat skull drowned herself.

Carn an t-Suidhe—Cairn of the sitting, about half a mile west of Ben Damph Lodge, said by local tradition to have been a resting-place of Malruba's

body on its way to Applecross.

Port 'ic-ghille-Chaluim Rarsaidh-The landing place of Macgilliecallum of Raasay. This is the little bay where the Hon. Capt. Lionel F. King-Noel's boathouse is. There seems to have been a skirmish here once with the Raasay men. Annat man, whose son and house had been burnt by the Raasay band, is said to have performed some destructive archery practice from Sgeir na Saighid, killing a whole boat-load by himself!

Am Mol Mor-The great shingle bank, between Annat and mouth of Torridon river. Also called

Faoilinn na h-Annaite, sea beach of Annat.

Na Campaichean—The Camps; two narrow dells running from Port an t-Seobhaic, Hawk's port, and Ob na Caillich, Old Woman's Bay (or Nun's Bay). This bay is also called an t-ob Làghaich,

the muddy bay (for làthaich).

Cadha na Mine, path of the meal, is to be taken along with Glac dhubh a' Chàis, the dark hollow of the cheese, and Bac nan Cisteachan, the ridge of the chests, all just above Annat. After the Rebellion of 1745 a Government vessel entered Loch Torridon, and the people, though they are said to have been neutral, thought it wise to remove themselves and their gear from harm's way. Hence these names.

Airigh nam Bàrd-Shieling of the Bards, possibly

of the meadows; but it is high up.

Tunna Beag—The little cask, a small rock on Sàil na Beinne Bige, a spur of Ben Damh, from which a spring rises, making a noise as of water working about in a cask.

Garaidh nam Broc-The badgers' den.

Toll nam Biast—Hole of the monsters, also Spidean and Stùc Toll nam Biast on Ben Damh.

Allt an Turaraich — This burn makes a great rumbling noise.

Creag an Dath-The dyeing rock.

Criathrach Buidhe — The yellow marsh, from criathar, a sieve; hence a boggy place.

Gob nan Uisgeachan—The point (beak) between the waters; a confluence.

Achadh Cul-a-mhill—The flat field at the back of the hill; at Lochan Neimhe; the reputed scene of a battle between the Macleods and the Mackenzies.

Spuic nighean Thormaid—The peak of Norman's daughter.

Meall Gorm or Green Dasses—A steep green pass on Ruadh-stac. The latter name, which is regularly used, was given by Lowland shepherds; dass means a hayrick.

Loch na Cabhaig—Loch of the hurry; it lies in a hollow where the wind is always unsteady, and blows the water from side to side.

- Leathad an aon Bhothain—The slope of the one bothy.
- Meall na Teanga Fhiadhaich—The hill of the wild point.
- The Stirrup Mark—A peculiar mark on the S.E. slope of Ben Damh below the high top, and a well-known landmark.
- Doire-mhaol-laothaich—Under Liathach by the roadside; also called *Doirbhe-la(gh)aich*, popularly said to be for *Doire Bheul Bhaothaich*. A curiosity of uncertainty.
- **Doire nam Fuaran**—Derrinafoiran 1668; Springcopse.
- An Doirneag—'The little pebbly one,' a field containing many rounded pebbles, at the N.W. end of an Fhaoilinn, the beach-field, which latter is next the shore between Torridon Mains and the 'Ploc.'
- Mormhoich a' Choire—Sea plain of the Corry, west of mouth of Corry River.

GAIRLOCH.

- Gairloch—Gerloth 1275, Garloch 1574; G. an Gearr-loch, the Short Loch; cf. Gareloch. A well by the roadside at the mouth of Abhainn Ghlas, Gray River, is affirmed to have been the original Gairloch.
- Dibaig—Debak 1638; G. Diabaig; N. djúp-vík, deep bay. Oirthir Dhiabaig, Coast of Dibaig.
- Craig—G. a' Chreag, or Creag Ruigh Mhorgain; the Rock, or the Rock of Morgan's slope. Morgan is a Pictish name; Old British, Morcant, 'seabright;' Gaulish Moricantos. The Craig river runs through Bràigh-Thaithisgil, upper part of Taisgil. In Taithisgil the latter part is N. gil, a ravine; the first part is perhaps genitive of haf, sea, with prefixed t, giving t-hafs-gil, sea-ravine.
- Allt, Meall and Loch na h-Uamhach—Burn, Hill and Loch of the Cave. Between the burn and Allt na Criche, Boundary Burn, is a stone pillar called An Nighean Liath, the gray girl. Near the mouth of the little burn is Oirthir an Rudha, Coast of the point, off which is Sgeir an Trithinn, Trinity Skerry, a rock in the sea with three humps.
- Allt Saraig—Burn of Saraig; N. saur-vík, mud-bay. Red Point—G. an Rudha dearg; but sometimes called an Rudha lachdunn, the dun or swarthy point.

Port an Fhaithir Mhòir—Harbour of the great shelving slope. Faithir, a sharp slope with a flat place at top, is in very common use in Gairloch and Lochbroom; ? Ir. fachair, a shelf in a cliff; cf. Foyers, Inverness, G. Foithir, the same word.¹ On the West Coast faithir is applied typically to the steep slope between the old raised beach, about 30 feet high, and the present shore. The north-west point of this peninsula is a' Chreag Luathann, Rock of Ashes, with a peculiar genitive form, seen also in Cnoc na h-àthan (single n) in Lochcarron; Tom na h-àthainn, Strathnairn; Mullach na h-Eagann (eag, a notch), the highest point of Ben Alligin.

Bailesios—G. am Baile Shios, the Lower township, as opposed to am Baile Shuas, the Upper town-

ship.

Allt a' Chaol-doire—Burn of the narrow copse.

An Tarbh—The Bull, primarily the name of a knoll, but extended to designate the coastland from Bailesios to Erradale.

South Erradale — Erredell 1638; G. Eàrradal Shuas or Eàrradal a Deas; N. eyrar-dalr, gravelbeach dale. Great banks of gravel extend from here to Bailesios.

Allt Uamh a' Chléibh—Burn of the Creel-cave; also Creag Uamh a' Chléibh and Achadh Uamh a' Chléibh, Rock and Field of the same.

An t-Seòlaid—A skerry north of the mouth of Abhainn Ruadh, Red river. There is another

¹ Foyers is the name of the place; the famous fall is in G. Eas na Smhid, Fall of Smoke, i.e., spray.

Seòlaid near Fearnmore, Applecross. Based on seòl, sail, with extension as in Bial-id; Place of sailing, i.e., requiring careful navigation; or, Sailing mark. On the shore adjacent are am Faithir Mór and am Faithir Beag, the big and the little shelving declivities.

Openham—G. na h-òbainean, the little bays; G.

òb, borrowed from N. hóp.

Creagan na Mi-chomhairle—Little rock of bad counsel. Two men quarrelled and fought here. One wished to stop fighting, but the other would not, and both were killed.

Cnoc nan Carrachan-Hill of wild liquorice.

Sròin a' Charr—Nose of the projecting rock; cf. Carr Rock in Kintail.

Camas nam Ploc-Bay of the lumpish promontories.

Uamh Fhreacadain-Cave of the watch.

An Camas Raintich—Fern Bay; by-form of raineach.

An Sguman—The stack; the northernmost point west of Port Henderson.

Port Henderson—Called by natives Portigil, N. port-gil, gate-gully; by others Port an Sgùmain, Haven of the Stack.

A' Chathair Dhubh—The black fairy knoll; between the above and Loch nan Eun, Bird Loch. N.E. of Port Henderson is Cnoc an Sgàth, Hill of the fright.

Sron nam Mult—Nose or point of the wedders; Na Muilt, the wedders, are three skerries that appear at ebb off the coast.

- Badantionail—G. Bad an Inneil; Clump of the tackle, or instrument.
- Badachro—G. Bad a' Chròtha, Clump of the Fold. Also Caolas, Meall, Abhainn, Eas and Loch Bad a' Chròtha, Sound, Hill, River, Waterfall, and Loch of the same.
- An Uidh—The outlet to the sea of Loch Bad na h-Achlaise, Loch of the arm-pit; achlais is very common in place-names.
- An Caochan Fearna—The alder brooklet; caochan, from caoch, blind, denotes a stream so small as to be almost covered by the heather. It is common in Gairloch.
- Loch nam Breac-Athar—Loch of the sky-trout, i.e., trout that were supposed to have fallen in a shower; cf. Creachann nan Sgadan. (O.S.M., Loch nam Breac Odhar).
- Badaidh nan Ràmh—Little clump of the oars.

 Badaidh, which must be a diminutive of bad, is common. Ràmh, a root (Arran), long root as of a tree (Perthshire); not so used in Ross.
- Loch Clair-Loch of the flat.
- Loch Sguata Beag and Loch Sguata Mor; ef. Sguataig.
- Glac na Senshesen, which appears on some maps, is Glac nan seani(nn)sean, hollow of the old haughs or inches; cf. Loch na Shanish, Inverness.
- Doir' an Eala—Swan copse; also Lòn Dhoir' an Eala, Marsh of the same, and Abhainn Dhoir' an Eala.

is called Tigh Dige nan Gorm Leac, Moat House of the blue flags, i.e., slates. Dialectically Tigh Gige.

Port na h-éile; éile is most probably éibhle, genitive of éibheal, a live coal; 'Port of the Ember;' the reference is lost.

An Dùn—The Fort; there are traces of such.

Caisteil na Cloinne—The Children's Castle; a rock full of holes in which children play.

An Crasg—The crossing; a ridge crossed by the road.

Gairloch Hotel—Its site is in G. Achadh Déuthasdal, Field of Déuthasdal, an obscure N. word.

An Cachaileath Dearg—The red gate.

Creagan nan Cudaigean—Cuddies' Rock.

Achtercairn — Auchiteairne 1638; G. Achd-a'-chàrn, Field of the Cairn; with hardening of -adh to -ag in achadh, and contraction.

Leac Roithridh—Ryrie's flag-stone; in the bay. Roithridh is a personal name still in use, and stories are told of Coinneach mac-Roithridh. Cf. Creag-Roithridh and Toll-Roithridh. The MacRyries were a sept of the Macdonalds.

Poll an Doirbh—Pool of the hand line; a deep pool at the mouth of the stream here. N. dorg.

Loch Airidh Mhic Criadh—G. Loch Airigh Mac-Griadh, Loch of the shieling of the sons of Griadh. Strath—G. an Srath.

Mial—Meall 1566; Meoll with the mill 1638; G. Miall (two syllables); Norse mjo-völlr, narrow

¹ These have been wrongly explained at p. 12.

field. It is the higher ground of which Strath is the lower; cf. Miavaig, Lewis.

Smithstown—G. Bail' a' ghobha.

Lonemore — G. an Lon Mor, the great damp meadow.

Big Sand and Little Sand—The two Sandis 1638; G. Sannda Mhor agus Sannda Bheag; N. Sand; cf. the common Shandwick or Sandaig. Near Big Sand is Cathair a' Phuirt, Fairy Knoll of the harbour.

Longa Island—Lunga (Blaeu); N. lung-ey, shipisle. The passage between it and the mainland is An Caol Beag, the little narrow.

North Erradale—G. Eàrradal Shios or Eàrradal a Tuath. For the usage of sios, cf. Bailesios above, and for meaning, South Erradale.

Na Feannagan Glasa—The Green Rigs. Feannag, from G. feann, flay, was a 'lazy-bed.' (O.S.M., Fannachain glas).

Senabhaile-G. an Sean-bhaile, old-town.

Peterburn-G. Alltan Phàdraig.

Camas nan Sanndag-Sand-eel Bay.

A' Chipeanoch—The name of the shore lands from Peterburn (or perhaps from N. Erradale) to Altgreshan; a derivative of G. Ceap, a block, a piece of ground.

Altgreshan—Auldgressan 1638; G. Allt Ghrìsean, i.e., grìsionn, or grìs-fhionn; 'Brindled Burn;'

cf. Inverbreakie.

Melvaig — Malefage 1566; G. Mealabhaig; N. melar-vík; melr denotes bent grass, or a sandy

hillock overgrown with bent grass; vik, bay. From melr we get the G. Mealbhan, sandy dunes with bent grass, common on the west. In Portmahomack 'mealbhan' means bent grass. Also G. mealach, full of bent grass; cf. Lochan Mealaich between Strathy and Armadale, in Sutherland.

Port nan Amall—Harbour of the yokes.

An Rudha Réidh—The smooth point; the north-westerly point of the peninsula.

An t-Seann Sgeir—Old Skerry, is the north point of Rudha Réidh. The sound of the sea on this rock is sometimes heard, it is said, in Glen Docharty, Kinlochewe.

Camustrolvaig—A hybrid; N. troll-vík, goblin bay, with G. Camas, a bay, prefixed. It is still counted a most uncanny place.

Abhainn nan Leumannan—River of the leaps.
Abhainn, river, is often applied to quite a small stream if its course is comparatively smooth.

Locha Dring—(O.S.M. Loch an Draing); Tobar Dringaig, at its south end, points to the name being Gaelic; perhaps a personal name or nickname.

Achadh nan Uirighean—Field of the couches or beds. There is, I think, a Fingalian tale attached.

Bac an Leith-choin—Moss of the Lurcher.

Fura Island — G. Eilean Futhara; Fùra also heard; final -a is Norse ey, island; first part obscure.

Sgeir Mhaoil-Mhoire-Myles' skerry.

Am Bodha Ruadh—The red sunken rock, a very

dangerous shoal skerry.

Rudha an t-Sàsain—A wild promontory just as one enters the Minch. Sàsan is from sàs, a hold or grip, and means metaphorically 'a place or thing that grips,' i.e., a point difficult to get past; or, where lines get entangled.

Cove—G. an Uaghaidh; the north part of Cove is Achadh na h-Uaghach, meaning 'Place of the

Cave' and Field of the Cave respectively.

Smiùthaig—N. Smuga-vík, Cave bay. Am Faithir Mór and am Faithir Beag, the big and little shelving declivity; also Gaineamhach Smiùthaig, Sands of Smiùthaig.

An t-Eilean Tioram-Dry Island, off the latter.

Creag Bean an Tighe—Housewife's Rock; a good place for fishing.

Sguataig—To be connected with Loch Sguata, which is inland from it. There are three lochs of this name in Gairloch, all of which have tail-like ends or promontories, which suggests N. Skùti, to project. Sguataig is Sguat-bay.

A' Chathair Ruadh—The red fairy knoll.

Stirkhill—G. Meallan a' ghamhna, the Stirk; an Gamhainn is a rock.

Inverasdale — Inveraspidill 1566; Inverassedall 1569; Inveraspedell 1638; Inner-absdill (Blaeu); G. Inbhir-àsdal, a hybrid; G. inbhir, estuary; N. aspi-dalr, Aspen-dale, from ösp, the aspen tree. The old forms, together with the independent

authority of Blaeu, prove that the modern Gaelic is a contraction with compensatory lengthening of the vowel a.

Coast-G. an t-Eirthire.

Faithir an Roin-Shelving declivity of the seal.

Féith Chuilisg—Bog of Cuilisg. Cuilisg was a witch who ran off with the kettle of the Féinne. Caoilte caught her here, and the kettle spilled in the struggle, causing the 'féith.' The Fenian 'coire' was kept in the *Feadan mór*, the big runnel.

Brae—A' Bhruthaich; behind it is an Leith-chreig, half-rock; also Creag Chòmhaidh.

Loch a' Bhadaidh Shamhraidh—Loch of the little summer clump. An Gead Dubh, the black rig, is near Brae; also Gead a' Chòis, Rig of the nook.

Naast—The Nastis 1638; G. Nàst; doubtful. We may compare the Irish Naas, derived from nás, a fair; t would easily develop. Norse naust, a boat-place, would land in G. nòst, hardly nàst, unless we could suppose a change from o to a. Also Plàtach Nàst, the flat place of Naast; and Dùn Nàst, Fort of Naast.

Boor—G. Bùra; N. búr-á, bower-stream. Also Loch Bhùra, from which comes Allt a' Chuingleim, Burn of the narrow leap (Coylum); Sgeir Bhùra, Boor skerry. Torran na Clè, ? Hillock of the Hurdle; it is haunted. Above Boor is Torr a' Bhiod, Torr of the Point.

Poolewe—G. Poll-iù; the village is called by the natives Abhainn Iù, Ewe River. That Loch

Maree was formerly called Loch Ewe is clear from the facts that the River Ewe issues from it, that Kinlochewe stands at its upper end, and Letterewe on its north side. Blaeu's map makes it Loch Ew, yet Lochmaroy 1638. Iù is difficult, but may be Ir. eó, Welsh yw, a yew tree; cf. Tobar na h-iù in Nigg.

Tollie—Tolly 1638; G. Tollaidh, Place of the Holes; there are the farm, bay, rock, burn, and loch of Tolly. Common; this Tolly is a place of knolls

and hollows.

Slattadale—G. Sléiteadal; N. Sléttr-dalr, Even-dale.

Talladale — Alydyll 1494; Allawdill 1566; Telbadell 1638; G. Tealladal; N. hjalli-dalr, ledge-dale; hjalli is a shelf or ledge in a mountain side.

Beinn a' Chearcaill—Hill of the circle, from the lines of stratification running round it like hoops.

Grudie River—G. Abhainn Grùididh; cf. Grudie, in Contin.

Ru Noa-G. Rudh' 'n Fhomhair, Giant's point.

Tagan—Taag 1633; G. na Tathagan; Fear nan Tathag, the goodman of Tagan, The singular nom. is thus Tathag, as in the 1633 spelling, a diminutive in form, which I take to be a loan from N. taői, fem., an in-field, homefield. Tathag thus means the small in-field; na Tathagan, the small in-fields.

Anancaun—G. ath-nan-ceann, ford of the heads.

Cromasag — G. an Cromasag for Crom-fhasadh,
bent or crooked dwelling.

Beinn Eighe—File peak, from its serrated outline as seen from Kinlochewe. The upstanding rocks which form the teeth of the file are called Bodaich Dhubh Binn Eighe, the black Carls of Ben Eay. The sides of this wild mountain are one mass of shingly screes, ever slipping, whence it was said

'S i mo rùn Beinn Eighe, Dh'fhalbhadh i leam is dh'fhalbhainn leatha. My love is Ben Eay,

She with me and I with her would go.

- A' Ghairbhe—The Garry; the river from Loch Coulin; G. gairbhe, roughness, which describes it. The Inverness Garry is in Gaelic Garadh.
- An Giuthas mòr—The great fir wood; a relic of the indigenous forest. Also Màm a' Ghiuthais, Breast or round Hill of the Fir-wood.
- Bruachaig—Little bank, locative of bruachag. Also Abhainn Bruachaig, Bruachaig River. Opposite Bruachaig is Cruchoille, Horse-shoe wood, where the stream makes a complete bend like a horse-shoe. Also Cathair Chruchoille, Fairy knoll of the same.
- **Eilean a' Ghobhainn**—The Smith's isle, with a burying-ground. Adjacent is the farm of *Culinellan*, Back of the Island.
- Am Preas Mor—The big thicket; here preas, which usually means 'bush,' must mean 'thicket.' It is a loan from Pictish, and in Welsh means brushwood, covert.

- Beinn a' Mhùinidh—So called from a waterfall in its face, called Steall a' Mhùinidh; cf. the Continental Piss-vache.
- Fasag—G. am Fasag for fasadh, the dwelling. Also Abhainn an Fhasaidh, River of the dwelling. Site of old ironworks.
- Claona—G. an claon-ath, the wry ford; the vowel of ath is shortened by the strong accent on the prefixed adjective.
- Beinn Làir—To be taken in connection with Ardlàir; there are two rocks near this promontory in L. Maree called an Làir, the mare, and an Searrach, the foal. The meaning is thus Marehill, and Mare-promontory.
- Slioch—G. an Sleaghach; the adjective 'sleaghach' is common, in conjunction with 'coire,' a corry; and 'ruigh,' a sloping stretch. Here 'sleaghach' is a noun. The base can hardly be other than sleagh, a spear, but the application is far from clear. Slioch is a truncated cone, almost void of vegetation, with many water-worn gullies on its steep slopes.
- Smiorasair—So in G., where a final -igh has been dropped; Blaeu writes Smirsary, and cf. Smearisary, Moidart. Smior is the N. smjör, butter; ary is N. erg, shieling, borrowed from G. airigh at an early stage. The as after smior is all that remains of some Norse word, which can only be guessed at. Norse compounds of this type (with three parts) are specially liable to "telescoping" in Gaelic.

- Rigollachy—G. Ruigh-ghobhlachaidh, sloping reach of the forked field.
- Coppachy—G. Copachaidh; cop means knob, foam; probably 'foam-field,' as it is on the shore of Loch Maree.
- Furness—G. an Fhùirneis, the Furnace. There were extensive smelting works here. Also Abhainn na Fùirneis, River of the Furnace.
- Folais—For fo-ghlais, sub-stream, small stream; also *Allt Fólais*, Burn of Fowlis, a reduplication or tautology which shows that the name Fólais has long ceased to be significant. Cf. Fowlis.
- Inishglass—G. an Innis-ghlas, the green haugh.
- Meall Bheithinnidh—Probably based on G. beithe, birch; also Bealach Bheithinnidh, Gap of the Birch-place.
- Binn Airigh a' Charr—Pronounced quickly with accent on first and last syllables, and shortening of à of àirigh; hill of the shieling of the projecting rock or rock shelf.
- Ardlair—G. Ard-lair v. Beinn Lair above.
- Poll Uidhe a' Chrò—Pool of the water-isthmus of the fold; joined to Loch Kernsary by a narrow neck.
- Kernsary—Kernsery 1548; G. Cearnai'sar; of same formation as Smiorasair, above. The last part is N. erg, shieling, borrowed from Gaelic; the first part may be kjarni, kernel, denoting also 'the best part of the land;' or it may be kjarr, copse. In the former case the s has to be explained as in Smiorasair; the latter theory leaves nas to be accounted for.

Innisabhaird—G. Innis a' bhàird, the poet's mead.

The poet in question was the 'Bàrd Sasunnach,'
a descendant of one of the English-speaking ironworkers on Loch Maree side.

Loch Ghiùragairtaidh also Achadh-ghiùragairtidh—Probably from giùran, a plant resembling the wild hemlock, and gart, an enclosure; cf. Achadh-ghiùrain in Glenshiel.

Inveran — G. Inbhirean, the little 'inver,' or estuary, where the water of Loch Kernsary falls into the lower end of Loch Maree. It does not seem to have the article prefixed in Gaelic, and this is the case also with the Sutherland Inveran, on R. Shin.

A' Phlucaird—The Lump-promontory, a locative of ploc-àird. Inverewe House, which stands in its lee, is called *Tigh na Plucaird*.

Loch nan Dailthean-Loch of the Dales.

Coille-éagascaig — Wood of Eagascaig, which is Norse eikir-skiki or eikir-skiki, oak-strip. A' Ghlac Dharach, the oak dell, is in it, or at least very near it.

Tuirnaig—Towrnek 1548; G. Tùrnaig; a difficult name; -aig looks like N. vik, bay; but Tùrnaig in Strath Oykell, far inland, is seriously against it; and the first part tùrn is not readily explained from N. sources. Perhaps locative of G. tuairneag, a rounded thing; boss, hillock; which would suit the places. Plàtach Thùrneig, flat of Tuirnaig, is the stretch of moor between Sùil Mill a' Chròtha, Bog-eye of the hill of the fold, and Loch a'

Bhaid Luachraich, Loch of the Rush-clump. There are also Loch, Burn, and Point of Tuirnaig. Cois Mhic'Ille Riabhaich—Nook or recess of the son of the brindled lad. Also, Eileach of the same. Eileach, which usually means a mill-lade, is used in the west in the sense of an artificial narrowing of a stream for the purpose of catching fish by means of the 'cabhuil,' a sort of creel.

There are legends with regard to the worthy referred to in these and other Gairloch names

which may be found in Mr Dixon's "Gairloch." **An Slugan Domhain**—The little deep pit.

Aulthea—In G. an Fhàin, the gentle slope, locative case of am Fàn. The real Aulthea, G. Allt-Beithe, Birch burn, is some little distance from the village. The Aulthea Coast is in G. an t-Eirthire Donn, the brown coast.

Badfearn—G. am Bad-fearna, the alder clump.

Tighnafiline—G. Tigh na Faoilinn, House of the Shore-field.

Croc nan Culaidhean—Hill of the Boats (O.S.M. Cnoc nan Columan).

Culchonich—G. a' Chuil-chóinnich, mossy nook.

Ormiscaig—G. Ormascaig; N. orma-skiki, snake strip; possibly Ormr, a proper name meaning 'snake.'

Buailnaluib—Fold of the bend.

Mellon Charles—G. Meallan Thearlaich, Charles's little hill.

Camas nan Dornag—Bay of the rounded pebbles; cf. Dornie.

An Fhaithche—Pronounced an Fhothaigh, almost one syllable; the green; also Allt na Faithche, burn of the green; cf. Foy Lodge, Lochbroom.

Slaggan—In G. an Slagan odhar, the dun rounded hollow. Slaggan is the name for the hollow of a kiln; for sense cf. Loch Hourn, G. Loch Shuirn, Kiln-loch. Slaggan is noted as the residence of the Big Barl of Slaggan, Bàrd Mór an t-Slagain.

Sian na h-Eileig—Sian for sìthean, a fairy hillock. Eileag, I think, was a V-shaped arrangement, open at both ends, into the wide end of which deer were driven and shot with arrows as they came out at the narrow end.

Greenstone Point—Row na Clach-moin (Blaeu); G. Rudha na Cloiche uaine.

Obbenin—G. na h-Obainean, the little bays; cf. Oban. Near it is an Fheodhail, a shallow estuary, a dialectic form of an Fhaodhail, meaning 'an extensive beach'; cf. na Feodhlaichean, in Lochbroom.

An Carr Mòr—The great rocky shelf; also an Carr Beag and Camas a' Charr, Bay of the rocky shelf, or projecting rock.

Fèith Rabhain—Pronounced, as usual, Rawain; rabhan is a very common element in names, often coupled with fèith, a bog-stream; also with bad, a clump, e.g., Allt Bad-a-rabhain in Dunrobin Glen. It has been explained as wrack left by a spate or tide. But rabhagach means 'certain weeds at the bottom of a lake or stream,' also, 'water lily,' and rabhan is doubtless practically the same word.

- **Udrigle**—? Udroll 1638; G. Udrigill (à): N. útarrgil, outer cleft or gully. Also *Meallan Udrigle*, little hill of Udrigle.
- Am Fiaclachan—The little place of teeth; sharp jagged rocks on the shore; cf. an Fhiaclaich, Coire na Fiaclaich.
- Laid—An Leathad, the broad slope; Laid House, G. Tigh an Leathaid; cf. Laid in Sutherland.
- Allt Ormaidh—N. orm-á, snake stream; also Bad Ormaidh, copse of Ormy.
- Loch na Cathrach Duibhe—Loch of the Black Fairy Knoll.
- **Sand**—G. Sannda, N. sand-á, sand-stream, as is proved by the presence of Inbhir-Shannda, estuary of Sandburn. The burial place is *Cladh Inbhir-shannda*.
- Am Pollachar Mor—The big place of pools or holes; also am Pollachar Beag, and Cois na Pollachar arach, foot of the place of pools; for Pollachar from poll, cf. Beannachar from beann. Here is an t-Saothair, a common term on the west, applied to a bank between an island and the shore which is bare at low tide, or to a spit of land projecting into the sea, covered at high tide and bare at low tide. Probably for saobh-thìr, false-land, i.e., land that is not real dry land.
- First Coast—G. an t-Eirthire or an t-Eirthire shios. Second Coast—G. an t-Eirthire donn, or an t-Eirthire bhos.

Loch Maoil na h-Eileig—Loch of the round bare hill of the 'eileag' (O.S.M. Loch Moine Sheilg).

Strathanmore—G. an Srathan mór, Big Littlestrath; a curious but not uncommon name.

Am Fionn Loch-The white loch.

An Dùbh Loch—The black loch; vowel of dubh lengthened by accent. Also am Fuar Loch, the cold loch.

A' Mhaighdean-The maiden; a hill.

- Loch Maree—Lochmaroy 1638; Loch Ew, Blaeu; G. Loch-Ma-rui(bh), Loch of St Malruba; v. Poolewe. In it is *Isle Maree*, G. Eilean Ma-rui' with a holy well and ancient burying-ground, whence, doubtless, the change of name in the case of the Loch. On the north side is *Ach' ruigh 'n fheadhail*, Field of the sloping reach by the shallow water. An old name for the Loch itself was *Loch Feadhal feas*, but what feas means is uncertain.
- Loch na Fideil—Loch of the 'Fideal,' a certain dangerous water monster. Near Loch Maree Hotel.
- Glen Docharty—G. Gleann Dochartaich, from the negative prefix do and cartach, scoury, or place of scouring; 'Glen of evil (i.e., excessive) scouring,' which describes it well. Cf. the Rivers Cart.
- Loch Doire na h-Eirbhe—Loch of the copse of the fence. An old wall is stated to run from Loch Maree to Loch Torridon, but I have not ascer-

¹ Heard by O. H. Mackenzie, Esq. of Inverewe, in his boyhood from an old man.

tained whether it runs near this loch, which is near the south-west side of Loch Maree.

Cliff—Clive 1638; G. a' Chliubh; Cliff House, G. Tigh na Cliubha; there are also Meall na Cliubha and Bruthach na Cliubha, all at Poolewe. A very steep rocky hill rises just behind. N. klif, a cliff, would answer as to meaning, but it appears in G. as cliof (H.S.D.), which is exactly parallel to N. rif, a reef; G. Riof in Coigach.

LOCHBROOM.

Lochbroom — Lochbroon 1227: Inversafran et Loghbren 1275 (Thein Vet. Mon.); G. Loch-In the uplands is Lochaidh Bhraoin, where lochaidh can scarcely be other than a diminutive of Loch; cf. Lochaidh Nid. From it flows the river Broom, Abhainn Bhraoin, through Glenbroom, famed in William Ross's song. "Bruthaichean Ghlinn Braoin." The name Broom, G. Braoin, thus primarily applies to the river; G. braon, O. Ir. bróen, a drop, shower, There are also R. Broom and Loch Broom, G. Loch Braoin, in Perthshire; cf. Brin. G. Braoin, Inverness; Fairburn, G. Farabraoin; Braonag, a spot by the river side beyond Kildermorie.

At the head of Lochbroom is Clachan Loch-Bhraoin, the stone Church of Lochbroom, still the site of the Parish Church; dedication unknown.

Gruinnardgarve — G. Gruinneard garbh, rough Gruineard.

Beinn a' Chàisgein—There are two hills so called, Little and Big. Also Fèith Chàisgein.

Inveriavenie River—Inverivanie 1669; G. Inbhirriamhainnidh, also Allt Inbhirriamhainnidh out

of an Gleanna garbh, the rough glen; riamhainnidh is probably based on the root seen in G. riamh, riadh, a course, running (in modern G. 'a drill'). The suffixes may be compared with Ptolemy's Lib-nios. A Pictish name.

Fisherfield—G. Innis an Iasgaich, of which the English is a rough translation.

Gruinard River—Flows into Gruinard Bay; N. grunna-fjörör, shallow firth. Dabhach Ghruinneard, the davoch land of Gruineard, is still heard. On the river is Na Coineasan, the jointfalls, from con, together, and eas, a fall, a series of pools and rapids; cf. Coneas, Allt a' Chonais.

Lochan Giuthais—Fir lochlet, behind Creag nam Bord. Rock of the flats.

Guisachan — G. Giùthsachan, place of fir-wood. Creag Ghiùthsachan, Rock of Guisachan. Cf. Guisachan in Inverness-shire.

Lochan na Bearta—Lochlet of the deed. Near it are said to be uamhagan (little caves, holes), that would hold twenty persons. This seems like a description of earth-houses. Unfortunately the place is remote, and those who knew the uamhagan in their youth are too aged to guide one to the spot.

Glenmuick—G. Gleann na Muice, glen of the sow; Abhainn Gleann na Muice, River of Glenmuick.

Larachantivore—G. Làrach an Tigh-mhóir, site of the big house; once a large farm-house.

Lochan a' Bhràghad—Lochlet of the upper part.

Suidheachan Fhinn—Finn's Seat; a place like a long seat, in the north side of Beinn Tarsuinn, Cross-hill.

Beinn a' Chlaidheimh-Hill of the Sword.

Loch na Sealg—Loch of the hunts; Srath na Sealg, and Abhainn Srath na Sealg, Strath and River of the Hunts; cf. Srath na Sealg, Sutherland.

Lochaidh Nid—Lochlet of the nest; from its situation; cf. the Nest in Fannich. There is a farm of Ned, situated in a hollow, near St Andrews.

Achnegie—Auchanewy 1574, Auchinevie 1633; G. Achd an fhiodhaidh, Field of the place of wood; G. fiodh, fiodhach. It is, or was within living memory, full of alder and birch.

Eilean nan Ceap-Island of the blocks or tree

stumps.

Shenavall—G. an Sean-bhaile, the Old-town; above it is Bac an Aorigh (ao short); cf. Bac an Airidh, near Loch Benncharan.

An t-Sàil Liath (3000)—The Gray Heel.

Sgurra Fiona (3474)-? Wine peak.

An Teallach (3484)—The Forge; either from its smoke-like mists, or from some supposed resemblance to a forge. The whole group of Bens is called an Teallaich, locative.

Spidean a' Ghlas-tuill—Pinnacle of the green

hole (O.S.M. Bidein a' Ghlas-Thuill).

An Sgurra Ruadh (2493)—The red skerry; Lochan Ruadh of O.S.M. is Lochan an Diabhaidh, Lochlet of Shrinking or drying.

Carn na Beiste-Cairn of the Monster. By it is

Carn a' Choiridh, Cairn of the little corry.

- Loch na Cléire—Loch of the Clergy. It flows into Loch Badcall.
- Lochan na Caoirilt—Lochlet of the Quarry, or quarry-like face (O.S.M. Lochan na Cairill).
- Loch an Eilich—Loch of the eileach, which usually means a mill-lade, but here a short, shallow, narrow channel.
- Inchina—G. Innis an ath, Haugh or water meadow of the ford. Below it is *Torra Càdaidh*, probably Knoll of Adie's son, Adie being a diminutive of Adam. Mac-adaidh is an Easter Ross surname or an alternative surname for Munro in certain families. Cf. Eas Cadaidh in Coirevalagan, Kincardine.
- Am Bad Rabhain Waterweed clump, or water lily clump; Allt a' Bhaid Rabhain enters the sea N. of Gruinard House; cf. Fèith Rabhain in Gairloch.
- Cladh Phris—Burial-place of the bush or copse; a disused burying-ground on Isle Gruinard, at the landing-place S.E. Camas an Fhiodh, wood-bay, is also on the Isle.
- An Eilid—The Hind, a small hill on Isle Gruinard;
 Na Gamhnaichean, the Stirks, are rocks; An
 t-Seanachreag, the old rock, a common name.
- Miotag—G. Mèideag; the terminal part is N. vík, bay, which describes the place; mèid is difficult, and as there seems to be no single Norse word which would yield this in Gaelic, it appears to be the result of "telescoping" with compensatory lengthening of e. Cf. Inverasdale.

- Mungasdale—Mungasdill 1633; G. Mungasdal; N. Múnks-dalr, Monk's dale. Faithir Mungasdail, the shelving slope of M., and Mealbhan Mungasdail, the links on the shore at the farm; N. melr. Sròn an Fhaithir Mhóir, Point of the great shelving slope, is on the coast further north. Faithir Mungasdail runs from Stattic nearly to Rudha na Mòine, Moss Point.
- Stattic Point—G. Stàdaig; -aig is N. vík, bay; the only N. word that would result in Gaelic stàd is stát, prudishness, which gives no sense; cf. Miotag, above.
- Little Loch Broom—G. an Loch Beag. Blaeu has it as Loch Carlin; but this name, if it ever existed, is quite gone.
- Badluachrach—G. am Bad luachrach, the clump of rushes.
- Durnamuck—Derymuk 1548, Derynomwik 1574, Dirinamuck 1633; G. Doire nam muc, Swine copse.
- Badcall—G. am Bad-call, the Hazel Clump. Allt a' Bhaid choill, Burn of Badcall, flows through Badcall, but does not rise in Loch Badcall.
- Badbea-G. am Bad beithe, the Birch Clump.
- Ardessie—G. Aird-easaidh, Promontory of Essie, which latter is perhaps best regarded as a stream name, meaning Fall-stream. There is a very fine waterfall on the Ardessie Burn; rises in Lochan an Diabhaidh above.
- Camasnagaul—G. Camas nan Gall, Lowlanders' Bay.

- Mac 'us Mathair 2293 Son and Mother; a fanciful name for two adjacent hills.
- Strathbeg—G. an Srath beag, the Little Strath, as distinguished from Strathmore at the head of Lochbroom proper.
- Auchtascailt Auchadaskild 1548; Achadrachskalie 1574; Achtaskeald 1633; G. Acha da sgaillt, Field of two bald (places); G. sgallta, bald, bare.
- Allt Toll an Lochain—Burn of the hollow of the lochlet; the upper part of Allt a' Mhuilinn, Mill-burn.
- Corryhallie—Corrinsallie; G, Coire-shaillidh, Corry of Fatness, from its good pasture.
- Gleann Coire Chaorachain—Glen of the corry of the place of mountain torrents; cf. Sgùrr nan Caorachan in Applecross.
- Càrn a' Bhreabadair—The Weaver's Cairn.
- An Cumhag—The narrow; ravine and waterfall; cf. Coag; G. An Cumhag in Kilmuir Easter.
- A' Chathair Dhubh—The Black Fairy Knoll; where the public road crosses the Strathbeg River.
- Meall an t-Sithidh—O.S.M. Meall an t-Sithe; cf. Achintee.
- Na Lochan Fraoich—The Heather Lochs; two lochs joined by a short, narrow, shallow channel, of which it is said 'tha eileach eatorra.'
- Allt Eiginn—Burn of Difficulty; éiginn is applied to places very rough and difficult of access; also Loch Eiginn.

Fain-G. na Fèithean, the bog channels.

Carn a' Bhiorain-Cairn of the little sharp point.

Loch an Airceil—Probably Ir. aircel, a hiding-place; loch of the hiding-place. An Airceal was the name of a croft; and there is a spot on Lochbroom Glebe called An Airceal.

Maoil an Tiompain—The bare round hill of the 'tiompan.' A 'tiompan' is a one-sided hillock. A' Chathair bhàn, the white fairy knoll.

Creag na Corcurach—O.S.M. Creag Corcurach; based on root of Ir. corcach, a bog; rock of the boggy places. Torr na Cathrach, Mound of the fairy knoll; Bruthach na Gearr(a)choille, Brae of the short wood; cf. a' Ghearrachoille, near Ardgay.

Dundonnell—Auchnadonill 1548, Auchtadonill 1633, Auchterdoull 1649; G. Acha dà Dòmhnaill, Field of two Donalds. This is the current G. for Dundonnell; but Dùn Dòmhnaill also exists as the name of a spot near the farm-house. The spot where the lodge stands is an t-Eilean Daraich, the Oak Isle.

Preas nam Bodach—Bush or copse of the spectres; it is haunted. Am Preas Mór, the big clump; once an alder clump, now a green island with fringe of alder trees on north side. Both near Dundonnell House.

Loch na Lagaidh—Loch of the p'ace of the hollow. Lagaidh, when it occurs on the west coast, is fem., and is used with the article; the E. Ross Lagaidh, Logie, has not got the article prefixed.

Cladh a' Bhord Bhuidhe—Graveyard of the yellow flat; Pàirc a' Bhord Bhuidhe, Park of the same.

Keppoch—G. a' Cheapaich, the tillage plct; common. Also Raon na Ceapaich and Creag na Ceapaich, Field and Rock of Keppoch. Sròn na Ceapaich, Point of Keppoch, also called a' Chlach Cheannli, for Cheann-liath, gray-headed stone; cf. Maoil Cheanndearg.

Kildonan—G. Cill Donnain, St Donan's Church. Corran Chill Donnain, Kildonan Point. Corran is very common along the west coast in this sense, and is usually found at the horn of a small bay. Cladh Chill Donnain, Kildonan graveyard.

Na Faithrichean—The shelving slopes.

Badrallach—G. am Bad-ràilleach, the oak clump; Ir. rál, oak. Birch and hazel still grow here. A poisonous plant used to be found here called 'am boinne mear;' Ir. benn mer, henbane. Corran a' Bhaid-ràilleach, Badrallach Point.

Allt an Leth Ghlinne—Burn of the half-glen.

Loch na h-Uidhe—Loch of the water-isthmus.

Loch na Coireig—Loch of the little corry.

A' Bheinn Ghobhlach — The forked hill; Bin Cowloch, Blaeu.

Allt an Uisge Mhath-Burn of the good water.

Rhireavach—G. Ruigh' riabhach, dappled hill-reach.

An Carnach—The stony place, which describes it.

Sgoraig—N. sgor-vík, rift-bay, from a narrow gully at the place.

Sgoraig sgreagach, 's dona beag i, Aite gun dion gun fhasgadh, gun phreas na coille. Scraggy Scoraig, bad and little; A place without protection or shelter, bush or wood.

Mol Sgoraig, Shingle beach of Scoraig. Carn na Fir Fréig (for bhreug), Cairn of the false men; fir-bréig are stones on the sky-line, which might be taken for men; behind Scoraig.

Cailleach Head—G. Sròn na Caillich, nun's point; in O.S.A. Rudha Shanndraig. A' Chailleach, the nun, and Bodach a' Chléirich, the parson's carl, are points facing one another.

Camas nan Ruadhag-Crab Bay.

Meall a' Chaoruinn—Rowan Lump, otherwise Stac Chaoruinn, Rowan Stack; an island.

Carnasgeir—Cairn-skerry; for formation cf. Eigintol and Plucaird. There are a cairn and a skerry, joined at low water.

An Leac Dhonn—The brown flat rock; a baskingplace of seals.

Annat—G. an Annait, the mother-church. Cladh na h-Annait, Annat graveyard. Annat Bay is G. Linne na h-Annait, or am Polla Mór.

Glaic an Righ Chonanaich—Hollow of the ? Strathconon King. This may be Torquil Conanach, son of Rory Macleod of the Lewis, so called because he was brought up in Strathconon. This Torquil, who was rightful heir to the Lewis, flourished in the latter half of the 16th century, and might have been styled 'king' by the people of the west.

An Talla—The Hall; a point with site of a tower occupied by Righ an Talla Dheirg, the king of the red hall.

Achmore—G. an Acha' Mór, big field.

Badacrain—G. Bad nan Cnàimhean, Clump of the Bones; otherwise Badaidh nan Cnàimhean. Near it is Stall an t-Sagairt, Priest's Rock, about which there is a tradition that a certain stone is to fall on a priest passing in a boat.

Camas a' Mhaoraich — Shell-fish bay; Cammez Murie, Blaeu.

Altnaharrie — G. Allt na h-Airbhe (or Eirbhe), Burn of the wall or fence; it comes from Loch na h-Airbhe, Loch of the Fence. The fence or wall in question runs along by the north end of the loch, and so on towards Maoil na h-Eirbhe, Hill of the Fence. It is a very old wall, composed of sods and stones. G. Airbhe or eirbhe is O. Ir. airbe, meaning (1) ribs (2) fence; and is not uncommon in northern place-names; cf. Camas na h-Eirbhe and Loch Doire na h-Eirbhe in Gairloch; Loch Doire na h-Eirbhe in Coigach; Althaharra, G. Allt na h-Eirbhe, in Sutherland. At all these places similar old walls exist, and their antiquity may be gauged from their appearance, as well as from the fact that the word eirbhe is quite obsolete in the north, and that there is no tradition as to the purpose of them.

Logie—Logy 1548; G. an Lagaidh, the place of the hollow. Here is Dùn na Lagaidh, Fort of Logie, a broch in a very ruinous condition. The current in the narrows here is called Sruth na Lagaidh.

Blarnalevoch — G. Blàr na Leitheoch, Plain or moor of the half-place, i.e., place between hill and loch. But I have got also Blàr-na-leamhach, Elmwood plain; cf. an Leithead Leamhach in Kincardine.

Rhiroy—G. an Ruigh Ruadh, the red hill-reach. Here is Dùn an Ruigh Ruaidh, Fort of the red slope (O.S.M. Dùn an Righ Ruaidh), a broch of about 40 feet internal diameter, with its first storey gallery in very fair preservation. Very large stones have been used in it all round. Its north side is on the very edge of a precipitous rock, and it stands between two burns, each less than 100 yards distant from it.

Ardindrean-G. Ard an Dreaghainn, Thorn-point.

Letters-G. an Leitir, the hill-side slope.

Strathmore—G. an Srath mor, the big Strath, at the head of Lochbroom. This is the Strathmore of the well-known Gaelic chorus which ends—

> Gur bòidheach an comunn 'Th' aig coinneamh 'n t-Srath-mhóir.

The words of this chorus, which are best known through the famous song beginning 'Gur gile mo leannan,' were composed by Mrs Mackenzie of *Ballone*, now Inverbroom; G. Bail' an Lóin, Stead of the damp meadow.

Croftown-G. Bail' na Croit.

Achlunachan—Aglonoquhan 1548, Achnaglownachane 1574, Auchlownachan 1633, Auchalunachan 1669, Achaglounachan, Blaeu; G. Ach-ghlùineachain and Acha-lùinneachain, of which the former is the better form; G. glùineach, kneed, jointed, applied to grasses with jointed stalks; Field of the jointed grass.

Garvan-G. an Garbhan, the rough place.

Achindrean—Auchquhedrane 1543, Auchindrewyne 1574, Auchindrein 1633; Thorn-field.

Meall a' Chrasgaidh 3062—Hill of the crossing.

A' Chailleach 3276—The Nun, or the old woman.

Abhainn Dhroma—From Loch Droma, Ridge Loch, on the watershed. Otherwise Dubhag.

Corryhalloch—G. Coire-shalach, Ugly Corry, the tremendous chasm near Braemore House. The fine waterfall at the bridge which spans the ravine is *Easan na Miasaich*, the waterfalls of the place of platters; the 'platters' are the great pot-holes worn by the action of the water. (Falls of Measach).

Meall Leacachain—Hill of the place of flagstones; also Leathad Leacachain, Hillside of Leacachan. There is a tale attached to it which is too long to repeat.¹

Dirriemore—G. an Diridh Mór, the great ascent.

Beinn Eunacleit — O.S.M. Beinn Aonaclair; N. Enni-klettr, Brow-cliff; cf. Enaclete.

Braemore—G. am Bràigh' Mór, the big upper part.

¹ V. Guide to Ullapool and Lochbroom.

Fasagrianach — G. an Fhasadh-chrionaich; na Fasadh-chrionaich (genitive); Rotten-tree Stead; the compound takes the gender of the latter part crionaich, feminine; fasadh is masculine. The formation is common, especially in the West; cf. an Lòn-roid, an t-Allt-giuthais.

Diollaid a' Mhill Bhric—Saddle of the speckled hill (meall).

Glackour-G. a' Ghlaic odhar, the dun hollow.

Inverbroom Lodge or Foy Lodge—G. an Fhothaith; Tigh na Fothai', a weakened form of faithche, a green, a lawn; cf. Baile na Foitheachan, Stead of the green places or lawns (wrongly explained supra, p. 25).

Inverlael — Innerlauell 1608; Inner laall, Blaeu;
G. Inbhir Làthail; N. Lág-hol, Low hollow, with
G. Inbhir, confluence; near the place where
R. Lael enters Lochbroom.

Gleann na Sguaib — Known locally as Gleann Mhic-an-Aba, Macnab's Glen. The O.S.M. name I have not been able to verify.

Sgùrr Eideadh nan Clach Geala — Garment-ofwhite-stones Peak; sgùrr is defined by the whole following phrase, to which it stands in apposition.

Ard nan Long — Promontory of the ships; the anchorage at the head of Lochbroom.

Ardcharnaich—Ardhernich 1666; G. Ard-Cheatharnaich, Champion's Promontory. Corran Ardcheatharnaich, Ardcharnaich Point.

Raonachroisg—G. Raon a' chroisg, Field of the crossing.

- Leckmelm—Lachmaline 1548; Lochmalyne 1574; Lekmaline 1633; Leach Maillinim, Blaeu. G. Leac Mailm; leac, a flag-stone, a flat stone over a grave; Mailm, the old forms of which all show n, is probably the name of a man who was buried here; cf. "the battle of Liacc Maelain," Ann. of Ulster, 677 A.D.
- Beinn Eildeach—Hill of hinds; eildeach contracted for eilideach. Under it is Leac Mhór na Clè.
- Corry—G. an Coiridh, the little corry; it is a little hollow. Also Corry Point.
- Braes of Ullapool—G. Bruthaichean Ullabuil.
- Gadcaisceig—G. Gead-caisceig, narrow rig or lazy-bed of Caisceig.
- Ullapool—Ullabill (Bleau); G. Ullabul, N. Ulli-bólstaðr, Ulli's stead.
- Calascaig—N. Kali-skiki, Kali's strip; at the foot of Loch Achall. *Maol Chalascaig*, Bare hill of Calascaig, about a mile east of Ullapool. *Leathad Chalascaig*, broad hill-side of Calascaig, on south side of Loch Achall. Blaeu has *Avon Challascaig* flowing into the loch.
- Loch Achall—G. Loch Ach-challa, also Loch Achalla, Loch of the field of hazel, G. call. Also Gleann Loch-Achalla, Glen of Achall.
- **Poll-da-ruigh**—Hollow of two hill-slopes; near Ullapool. One slope rises up to *Cnoc na Croiche*, Gallows Hill.
- Rhidorroch—G. an Ruigh dhorcha, the dark hill-slope.

Allt Chill-éiteachan, behind Ullapool, in the Rhidorroch direction. The name implies an ancient chapel. Cf. Carn-éite, Kintail.

Meall na Mocheirigh—Hill of the early rising; or perhaps rather of the achievement that comes

of early rising.

Douchary—G. Duchairidh for dubh-chàtharaigh, place of black broken moor; common. Also Glen Douchary and River Douchary.

Glastullich—So Blaeu; Green hillock.

Morefield—G. a' Mhór-choille, the great wood.

Morefield Cottage is an Ceanna-chruinn, the
round head.

Allt an t-srathain—Burn of the little strath; O.S.M. Allatyrne Burn.

Rudh' Ard a' Chadail—Point of Ardachadail, which again means Sleep-promontory.

Cùil a' Bhodha—Nook of the reef; a good fishing bank. O.S.M. Cùl Bò.

Ard na h-Eigheamh—Promontory of shouting (for the ferry-boat).

Isle Martin—G. Eilean Mhartainn; a burial place in it is Cladh Eilein Mhartainn.

Ardmair—G. Ard Mhèara, Finger promontory; with fine beaches. The spit of land projecting into the sea and covered at high tide is called an Saothair.

Keanchilish—G. Ceann a' Chaolais, Head of the Narrows or Kyle; at entrance to Loch Kanaird. South of it is Glutan, 'throat'—a gorge. Loch Kanaird—L. Cannord, Blaeu; G. Loch Cainneart; N. kann-fjörðr, Can-firth; the Can was doubtless the broch, now ruinous, near the entrance to the loch on its western side, called still Dùn Canna. Its can-like shape struck the Norsemen, as did the can-like peak of the chief hill in Raasay, also called in Gaelic Dùn Canna, in English Dun Can.

Pollachoire—G. Poll a' Choire, Cauldron pool.

Duasdale—G. Dubh-astail, black dwelling; also Burn of Duasdale.

Loch a' Chroisg—Loch of the crossing.

Rapag—Noisy place; Allt Rapag, Noisy Burn.

Meall a' Bhuirich—Hill of bellowing (of stags).

Langwell-N. lang-völlr, long-field.

Ach nan Cairidhean—Field of the tidal weirs; O.S.M. Achnacarnean.

Drienach—G. an Droighneach, place of thorns.

Achendrean—G. Ach' an Dreaghainn, Field of thorns.

Blughasary — G. Blaoghasairigh (ao short), or Bladhasairigh; to be divided Blaogh (or Bladh)-as-airigh; for airigh cf. Kernsary, Smiorasair, Meall Andraraidh; as may well stand for N. hús, a house; the first syllable is doubtful; it requires a N. blag- or bleig-, which is not forthcoming.

Drumrunie—G. Druima Raonaidh, also Abhainn Raonaidh. Raonaidh is probably the stream name; 'River of the upland plain.'

¹ This goes to prove, if additional proof were needed, that the brochs are pre-Norse.

Loch Lurgainn—Shank Loch; there is a Fingalian tale attached explanatory of the name. Fionn and his mother came to blows with some giants in the Garve direction, and as he was getting the worst of it he seized his mother by the legs, threw her over his shoulder, and fled westwards. He stopped at this loch, and on taking the old lady down, found he had only the shanks of her, which he threw into the loch. A more rationalistic explanation may be found in the fact that the loch has an outlet at both ends.

Loch a' Chlaiginn—Skull loch; claigeann is commonly applied to a knob-shaped hill.

Loch Eadar dà Bheinn-Loch between two hills.

Na Beannanan Beaga—The little hillocks.

Coigeach—Cogeach 1502; Ladocchogith 1508; Coidgeach, 1538; Coygach, Blaeu; G. a' Chóigeach, Place of fifths; for which use of cóig cf. the five Coig's in Strathdearn, Cóig na Fearna, &c. Division of land into fifths is a common and ancient Gaelic practice, the best known fifths being the five fifths of Erin—cóig cóigimh na h-Eirinn.¹ Tradition makes the five-fifths of Coigach to have been Achnahaird, Achlochan, Acheninver, Achabhraighe, and Achduart—the five Ach's, 'na cóig achaidhean,' and this is the local derivation of the name.

¹ A Gaelic saying has it, "The cóig cóigimh an Eirinn, agus the cóig cóigimh an Srath-éirinn; ach 's fearr aon coigeamh na h-Eirinn; na cóig cóigimh Srath-éirinn;" there are five-fifths in Erin and five-fifths in Stratherin; but better is one fifth of Erin than the five fifths of Stratherin (Strathdearn).

Creag Mhòr na Coigich — The great rock of Coigach; In it is Allt nan Coisichean, Burn of the walkers, a resting place on the way to Ullapool

Coulnacraig—G. Cùl na Creige, Back of the Rock.

Achduart—G. Achadh Dubhard, Black-point Field.
Duart is a common name. Rudha Dubh-ard,
Duart Point.

Iolla Bheag—The little fishing rock; also An Iolla Mhór.

Horse Sound-G. Caolas Eilean nan Each.

Horse Island-G. Eilean nan Each.

Acheninver—G. Achd an Inbhir, Field of the estuary.

Achabhraigh—G. Achd a' Bhràighe, Field of the Upper part.

Badenscallie — Badskalbay 1617; Badinscally, Blaeu; G. Bad-a-Sgàlaidh, Clump of the place of spectres; Ir. Scál, spectre. Cf. Bothan Badsgàlaidh beyond Kildermorie, a place notoriously haunted. Local tradition derives the name from Sgàl, one of the three brothers who first settled Coigach. The second was 'an Gille Buidhe,' the Yellow Lad, who settled at Achiltybuie. The name of the third I failed to learn. They used to meet at a great stone in the moor about equidistant from the three, called Clach na Comhalach, Trysting-Stone.

Polglass—G. am Poll glas, the green hollow.

Achlochan—G. Achd an Lochain, Field of the little

Rudh' an Dùnain-Point of the little fort.

Achiltibuie—Badincarbatakilvy 1617 (read t for c); Achamuilbuy, Blaeu. The Gaelic is heard as Achd-ille-bhuidhe, Aichillidh bhuidhe, Achill bhuidhe. Local tradition derives as 'Field of the yellow lad,' or 'Cave (faic) of the yellow lad," and there are tales of the Gille Buidhe. But this is probably mere popular etymology, and it is to be feared that the first of the three Gaelic forms is a popular corruption to suit the story. The other two are similar to Achilty in Contin G. Achillidh, and may show the same root as Welsh uchel, high; cf. Oykell, Ochil.

Badentarbet — Badintarbat 1617; G. Bad an Tairbeirt, Clump of the Portage; the locks behind it are separated by a narrow neck, across which boats would be hauled.

Polbain-G. am Poll ban, the white hollow.

Dorney—Dorny 1617; G. an Dòirnidh, the place of rounded pebbles. The real old Dorney, G. an t-Seann Dòirnidh, is opposite Isle Ristol, to which it stands in the same relation as the Kintail Dornie to Ellandonan. There are here also rounded pebbles, and *Meall na Sgriodain*, Hill of the Scree, comes down to the water's edge; v. Dornie in Kintail.

Summer Isles—G. na h-Eileanan Samhraidh. The chief of these follow, the last being Isle Ristol.

Tanera—G. Tannara (Tawnnara); N. hafnar-ey, with usual prefixed t, Harbour-isle. The anchorage, G. an acarsaid, on the eastern side of Tanera, is well known on the west for its security. There

is another Tanera on the east of Lewis, near the Birken Isles.

Ardnagoine—G. Ard nan Gaimhne, Promontory of the Stirks; from its good pasture.

Caolas a' Mhuill Ghairbh—Narrow of the rough Mull or promontory; N. múli, a jutting crag; cf. Mull of Kintyre.

Sgeir Ribhinn—Lady Skerry; O.S.M. Sgeir Revan. Sgeir Neo-ghluasadach—Immovable skerry; Fastskerry.

Na Feadh'laichean—The shallow sandy channels between na Sgeirean glasa, the green skerries, and Carn Deas, South Cairn, and between the latter and Carn Iar, West Cairn; pl. of feadhail, a variant of faodhail, an extensive beach.

Bottle Island—G. Eilean a' Bhotuil; otherwise Eilean Druim-briste, Broken-backed Isle; there is a depression in the middle.

Priest Island—G. an Cléireach; the Cleric (never Eilean a' Chléirich).

A' Mhullagraich—? The place of bumps, or knolls.¹ Isle Ristol—G. Eilean Ruisteil; on the mainland opposite is *Allt Ruisteil*, Ristol Burn, which suggests that the original Ristol was on the mainland; N. hryss-dalr, Mare dale.

Altandow—G. an t-Alltan dubh, the little black burn; name of a township.

Reiff—Reiff 1617; G. an Rif (as Eng. riff), the reef; N. rif, a reef. The reef here is called Bogha a' Bhùraich, Reef of the bellowing.

Mullagrach occurs as an adjective, meaning, apparently, 'full of protuberances,' in the Poems of Egan O'Rahilly (Irish Texts Society, Vol. III.).

Loch na Totaig—Loch of the ruined homestead.

Faochag—G. an Fhaochag, 'the wilk,' a quaint name. Camas na Faochaige, Faochag Bay.

Rudha na Coigich-Coigach Point.

Camas Coille—Wood bay.

Achnahaird — Auchnahard 1617; G. Achadh na h-Aird, Field of the Aird. The Aird, or promontory, of Coigach, is a large district.

Loch Raa—L. Rha, Blaeu; G. Loch Ra, Red Loch; N. rauðr, red.

Loch Battachan—G. Loch nam Badachan, Loch of the copses.

Garvie Bay—G. Garbhaidh, seems to be the name of the stream from Loch Osgaig which enters the sea here; Rough River; cf. Garry. There is also Loch Garvie, a widening of the stream before it reaches the sea.

Loch Osgaig (6)—N. óss-skiki, Outlet-strip. O.S.M. Loch Owskeich.

Loch Bad a' Ghaill-Lowlander's-clump Loch.

Aird of Coigach—Dauachnahard 1617 (Dabhach na h-Airde); G. àirde na Cóigich, Promontory of Coigach.

Loch na Sàile—Loch of the Heel; from its shape.

Beinn an Eòin-Hill of the bird.

River Polly—G. Abhainn Phollaidh; also Srath Phollaidh, Strathpolly; Inbhir-Phollaidh, Inverpolly. Pollaidh is a river name, with the common river termination: River of Pools, or Holes.

Loch Sianascaig — N. sjónar-skiki, Observation strip. O.S.M. Loch Skinaskink.

- Cuthaill Mhòr and Cuthaill Bheag—The latter part is N. fjall, a hill; first part obscure. The names recur in the parish of Urray, where I have doubtfully suggested kúa-fjall, Cow-fell. More probably kví-fjall, Pen-fell, Fold-fell; cf. Cuidhashader, p. 270.
- Ruighgrianach—G. Ruigh-ghrianach, Sunny slope. River Kirkaig—Abhainn Chircaig; also Loch Kirkaig and Inverkirkaig; N. kirku-vík, Churchbay.
- Chil na Bioraich—(O.S.M. Chil na Beathrach); nook of the dog-fish (possibly of the heifer).
- Loch Veyatie L. Meaty (Blaeu); G. Loch Mheathadaidh; for the first part may be compared the numerous Lewis names in meatha, from N. mjó, narrow; terminal -aidh is probably N. á, river, d being all that remains of the noun qualified by mjó; 'the river of the narrow ——?' The loch would naturally be called after the river.
- Loch Doire na h-Airbhe—Loch of the copse of the wall. An old wall runs near the loch; cf. Altnaharrie. O.S.M. Loch na Doire Seirbhe.
- Loch an Arbhair—Loch of the Corn; O.S.M. Loch na Darubh. This loch and Loch a' Choin, Dogloch, have got transposed on the one-inch O.S.M.
- Loch Call nan Uidhean Hazel-loch of the isthmuses; there are four isthmuses round it. O.S.M. Loch Call an Uigean.

LEWIS.

The name of Lewis or Lews, Gaelic Leodhas, or popularly Leòdh's, appears in the Norse sagas as Ljóðhús¹ and Ljóðus²; and the contemporary Gaelic form Leódús is found in an Irish MS. of 1150.3 Only another instance of the name occurs, and this was the name of a town not far from Gothenburg, in Sweden, latterly known as Lödöse. This fact shows that the name is not special to either island or town. The attempts to derive it from Gaelic sources, such as Martin's (1700) leag, a marsh, have naturally failed. The latter part of the name is plainly Norse hús, a house, but—and this is very unusual—there is quite a plethora of root and stem forms available to explain the phonetics of the first part. Professor Munch favoured "the sounding house" (hljóð, sound): "people's house" (ljóð-) is just possible; the real meaning seems best found in Ljóða-hús, "house of songs or lays," in short a céilidh house. A farm-house or such devoted to more or less public entertainment, first must have given its name to a district and then to the whole island. Norse-Gaelic phonetics will not suit the favourite derivation of the Lewis scholars, viz.,

Magnus (c. 1100 A.D.) and Orkney Sagas.
² Hacon Saga.

Ljót-hús, "Leod's House," because the t of Ljót regularly becomes hard d. Its "higher parts" were called Hin Haerri, and later made into the Gaelic form of Na Hearradh, Englished Harris.

We shall first take in alphabetical order the chief Norse words that enter into the composition of names in Lewis.

- á, river: the River Creed or Greeta; G. Gride; grjót-á, shingly, gritty river; Torray, Thor-á, Thori's water; Laxay, Lax-á, salmon river; Gisla, G. Gìosla, gísl-á, ? hostage river, but Gísl is also a proper name; Avik, á-vík, river bay, at the mouth of the Galson river; Eirera, eyrar-á, beach river.
- bær, stead, town—very rare; Eoropie, G. Eðrrabaidh, beach-town; Crumby, G. Crumbaidh, Krum's town.
- Bakki, a bank; G. bac; hence the district of Back;
 Tabac, G. Tabac, t-há-bakki, High Bank; Bacavat, N. bakka-vatn, Ridge-loch.
- Bekkr, brook—Bec-amir, bekk-hamarr, the rock by the stream.
- Beit, pasture land—Beid-ic, pasture bay; Beid-ic-ean, pasture bays, at Cabag, Lochs.
- Bólstaðr, a homestead, appears in Bosta, Bernera. It is very common as -bost, at the end of names. Garrabost for Geira-bólstaðr, comes most probably from geiri, a goar or triangular strip of land. Shawbost, G. Slabost, sjá-bólstaðr, Sea-stead; Melbost, G. Mealabost; melr, bent grass, or a sandhill grown over with bent; Link-stead;

Swanibost, G. Suaineabost, Sweyn's stead; Leurbost, G. Liurbost, clayey stead (leir, clay); Crossbost, Cross-stead, Rood-stead; Calabost, from kald, cold, possibly from Kali, a proper name; Habost, high stead; also as Tabost.

Borg, a fort—Borve or Borgh is in Barvas; Boranish in Uig, borgar-nes, fort-ness; Boreray, borgar-ey, fort-isle; Dun-bhuirgh, a hybrid where

dun is tautological.

Buð, a booth, genitive búðar—Putharol, búðar-hol, hill of the booth, at Roineval; Tom Phutharol at Gisla; in the Flannan Isles is Màs Phutharol, buttock of Puarol; Gearraidh Phutharol is east of Eristadh in Uig. Putharam, búðar-holm, island of the booth, in Loch Roag. (Cleite) Putharamarr, buðar-hamarr, the rock of the bothy. These examples all agree in the change from b to p.

Dalr, a dale—Dell, G. Dail, the dale, with its divisions, Dail o' dheas, South Dell, and Dail o' thuath, North Dell; Laxdale, G. Lacasdail, lax-ár-dalr, salmon-river dale; Dibidale, G. Dìobadail, deep dale; Raonadail, reyni-dalr, rowan-dale; Swordale, G. Suardail, from svörðr, sward, grassy dale; Suaineagadail, from Sveinki, a derivative of Sveinn, Sweynki's dale; Bruadale, brú-á-dalr, bridge-river dale; Eoradale, G. Eòrradal, eyrardalr, beach-dale, cf. Erradale; Lundale, G. Lundal, hlunn-dalr, roller-dale (hlunnr was a roller for launching ships; also, a piece of wood put under a ship when beached in winter); Capadal,

kappa-dalr, champion's dale; Ulladale, Ulli's dale; Langadale, long dale.

Egg, an edge, ridge—Eig bheag and Eig mhór, little ridge and big ridge at Bragar moor; Druim na h-Eige, back of the ridge (a tautology), at Apt to be confused with G. eag, a notch. Ey, an island—appears terminally as -a, -ay, G. Orasay (a common name) is Orfris-ey, ebb-isle, an island which is joined to the mainland at low tides; the Gaelic equivalent is Eilean Tioram, Dry Island; Bernera, Björn's isle; Vatersay, vatns-ey, water-isle; Berisay, bergs-ey, precipice-island; Captain Thomas' byrgis-ey does not suit the phonetics. It was on the rock of Berisay that Neil Macleod made his three years' stand (1610-1613), before he was ultimately captured and executed.1 Risay, hrís-ey, brushwood isle; Rosaidh, hross-ey, horse-isle; Eilean Thorraidh, Thori's isle; Pabay, priest's isle; Rona, hraun-ey, rough isle; Stangraidh, stangarpole-isle; Flodday, fljót-ey, float isle; Tannray, t-hafnar-ey, haven-isle, cf. Tanera; Vuya, G. Eilean Bhuidha, bú-ey, house isle; Valasay, ? hvalls-ey, whale isle.

Eyrr, a beach—Eoropie, G. Eòrrabaidh, eyrar-bær, beach-town; Earshader, beach-settlement (saetr); Eàrrabhig, eyrar-vík, beach bay; Eirera, beach-river.

Fit, meadowland by the seaside or by a river— Fidi-gearraidh, Fitja-gerör, the enclosed meadow land; Fidi-geodha, the cove of the pasture land.

¹ Gregory, History of the Western Highlands, p. 336.

Fjara, ebb-tide—Feori-seadar (Fjori-shader), fjorusetr, the shieling by the ebb-tide.

Fjall, a fell, a hill—terminal as -val, -al, -bhal; Hestaval, hesta-fjall, horse or stallion hill; Cleitshal, rocky hill, from klettr; Grinnabal, green hill; Mealasbhal, ? Link-stead fell; Soval, sauða-fjall, sheep-fell; Cracabhal, kraku-fjall, crow-fell; Ròineval, hraun-fjall, rough-ground fell; Suainebhal, Sweyn's fell.

Fjörðr, a firth—Loch Seaforth, G. Loch Sithphort, sjà-fjörðr, sea-firth; Loch Hamasord, G. Loch Chamasort, hvamms-fjörðr, firth of the grassy slope; Eilean Iubhard or Eu-ord, ey-fjörðr, islefirth (transferred from the firth to the island).

Fors, a waterfall—Abhainn an Fhorsa, Fall river; Forsnaval, Fall fell; Forsnavat, Fall loch, both with suffixed article.

Gás, goose—Gais'a-murr or Gashamurr, goose rock; Gàs-cleite, Gasclete, goose-cliff; Gàs-sker, goose-skerry: Gàsaval, goose-fell or hill.

Gjá, a cleft—borrowed into Gaelic as geodha; from the genitive plural gjar we get Gidhur-ol, hill of the rift or chasm.

Gljúfr, an abrupt descent in the bed of a river, becomes Globhur; Loch a' Ghlobhuir (O.S.M. Loch a' Ghluair), loch of the abrupt descent. It also appears to take the form gleadhar with a Gaelic plural from Gleadhairean; Gleann Ghleadharean, in Carloway twice.

Gróf, a pit—Terminally gro, a very common stream ending; probably originally applied to streams

which cut their way through peat, cf. mó-gröf, a peat trench; Allagro, eels' stream; Clisgro, klifs-gro, stream of the cliff; Hallagro, hallr, a slope, stream of the slope; Hundagro, stream of the dogs; Molagro, stream of the pebbly beach; Fidigro, the stream of the meadow land; fit means meadow land by the seaside or by a river; Allt Miagro, narrow stream, allt being pleonastic.

Háls, neck, becomes in Gaelic hàis, l being dropped before s; Gob Hàis, point of the neck, at North Tolsta, where there is a neck between a rock and the land.

Hlada, to load—Lathamur, hlad-hamarr, loading rock, a projecting rock where ships could be loaded. It is also applied to steep rocks on the moor.

Holl, a hill—Toll, the hill, in Barvas and elsewhere; Tollar, a ridge at Laimishader, shows the plural hollar, the hills.

Holmr, a holm, islet, appears in Gaelic as Tolm, whence Duntuilm, in Skye; terminally it shrinks to (a)m. Craigeam, kraku-holmr, crow-isle; Greinam, green isle; Lingam, heather-isle.

Holt, rough hill ground — Erisolt, Erik's rough pasture or outrun; Neidalt, neyt-holt, the rough cattle outrun; Sgianailt, skjóna-holt, the holt of the dappled horse.

Hross, a horse—Rossay, hross-ey, horse-island, cf. Eilean nan Each; Rosnish, horse point, both at Marvig; Rossol, hross-holl, horse-hill, at Gress; Rosnavat, loch of the horses, on Laxdale Moor, with the article suffixed; Rosmul, hrossa-muli.

the ridge of the horses; Rosgil, at back of Cross-

bost, the gulley of the horse.

Klettr, a rock, cliff—Loch Rahacleit, rauðr-klettr, red-cliff; Breacleit, from breiðr, broad-cliff; Breasclete, breið-áss-klettr, broad-ridge cliff; Enaclete, enni-klettr, brow-cliff; Loch Mheathacleit, mjó-klettr, narrow-cliff; Sgiobacleit, skipaklettr, ship-cliff; Eacleit, ey-klettr, island cliff; Haclete and Taclete, há-klettr, high-cliff.

Kuml, a mound, burial place (Lat. cumulus)-

Tràigh Chumil, beach of the cairn.

Mjó, from mjór, narrow—Miagro, G. Meathagro, narrow stream; Meathadal, or Miadal, the narrow dale; Meathanish, or Mianish, the narrow ness; Meathacleit, the narrow cliff; Miasaid, at Loch Langavat and Loch Skibacleit, is for mjó-sund, narrow sound; also Cnoc a' Mhiasaid at Raanish.

Myrk, dark—Mircavat, dark loch, cf. Gael. Dubhloch; Mircol, dark hill, at Valtos; Uamha

Mhircol, cave of the dark hill, at Uig.

Nes, a ness, cape—Shilldinish, sílda-nes, herring-point; Steinish, stone-point; Roishnish, hross-nes, horse-point; Aignish, egg-nes, ridge or edge point; Stathanis, stödvar-nes, harbour-point; Callanish or Callernish, derived by Captain Thomas from kjalar-nes, keel-ness; but as there is no trace of the kj sound in the Gaelic pronounciation, this must be regarded doubtful; Aird Thoranish, Thori's point; Dùn Bhorranish. from Borgar-nes, fort-promontory; Breidhnis, broad ness; Ranish, roe ness; Līnish, flax ness; Phenish, fé-nes, sheep-ness; Griamanais, Grim's

ness; Arnish, eagle-ness; Drobhinish, from dröfn, spotted ness; Bratanish, from brattr, steep ness; Altanish, from alft, swan, swan-ness; Rudha Robhanish (the Butt of Lewis), from rof, an opening, Hole-ness—with reference to the "Eye of the Butt."

Neyti, from naut, cattle—Neidelan, neyti-land, cattle land, at Shader, Barvas, and Mealista; Neadavat, neyti-vatn, cattle loch; Naidaval, cattle hill; Neadaclif, the cattle's cliff; Neidal, at North Tolsta, cattle dale.

Papi, priest—Pabbay, priest's isle; Bayble, priest's town.

Sandr, sand—Sandwick, G. Sandabhaig, sandy bay; Sandavat, sandy loch.

Sauðr, a sheep—Soval, sauða-fjall, sheep-hill, thrice in Lochs; (Gearraidh) Shoais, sauða-áss, ridge of the sheep; Soray, one of the Flannan isles, sauðar-ey, sheep isle.

Setr, a residence, mountain pasture, dairyland—Shader, G. Siadair; Sheshader, sjá-setr, seastead; Cuidha-seadar, kvía-setr, fold stead; Laimishader, lamb-stead; Linshader, G. Lìseadair (i nasal), flax-stead, cf. Linside. G. Lionasaid, in Sutherland; Kershader, kjörr-setr, copse-stead; Ungashader, Ung's stead; Carishader, Kari's stead; Grimshader, Grim's-stead; Hamarshader, hammer stead; hamarr means a hammer-shaped crag, or a crag standing out like an anvil; Sulishader, pillar stead, or solan-geese stead; Earshader, G. Iar-seadair, ? beach-stead; Horshader, Thori's stead.

Sild, a herring—Shildinish, herring point; Sildam, sild-holm, herring-isle.

Skáli, a shieling, plural skálar — Scàilleir, the shielings, two hills south of Valtos, Uig.

Sker, a skerry or rock—Vatisker, vatns-sker, water-skerry, covered at high tide; Màs-sgeir, sea mew skerry; Sgarbh-sgeir, Skarfs-sker, Cormorant skerry; Hùnisgeir, húna-sker, young bear skerry; but Húnn may be a proper name; Cleibisgeir, ?from kleppr, a plummet, lump; Cobha-sgeir, kofa sker, young puffin skerry.

Skip, a ship—Sgiobadal, ship dale; Sgioba-geodha

in Rona, ship cove.

Staðr, a farm, stead, appears terminally as -sta. Tolsta, Tollosta (Blaeu), Toli's stead; Mealasta, Link's stead, from melr; Scàrasta, Skára-staðr, from skári, a young sea-mew; Eirasta, beachstead; Grimersta, Grim's stead; Sgiogarsta, Skeggi's stead; Mangarsta, múnka-staðr, Monks' stead; Torastaigh, Thori's stead; Cabharstaigh, ! kafa-staðr, diving-stead.

Stoth anth of it a tental are the Butt; Port a'

Stoth, south of it. a tautology.

Sund, a sound—Miasaid, a name recurring several times, mjó-sund, narrow sound.

Tjörn, a small lake, tarn—(Loch an) Tighearna in Bernera.

Uro, a heap of stones on the sea beach, or from a landslip—Urranan, at Barvas Moor, with Gaelic plural; Loch Urradhag or Ourahag, uro-vík, the bay of the heap of stones, near Arnol; another place of the same name is at the Carloway shore.

Vágr, a creek, bay, appears as -way, -ay,; Gael. -bhaidh, -aidh. Carloway, Karl's bay; Stornoway, G. Steòrnabhadh, stjórnar-vagr, steerage bay or rudder bay; cf. Loch Steornua in Argyle; Loch Thealasbhaigh, hellis-vágr, cave-bay; Leiravay, G. Lèurabhaigh, muddy bay; leir, mud; Loch Thamnabhaigh, hafnar-vágr, harbour-bay; cf. Hamnavoe and Hamnadale in Shetland; Tarravay, Thara-vágr, seaweed bay.

Vatn, water, a lake, appears terminally as -vat, Gael. -bhat. Grinnavat, green loch; Sandavat, sandy loch; Ullavat, Ulli's loch; Langavat, long loch; Baccavat, ridge loch; Tarstavat, t-hjartavatn, stag loch; Lingavat, heather loch; Grosavat, grassy loch; Allavat, eels' loch; Raoinavat, reyni-vatn, rowan loch; Scaravat, young sea-mew loch; Breivat, broad loch; Maravat, gull loch; Drollavat, from troll, haunted loch; Laxavat, salmon river loch; Tungavat, tongue-shaped loch; Seavat, sjá-vatn, sea loch; Strandavat, strand loch; Loch Mhileavat (from milli, between), between (the) lochs; Stacsavat, stakks-á-vatn, stack-river loch.

Vik, bay, appears terminally as -uig, -bhic; hence the parish of Uig. Miavaig, mjó-vík, narrow bay; Kiriwick, from kyrr, quiet bay; Seilibhig, seal bay; Brcivig, broad bay; Earavick, G. Iarabhaig, beach bay; Fivig, G. Fiabhaig, fjár-vik, sheep bay; Smiuig, Cave bay; Brataig, steep bay; Maravaig, sea-gull bay; Nasabhig, nose bay; Glumaig, Glumr's bay; Islivig, ís-hlið-vík, ice-slope bay.

ADDITIONS AND CORRECTIONS.

KINCARDINE.

Gleann a' Ghràig, between Strathcarron and Carn Bhren.

The large flat rock where tinkers camp by the roadside between Ardgay and Fearn is Leac a' Ghràig.

Eileag Bada Challaidh (also éileag Bad-cailidh), the Eileag of the Hazel Clump (near Amat). For eileag see Sian na h-Eileig. With callaidh cf. Bealach Collaidh. There used to be a saying in Kincardine that the people of old could never be starved into submission so long as they held Eileag Bada Challaidh and Cairidh Cinn-shàrdain, the weir of Kincardine. This famous salmon weir was near the Parish Church, and its name survives in Eilean na Cairidh, Isle of the Weir, now a nice field reclaimed from the sea.

Leac a' Chlumhain - Flagstone of the Kite, is a flat stone near the U.F.C. Manse; cf. Gledfield.

P. 4. Alltan nam Fuath—Burnlet of the Spectres, comes through the Gearrchaill, Short Wood, not Garbh Choille.

Conachreig—Combination of rocks; cf. Cona Glen, G. Conaghleann, etc.

Allt a' Bhramain—the Devil's Burn, flows through Ardchronie.

Caoilisidh-the Place of the Narrow.

An Claigionn—the Skull, is a hillock near Caolaig Bridge. Also, Ach-a-Chlaiginn, Field of the Skull; An Cragan Soilleir, the bright little rock; Poll nan Gobhar, Goats' Slack; Creag Ghlas, Gray Rock.

- P. 5. Clais a' Bhaid-choill—Hazel Clump Dell.
- P. 6. Crianbhad—Small Clump or Withered Clump, not Grianbhad of O.S.M.

- P. 7. Coylum, better from cuing-leum; same meaning.
- P. 9. Bard, common in the Reay Country, and derived from English ward; not Norse. Assireadh or assradh is elsewhere fasanadh, good hill pasture.
- P. 11. Meall na h-ùgaig, not Meall na Cuachaige. The latter is the O.S.M. form, which I was wrongly informed to be correct. I cf. Sròn 'n ugaidh.
- P. 11. Coire Bhenneit-Near Meall Bhenneit.
- P. 12. Creag(a) Raoiridh means Ryrie's Rock; cf. Leac Roithridh.
- P. 15. Loch Struaban. The MS. referred to is in the Advocates' Library, Edinburgh.
- P. 15. On last line read dheirg.
- P. 16. Abhainn dubhach-Unverified and doubtful.
 - " Allt Coire Ruchain, not Allt coir an Rùchain (O.S.M.).
- P. 17. Allt Eileag—Doubtless means Burn of Eileag's; for eileag, v. p. 237, and cf. Eileag Bada-Challaidh. ,, Oykell, G. Oiceil.
- P. 20. Achnagart—read enclosures.

EDDERTON.

- Altnamain—the Inn is called Tigh a' Mhonaidh, Meor House; also often "the Half-way House."
- Cnoc a' Chlaiginn—Skull Hill, a little to the south of Easter Fearn; otherwise called
- Cnoc Dubh eadar dà Allt a' Chlaiginn—Black Hill between two burns of the Skull. Here tradition locates a Scandinavian treasure.
- P. 25. Baile na' Foitheachan means Stead of the places of lawns or greens; faithche has come to be sounded foi'; cf. Foy Lodge.
- P. 26. Pollagharry—Pool of the Cutting; a thunderbolt once fell here, and made a cutting in the soil. Gearraidh in the other sense, N. gerði, is not found on the Mainland.
- F. 27. 1. 8, for "seems to be" read "is."
 - , Daan, cf. Introduction, p. l.
- P. 28. Cnocan na Goibhnidh should probably be Cnocan na' Gaimhne, Hillock of the Stirks.

- P. 29. Allt na Corrach read Allt na' Coireach.
- P. 30. Cnoc Thoreaill (O.S.M.), read Cnoc Chorcaill; also Coire
 - " Cnoc a' Chlachain: the clachan in question was rather the old church of Kincardine.
- P. 31. Dùn Alaisgaig means the Fort of Ali's Strip, N. Ali-skiki.

TAIN.

- P. 32. Baile-Dhubhthaich bòidheach, Dornoch na goirt,
 Scìobul nan ùbhlan, 's Bil an arain choirc;
 Eiribul nan coileagan, Dùn-Robain a' chàil,
 Goillspidh nan sligean dubh, 's Drum-muigh a' bhàrr.
 This, one of our best known topographical rimes, characterises Tain, Dornoch, Skibo, Bil, Embo, Dunrobin,
 Drummuie. Translation spoils it.
- P. 35. Cnoc nan Aingeal is the small hill, now cut through by the railway, north-west of the old chapel; the road to the cemetery crosses the cutting by a bridge.
 - " Cnocanmealbhain: read Cnocan Mealbhain, Hillock of the best grass.
- P. 36. An aideal cannot come from N. vabill; Norse & would here disappear in Gaelic.
- P. 37. 1. 3, drochaid an obh: bh is here sounded long; pronounced ow, with a lingering emphasis on w.
- P. 38. Muileann and Allt Luaidh: better Luathaidh.
- P. 40. l. 14. read dhuibh.

FEARN.

- P. 41. Balmuchy: muchaidh may be Pictish, cf. Welsh mochyn, a pig. If so the old form would have been Pitmuchy, with which cf. Pitmachie in Strathbogie.
- P. 43. Allan: Clay of Allan is in G. Criadhach Alain Mhóir,
 Clayey Place of Meikle Allan. The criadhach is a
 Gaelic echo of Pictish Allan, meaning apparently "a
 swampy place." Cf. the Pictish Lovat, root lov, wash;
 translated into Gaelic as a' Mhor'oich, the sea plain.
- P. 45. l. 10, read a' chailleach.
 l. 14, read Got; so also in l. 16, and p. 48, l. 29.
- P. 47. l. 8, read Rockfield.

Nigg.

- P. 51. Pitcalnie, G. Baile-chailnidh: this difficult name may be from the root seen in Gaulish, călěto-, hard, representing a primitive Călětoniacon.
- P. 53. Big Audle: derivation possible but doubtful. G. not found.
- P. 54. Sul Bà, read Sùil Bà.
- P. 56. l. 11, read dhuibh.
 - , Il. 12, 13, for an port read am port.
- P. 57. l. 20, read toin.

LOGIE.

At Shandwick Farm is a tiny burn called *Dowrag*, the Little Water, from O.G., dobur; cf. Aldourie, Dores, in G. Dobhrag.

KILMUIR.

- P. 63. 1. 23, read Smiths'.
 - Apitauld: the first syllable is àth, a kiln. There was of old a kiln close to the site of the present smithy, and the name applies only to that spot. The old ford on the Balnagown Water was lower down.
 - High up on the hill above Inchandown Farm is Clack Scipcil Odhair, Stone of the Dun Chapel; a large granite boulder, which is now near the Newmore march, and of old probably formed part of it.
- P 68. Strathrory: uar in the Reay Country means a landslip, as well as a torrent of rain; near the Coag there are great slides of boulder clay on the steep banks of the river. Cf. Allt Uaraidh, behind Abriachan, Inverness.
 - Plubag, the little "plumping" place; from a tiny gurgling burn; cf. an Uidh Phlubach.

ROSSKEEN.

- P. 70. Invergordon: in G. an Rudha, the Point; "I was in Invergordon," bha mi air an Rudha. I have also heard Rudha Nach-breacaidh. Port Nach-breacaidh, Invergordon Ferry.
- P. 71. Achnacloich: G. Ach' na Cloi', Field of the Stone. There must have been one stone in some way remarkable. In point of fact, there are some very large travelled boulders of granite in the place.

- P. 72. Above Cuillich is Bail a' Mhullaich, Summit Stead.

 Cuillich itself, G., Cuinglich, is better taken as cuinglaich, from cuinge, narrowness. The meaning is in any
 case the same.
 - " Coire-ghoibhnidh: better Coire Ghaimhne, Stirk Corry.
- P. 73. 1. 2. Mylne-chaggane of the record is still remembered as Muileann a' Chlagain, Mill of the Clapper. It was on the Strathrusdale river (or Black River), about 200 yards from its junction with the Averon. The straight, steep road, a quarter of a mile west of Tolly Farm, between the public road and the White Bridge on Averon was of old, "before it was made," called Cadha Fionntain, Finntan's Path, obviously an ancient name.
 - Nearly a mile east of Dalnacloich Farm, in the march between Newmore and Ardross, and close to the south side of the public road, is a big granite block called now Clach Ceann-a-mheòir, as if Stone of the Finger-tip. The story goes that here a lad's finger point was cut off to ensure his recollecting the position of the march. In 1571 it appears in an account of the marches of Newmore as "the marchstone called Clachinnumoir," which suggests the real name to be Clach an Neo' Mhôir, Stone of Newmore, of which the modern form is a corruption.

ALNESS.

- P. 75. Alness: cf. also Alauna, Alaunos, and Alaunium in Gaul (Holder: Alt-Celtischer Sprachshatz).
- P. 76. Balnacraig: parts of Balnacraig Farm, north of the public road, are called Caoilisidh, the narrow place or stripe; and the Siab; cf. siaban, a sand drift.
 - Dalgheal is locally pronounced in G. Dail-ghil, a locative form meaning "at the white dale." In English it is pronounced Dal-yil, thus proving its identity with the common Dalziel.
- P. 77 Fyrish; the spelling Foireis is inadequate: rather Faoighris.

 I fear that the name is Pictish.

- P. 78. An Lainn: also called Lainn a' Choirc, the Oat-flat or enclosure. The Blar Borraich is a somewhat extensive moor, and covers more than is contained in Lainn. The narrow spit of land between Allt nan Caorach and the Allt Granda at their junction is an t-Eilean Dubh, the Black Isle—a peninsula.
 - , Meall an Tuire: from some points near Glenglass School this hill is the perfect picture of a colossal boar.
- P. 79. Cnoc Coille Bhrianain I have now got as Cnoc Gille Mo-Bhrianaig, Hill of the follower of St Brendan. This is doubtless the genuine form. On Cnocan, the Hillock, in Glenglass, are Blar nan Ceann and Fuaran Blar nan Ceann, Moor of the Heads and Well of the Moor of the Heads, with legend of a combat. At Tigh na Creige moss is Fuaran Bod-muice. Fuaran Dhruim Dhuibh Ruigh Bhannaich, Well of the Black Ridge of the Bannock-slope, is behind Cnoc na Moine, Moss-Hill, in Glenglass. Fuaran Seachd-goil, Well of seven Boilings, is at Ruigh 'n Fhuarain, Well-slope, between Boath and Glenglass. It is said to bubble up through the sand in seven distinct jets. Torr a' Bholcain is a knoll near the path between B. and G. as one comes in sight of Torran Dubh Gob na Coille, Black knoll (at Swordale. the) Point of the Wood, is near the same path where the burn bends at right angles near the Boath peat-mosses. There is not a vestige of wood anywhere near it.
 - Clack nam Ban, The Women's Stone, is north of Kildermorie; so called from some women having perished there in a snowstorm while crossing from Strathcarron.
 - A' Chlach Goil, the Boiling Stone, is on the drove road between Strathrusdale and Ardgay. Those who used the road boiled water there.
- P. 83. Multory, better Pictish Moltomagos, wedder plain. The original Multovy was the level part; west of it, now part of the farm, was Baile nan Seobhag, Hawks' Stead. The long Clais at the back was reclaimed within the last thirty years or so.

P. 83. Céislein: there are two, viz., Céislein a' Choire Dhuibh and Céislein a' Choire Bhreac (sic). For meaning cf. Céis Coraind, Sow of Corann, the name of a hill in Ireland.

,, Averon: the termination -on more probably represents primitive -ona; Pictish. On the Averon below the intake to Dalmore is Poll a' Charrachaidh.

KILTEARN.

- South of Loch Glass is a rocky place called an Fhiaclaich, the Place of Teeth (O.S.M. Feachdach); also Beul na Fiaclaich, Mouth of the Tooth-place, and Coire Granda na Fiaclaich, Ugly Corry of, etc. Near this is Meall a' Chrimeig (long m). At west end of Caoilisidh, above the Lodge, is Meall-a-Bheithinnidh (? Mheithinnidh)—close ei; cf. Bealach Bheithinnidh. West of it is an Toman Coinnich, the Mossy Knoll, and between the two is Creag'ic Gille Chéir, Rock of the son of the Swarthy Lad.
- P. 87. Balcony: the narrow flat between the Allt Granda and Allt-na-Sgiach to the south of the public road is known in Gaelic as Innis a' Choltair, Coulter Mead. There is also Sgorr a' Choltair, Point of the Coulter, in Glenglass. Coltar is an early Irish loan from Lat. culter, and seems to have been applied to places from their shape, as it was to the razorbill (coltraich), from the form of his bill. Cf. Portincoulter, the old name for the Meikle Ferry, where there is a coulter-shaped point on the Ross side. The various Culters and Coulters, popularly derived from cultir, back land—a rather harsh and doubtful formation—may be compared. They are now pronounced Couter, in early spelling Cultyr, which phonetically represents the Scottish pronunciation before l became silent.
- P. 91. Claon Uachdarach, Upper Clyne, is now Woodlands.
- P. 92. On Allt na Làthaid is Drochaid na Làthaid, otherwise Drochaid Chrabart. Fèith Dhubh 'ie Gillandrais, Gillanders' Black Hag, is said to be on the march between Tulloch, Kildermorie, and Dianaich.

P. 93. Bealach Collaidh is the gap between Inchbae and Coirebhacaidh. Near it is Bealach nam Bròg, Gap of the Brogues, the scene of a famous fight between the Munros and the Mackenzies.

KILLEARNAN.

P. 146. l. 8, read fàilligh.

1. 12, for "of" read "cf."

CONTIN.

Clack Und(a)rain (possibly Chund(a)rain) is at the head of Strathconon. ? Cf. Coire Chundrain.

P. 154. Main, G. Meinn, is at the present day understood to denote the district of which Porin is part. This is about three miles east of Invermany. In view of its being a district name it is difficult to connect with G. meinn, ore; more probably Pictish; I root seen in G. meith, sappy; Welsh mwydo, soften.

Conon Bridge is in G. Drochaid Squideil.

KINTAIL

P. 179. Inverinate. For the dropping of dh in Inbhir-dhuinnid, cf. Inver-uglas for Inbhir-dhubhghlais; Aberdeen, G. Obair-eathain for Obair-dheathain. The possibility of this dropping of dh is always worth considering in cases where Inver or Aber is immediately followed by a vowel in Gaelic pronunciation, e.g., Abriachan, G. Ob'r-itheachan.

LOCHCARRON.

P. 199. Coire Fionnaraich—fionnar, cool is from fionn- or ionn-to, against, and fuar; M. Ir. indfhuar.

APPLECROSS.

About a mile west of Airigh-Dhriseach, Bramble Shieling, is Draoraig, N. dreyr-vík, Blood Bay.

GAIRLOCH.


P. 221. l. 4, faithir is probably fo-thir, under-land; it can hardly be the Irish fachair.

- P. 229. Rudha an t-Sàsain: the Sàsan is a rock on the lee side of which boats ride by the painter, which affords the most satisfactory explanation of the name.
- P. 239. Loch na Fideil: the Fideal, whose haunt was in this loch, was at last encountered by a strong man named Eòghainn. "Bha còmhrag eadar Eòghainn agus an Fhideal. 'Ceum air do cheum, Eòghainn,' ars' an Fhideal, 's i teannadh air an duine. 'Ceum air do cheum, a Fhideil,' ars' Eòghainn, 's e teannadh air an Fhideil a rithist. Mharbh Eòghainn an Fhideal, agus mharbh an Fhideal Eòghainn." There was a combat between Ewen and the Fideal. "A step on your step, Ewen," said the Fideal, pressing on the man. "A step on your step, Fideal," said Ewen, pressing hard in turn. Ewen killed the Fideal, and the Fideal killed Ewen. (It is worth noting that the Fideal is feminine.)

LOCHBROOM.

P. 255. Glutan, G. Glotan.

Bad-a-Chrònaidh and Clais Bad-a-Chrònaidh are at Bad-rallach; cf. Ardchronie.



INDEX.



INDEX.

Note.—The stress accent is indicated by a full stop placed before the accented syllable; e.g. Ach.duart is accented on the second syllable, Achilty on the first. In the case of obsolete names the accent is usually left unmarked.

Abbey of Fearn, xix., 40 Abhainn a' Chrò, 176 Abhainn an .Fhasaigh, 233 Abhainn an .Fhorsa, 267 .Bhuadhchaig, 198 .Bruachaig, 232 .Chonnain, 151 .Coilich, 183 .Conag, 176 .Crosan, 201 .Gaorsaig, 182 .Dhroma, 252 Ghlas, 220 Gleann na Muice, 242 Grùididh, 166 - Iù, 230 - na Fùirneis, 234 - nan Eun, 90 nan .Leumannan, 228 - Poiblidh, 18 .Raonaidh, 256 - Ruadh, 221 .Seile, 171 - Siaghaidh, 182 - Srath na Sealg, 243 - Tràill, 210 Abianemoir, 74 .Acairseid .Ghiuthais, 224 Ach-a-bhànaidh, 193 Ach-a-bhràigh, 258 Ach-a-.chonalaich, 184 Ach-a-dhachd, 176 Achadh an Droighean, 178 - Cul-a-Mhill, 218 - da .Tearnaidh, 185 - Ghill-Iosa, 21 - ghiùrain, 171 — nan .Uirighean, 228 Ach' a' .Ghargain, 185

Achan.ault, 160 Achan.darach, 185 Ach.arn, 81 Ach.duart, 258 Achen.drean, 256 Achen.inver, 258 Ach.iarnaig, 109 Achilti.buie, 259 .Achilty, 148 Achimmoir, 59 Achin.drean, 252 Achin.tee, 195 Achin.toul, 70 Achin.traid, 193 Ach.leach, 89 Ach.lochan, 258 Ach.lorachan, 155 Ach.lunachan, 252 Ach.martin, 120 Ach.more, 184, 250 Ach' nan . Cairidhean, 256 Achna.carry, 115 Achna.clerach, 163 Achna.cloich, 71 Achna.garron, 70 Achna.gart, 20, 172 Achna.goul, 78 Ach' na Fùirneis, 234 Ach' na h-Airde, 261 Achna.hannet, 19 Achna.hinich, 185 Ach na h-Uamhach, 19 Achna.sheen, 161 Achna.shelloch, 196 Achna.soul, 106 Achna.taghart, 172 Ach-negie, 243 Ach-ràilean, 53 Ach - ruigh-'n - fheadhail, 239 Achta.bannock, 106

Achtay.toralan, 186 Achter.cairn, 226 Achter.need, 97 Ach.vanie, 200 Aideal, 36 .Aignish, 269 .Airceal, 247 Aird of .Coigach, 261 Aird .Thoranish, 269 Airde Bhan, 203 Airie.cheirie, 170 Airigh Fhliuch, 5 - nam Bàrd, 217 - nan .Cruineachd, 206. xlv. - nan .Druineach, 215 .Alcaig, 115 Aldain.albanache, 60 Aldanaherar, 74 .Aldie, 35 Alladale, 8, 22 .Allagro, 272 .Allan, 43, 75 Allan.bank, 137 .Allanfield, 94 Allanglack, 137 Allan.grange, 137 Allan.rich, 137 .Allavat, 272 Allerton, 126 Allt a' Bhaid-choill, 245 - a' Bhaid . Rabhain, 244 - a' Bhealaich Eidheannaich, 92 - a' .Bhramain, 273 - a' .Chaoldoire, 221 - a' Chlaiginn, 15 - a' Choir' Aluinn, 156 - a' Choire Rainich, 102 - a' .Chonais, 199 - a' .Chuingleum, 230

Allta' Chuirn Dheirg, 204 - a' Ghlais-àtha, 11 - a' Ghlastuil Mhóir, 165 - a' Ghuail, 15 — a' Mheirbh - ghiuthais 15 - a' Mhuilinn, 246 — an t-Sagairt, 195 — an Damhain, 52 — an Eilein Ghuirm, 102 - an .Fhasaidh, 152 an Leothaid Ghaineamhaich, 177 an Leth-ghlinne, 248 an Ruigh Shleaghaich, 199 - an t-Srathain, 255 — an .Turaraich, 218 - an Uisge Mhath, 248 - Beithe, 165 - Chill .Eiteachan, 255 - .Clachach, 36 - Coir' a' .Chliabhain, 165 - Coir a' Chundrain, 102 Coire Lair, 176 - .Coire Mhàileagain, 175 Coire Rol, 209 - Coire .Ruchain, 274 - Doir-ithigean, 199 - .Domhain, 9 — .Dubhach, 123 - .Dubhag, 92 - .Ducharaidh, 161 - .Ealag, 17 Eiginn, 246 — .Eiteachan, 3 - .Fólais, 86, 87, 243 - Giuthas, 224 Granda, 90, 205 – Grùgaig, 30 - Gus-ligh, 168 Làir, 169 - Luathaidh, 38 - .Mhucarnaich, 169 - .Miagro, 268 - nan .Albanach, 60 - na Bana-mhorair, 102 - na Cailce, 91 - na Faic, 152 - nan Cnuimheag, 81 - nan Coisichean, 258 - na Fàinich, 154 - na .Fuaralaich, 72 - na .Fuirrid, 79 - na Glòmaich, 181

Allt na Guaille, 205 - na h-Annaid, 155 - na Mòine, 205 na h-Uamhach, 220 Alltna.main, 28 Allt nam Biast, 218 - na .Mucarachd, 205 - nan Caorach, 90 — nan Corp, 216 .Ormaidh, 238 .Rapach, 16 .Rapaidh, 68 - Ruisteil, 260 .Saraig, 220 Tarsuinn, 16, 68 .Tausamhaig, 205 Toll an .Lochain, 246 - Uamh' a' Chléibh, 221 - .Undalain, 175 Alltan Domhnuil, 5 Labhar, 212 - Mailis, 167 - Rabhraidh, 185 Almaddow, 74 Almond, l. .Alness, 75 Altan.dow, 260 .Altanish, 270 .Altas, 18 Alt.greshan, 227 Altna.breac, 163 Altna.harra, 224 Alt-na-.harrie, 250 Altna.lait, 92 Altna.skiach, 89 Alun, 76 Amat, 6, 18 An Airceal, 247 An Dà Mhàs, 207 Anan.caun, 231 Ankerville, 53 Annat, 53, 154, 155, 209, 249, lxiv. Aoineadh air chrith, 174 Aoinidh, 173 Apit.auld, 63, 276 .Applecross, 201, xiv., lx. Applecross Mains, 204 Arabella, 59 .Aradie, 107 Araird, 212 Arar, 107 .Arboll, 47 .Arcan, 106 Arcan.deith, 106, 133 Ardach, 186 Ardachath, 74

Arda.chulish, 164 Ard an t-Sabhail, 173 Ard.charnaich, 253 Ard.chronie, 3, 281 Ard.darroch, 193 Ar.delve, 186 Ard.essie, 245 Arde.vall, 126 Ard.gay, 4 Ard.heslaig, 207 Ardin.caple, 85, 86. Ardindrean, 251 Ardi.val, 35, 99 Ard.jachie, 33 Ard.lair, 234 Argyle, xv. Ard.mair, 255 Ard.meanach, 126, 130, xxiii. Ard.mhanaidh, 27 Ard.more, 26 Ard na Claise Móire, 205 Ardnadoler, 49 Ardnagaag, 68 Ardna.goine, 260 Ardna.grask, 109 Ard na h-. Eigheamh, 255 Ardnan.iaskin, 194 Ard nan Long, 253 Ard.narff, 184 .Ardoch, 82 .Ardochdainn, 125, 193 Ard.ross, 71 Ard.roy, 76 Ard-tulach, 178 Ar.dullie, 88 Ari.drishaig, 216 Ari.nackaig, 196 .Arity, 107 .Arkaig, 106 Arklet, 106 .Arnish, 270 Arnoche, 126 .Arpa.feelie, 136 Arrie, 140 .Arscaig, 189 .Arta.faillie, 146 Arthreis, 49 .Assarrow. 82 .Assynt, 78 Ath Darach, 209 .Athan .Salach, 45 .Attadale, 195, 205 Auch.ederson, 106 Auchna.gullane, 21 Auchnen.tyne, 123 Auch.onachie, 107

Auch.oyle, 64 Auchta.scailt, 246 Auchter.flow, 134 Auchter.tyre, 186 Auldmuiramoir, 59 Auldualeckach, 21 Auley, 38 Aultan.fearn, 73 Ault.bea, 236 Aultchon.ier, 167 Ault.dearg, 167 Ault.gowrie, 106 Ault.granda, 78 Ault.guish, 165 Aultna.sow, 189 Ault.vaich, 107 Avernish, 188 .Averon, 83, 1. .Avic, 264 Avoch, 132 Avon .Chalascaig, 254

Bac an .Airigh, 152 Bac an Aorigh, 243 Bac an Leith-Choin, 228 Bac nan . Cisteachan, 217 Back, 264, 272 Bada.chonachar, 66 Bada, chro, 223 Bada.crain, 250 Bad a' Chreamha, 194 Badaidh nan Ràmh, 223 Bad a' Mhanaich, 160 Badan.daraich, 20 Badan.tional, 223 Badan.luchie, 160 Badan Binn-eòin, 29 Badan . Vugie, 209 Bada.voon, 4 Bad.bea, 245 Bad.call, 71, 208, 245 Baddamhroy, 94 .Baddans, 83 .Badebay, 64 Baden.erb, 118 Baden.scallie, 258 Baden.tarbet, 259 Bad.fearn, 236 Bad.grianan, 122 Badi.caul, 187 Bad, luachrach, 245 Badna.guin, 61 Bad .Ormaidh, 238 Bad Rabhain, 244 Bad.rain, 116 Bad.rallach, 248

Bad-sgàlaidh, 84 Bail' a' Bhlàir, 139 Bail' a' .Mhinistir, 208 - an Achaidh, 6 - an .Donnaidh, 6 - an Fhraoich, 6, 41 - an Lòin, 6 a' Phuill, 51
Bean an Droidich, 7 Baile Chaluim, 6 Baile.charn, 24 Baile . Meadhonach, 6 - na h-àtha, 47 - na Creige, 154 - nam .Foitheachan, 25, 274 nam .Fuaran, 23, 41 - nan .Seobhag, 278 - Nodha, 144 - na Tòin, 59 Baile.sios, 221 Bail' . Uachdarach, 7 na Coite, 9 Bakerhill, 94 Bakki, 264 Bala.chladich, 46, 88, 118 Bal.aldie, 47 Balan.lochan, 73 Balan.rishallich, 72 Bala.vil, 119 Bala.vullich, 109 Bal.blair, 27, 43, 121 .Balconie, 87, xxv. Bal.cherry, 33 Bal.doon, 73 Bal.four, 65 Bal.galkin, 117 Bal.goil, 116 Balgun.eirie, 144 Balgun.loune, 145 .Balgy, 209 Bal.iachrach, 118 Balin.drum, 43 Balin.tore, 41, 143 Balin.traid, 65 Bal.keith, 34, xlviii. Bal.kil, 34 Wester Ballano, 123 Balla.chraggan, 60, 76 Balla.voulin, 78 Bal.leigh, 26 Balli.cherry, 122 Ballin.dalloch, 107 Ballin.roich, 43 Ballinsirach, 49 Balli.skilly, 122 Ballna.morich, 50

Bal.loan, 48, 81, 118 Bal.lone, 133, 215 Balma.carra, 185 Bal.mainach, 81 Bal.menach, 118 Bal.moral, 41 Bal.muchy, 41, 275 Bal.mungie, 129 Balna.been, 117 Balna.bruach, 46, 52 Balna.curach, 9 Balna.cra, 196 Balna.crae, 92 Balna.craig, 73, 76 Balna.gall, 36 Balna.gore, 42 Balna.gown, 63, 108 Balna.grotchen, 81 Balna.guie, 137 Balna.guisich, 71 Balna.hinsh, 21 Bal.nain, 5, 105 Balna.kyle, 137 Balna.paling, 52 Bal.nard, 78 Balna.touch, 38 Bal.nault, 154 Bal.no, 110 Bal.nuig, 47 Bal.reillan, 118 Bal.uachrach, 118 Bal.vack, 65 Bal.vaird, 119 Bal.vatie, 108 Bal.vraid, 110, xxv. .Banans, 126 Banchory, 152 .Bangor, 152 Barbara.ville, 65 .Barntown, 144 Bàrd, 8, 80, 81, 83 - an Asairidh, 9 - Gobhlach, 122 - Loisgte, 123 - Mhoire, 44 - nan Laogh, 81 Bayble, 270 .Bayfield, 53, 140 Bealach, 214 Bealach an t-Suidhe, 214 - Bheithinnidh, 234 - nan Corr, 105 - Ratagain, 172 Loch .Beannacharan, 152 Beannanan Beaga, 257 Bearnas a' Chlaidheimh, 60

Beauly, 40 Becamir 264 .Beidic, 264 Beidicean, 264 Beinn a' Chàisgein, 241 - a' Chaisteil, 102 — a' Chearcaill, 231 — a' .Chlachain, 202 - a' Chlaidheimh, 243 Ailiginn, 212 - a' Mhùinidh, 233 - an Eòin, 225, 261 - Bhan, 213 - Bhric, 224 - Clach an Fheadain, 29 — Damh, 214 - Dearg, 212 - .Dronaig, 191 — Eighe, 232 - Eildeach, 254 - Eunacleit, 252 _ .Feusaig, 196 - Fhada, 174 _ .Garaig, 36 - Ghobhlach, 248 - Lair, 237 - na h-Eaglaise, 209 - nan .Oighreagan, 30 - Ramh, 167 - Tarsuinn, 14, 74 - Ulamhie, 18 Beit, 264 Bekkr, 264 Bel.dornie, 180 .Bellfield, 136 Belma.duthy, 137 Belton, 138 Benacus, 152 Bennetefield, 9, 133 Ben .Attow, 174 - Garrick, 35 - Hope, 189 - Udlamain, 187 - .Wyvis, 102 .Bendealli, 79 .Berisay, 266 .Bernera, 266 Bennetfield, 11 Berry, hill, 131 A' Bhean-mhuinntir, 45 A' Bhiacaich, 168 .Blughasary, 256 Big Audle, 53 Big Sand, 227 .Bindal, 46 Binebreychst, 74

Binn Airigh a' Charr, 234 Birchfield, 19 Birkis, 121 Bishop's Kin.kell, 115 Blaad, 198 Black.dyke, 106 Black.hill, 53 Black Isle, xxiii. Black.stand, 126 Black.wells, 94 Blair, 108 Blair.dow, 144 Blair.foid, 134, xlviii. Blair.leath, 35, 139 Blar a' Chath, 45 - Earach, 48 - Liath, 35 - nam .Feadag, 145 Blarna.bee, 156 Blarna.coi, 141 Blarna.levoch, 251 Blar, ninich, 101 .Blaven, 224 Boar of Badenoch, 83 Boath, 80 .Bodach a' .Chléirich, 249 - an .Rudha, 45 - Beag, 15 — Mór, 15 Bodaich Dhubh Binn Eighe, 232 Bodha a' Bhùraich, 260 Am Bodha Ruadh, 228 Bog, The, 59 Bogan.durie, 88 Bog.bain, 36 Bog.buie, 115 Bog na h-. Eileig, 145 Bog of Shannon, 135 Boggie.well, 130 Bog.riabhach, 92 .Bogrow, 25 Bo.huntin, 148 Boisdale, 224 Boor, 230 .Boranish, 265 .Boreray, 265 Borve, 265 .Bosta, 264 Botagan, 215 Both Bhig, 80 Both Mhor, 80 .Bottacks, 101 Bottle Island, 260 .Braclach, 118 Brae, 19, 122, 230

Braean.tra, 73, 185 Brae.langwell, 9, 122 Brae.more, 252 Brae.vil, 138 Braes of .Ullapool, 254 Brahan, 104, xxv. Braigh . Thoiriosdal, 224 - Thollaidh, 73 Brakach, 74 Bran (River), 165 .Braonan, 84, 241 .Brataig, 272 Bratanish, 270 .Breabag, 183 .Breacleit, 269 Breac' radh, 73 .Breasclete, 269 .Brecklach, 198 .Breidhnis, 269 .Breivat, 272 .Breivig, 272 Brenachie, 59 Brin, 105, 241 Broom.hill, 65, 109, 130 .Broomtown, 50 .Bruachaig, 232 Bruadale, 265 Brucefield, 45 Bruich.glass, 123 .Bruthach na Cliubha, 240 na .Gearrachoille, 247 Brynletter 22 .Buadhchaig, 198 Buailna.luib, 236 Bun an Fhuarain, 5 Bun.chairn, 144 Bunda, lloch, 180 Burn.side, 123 .Burntown, 144 Burracks, 66 .Busbheinn, 224 Buttis, 39

Ca.baan, 107
Cabar, 161
Cabar Fuais, 90
Cabharstaigh 271
Cabhsair an Righ, 48
Cabhsair Mor, 48
Cabhsair Mor, 48
Cabrach, 61
Ca.buie, 169
Cachaileath Dearg, 226
Cadboll, 40, 89
Mount, 40
Ca.dearg, 9

INDEX.

Cadh' a' Bhàillidh, 168	Camas nan Gall, 173	Carn Mhartuinn, 159
- a' Bhreacaich, 52	- Ruadh, 208	— na Béiste, 243
- an Ruigh, 57	nan .Sanndag, 227	- na Breabaig, 183
- an t-Sagairt, 58	- nan .Ruadhag, 249	- na Buaile, 153
Cadha a' .Bhodaich, 57	- Raintich, 222	- na Cloiche Móire, 154
— cuil.lòsaidh, 57	Cambus.currie, 25, 33	— na Cré, 164
Dhubhthaich, 176	.Caochan .Fearna, 223	- na Fèith .rabhain, 160
- Fionntain, 277	Caol .Arcach, lxxiii.	— na Fir Fréig, 249
— Fliuch, 164	— Beag, 227	
	.Campaichean, 217	- na .Fuaralaich, 174
— .Iosal, 29	Camper.down, 123	— na h-Annaid, 155
— na .Biacaich, 168	Camray, 49	- nan Aighean, 102
— na Faoilinn, 204	Camus.donn, 194	— nan Dobhran, 191
— na Mine, 217	Camus.teel, 204	.Carnoch, 153
- nan .Caorach, 57	Camus towark 007	- Sgolbaidh, 153
- nan Damh, 24	Camus.terach, 203	— Sonraichte, 83
- nan .Sgadan, 216	Camus.linnie, 181	— Speireig, 14
- nan Suibhean, 57	Camus.trolvaig, 228	Carn.totaig, 68
- Neachdain, 56, 57	Can.ary, 38	Carn Uilleim, 156
- Port an Druidh, 57	Can.reayan, 111	— .Salach, 12
— .Sgriodaidh, 57	Caolas a' Mhuill.ghairbh,	Carr, 179
— Togail tòin, 57	260	Carr Mór, 237
.Caidhean, 153	.Capadal, 265	Carrie.blair, 25
.Cailleach, 45, 249, 252	.Capernich, 123	Carron, 1, 192, xxxi.
.Cailleach Head, 249	Caplich, 71, 86, 109	Carse of Bayfield, 53
Cairidh Cinn chàrdain,	.Carbisdale, 20	Car.tomie, 27
273	.Carishader, 270	.Casaig, 208
Cairnne na Marrow, 60	.Oarloway, 272	Castle Campbell, 182
.Chiseachan, 160	Carr, 179	Castle .Corbet, 46
Caisteal Cuil-bhaicidh,117	Carn a' Bhiorain, 247	— Craig, 52, 122
Caisteil na Cloinne, 2 5	- a .Bhreabadair. 246	— Gloom, 182
.Calabost, 265	Carnach, 248	— Grant, 68
.Calascaig, 254	Carna classar 102	— Hill, 67
Calatruim, 68	Carn a' Choin Dheire, 15	- Hill of Cromarty, 126
.Callanish, 269	- B Choiridh 243	_ Leod, 98
.Calldarais, 208	Carnan Cruithneachd,	Castle of .Avoch, xviii.,
Callechumetulle, 47	182, xlv.	132
.Callernish, 269	Carn an . Iomair, 195	Cromarty, xviii
Calna.kil, 206	- an Liath.bhaid, 12	xxiii.
	- an t'-Suidhe, 217	Dingwall, xviii.
.Calrossie, 58	.Càrnasgeir, 249	- Ellan.donan, 180,
.Camalt, 195 Camas a' Charr, 237	Carn.averon, 83	xix.
	Carn Beag, 237	— — Strome, xix.
— a' .Chlàrsair, 209	- Bhren, 11	.Castleton, 132
.Camasaidh, 224	— Breac, 197	.Cathair a' Phuirt, 227
.Camas a' .Mhaoraich,	- Chaoruinn, 159	— Bhan, 247
250	Cuinneag, 74	— Bheag, 225
an .Eilein, 207	Dres 900	Chruchoille, 232
— an Fhiodh, 244	— Deas, 260	— Ruadh, 229
— an Leum, 208	- Deasgan, 4	Càthar Dubh, 29
Camas .coille, 261	— Dubh, 29, 180	
— Drol, 209	— .éite,182	Cann an Ashaidh 120
.Camasie, 159	Ghluasaid, 174	Ceann an .Achaidh, 139
Camas .longart, 181	— Glas, 139	Locha, 208
- na .Faochaige, 261	— Gorm-loch, 165	— an òha, 188
- na .gaul, 245	— Iar, 260	Uachdarach, 83
- na h-Eirbhe, 224	— Iùrnain, 142	Ceanna.chruinn, 255
— nam Ploc, 222	— Màiri, 74.	.Ceapaich, 144
- nan .Dornag, 236	- Màthaidh, 26	A' Chailleach, 45, 249
<u>-</u> -		19

A' Chathair Dhubh, 222, Cnoc . Coinnich, 51 Cladh nan . Druineach, 200 246 — Phòrainn, 156 Chanderaig, 74 Phris, 244 .Chanonry, 120 Clais a' Bhaid Choille, 5 .Chapelton, 122, 124 Clais.darran, 111 Chapeltown, 110, 144 Clais.dhu, 66 Chaplainry of St Regule, Clais Druim Bhàthaich,83 127 Clais na .Comraich, 32 .Charleston, 139 - nam Mial, 81 .Claona, 233 .Charlestown, 225 A' Chathair Bhan, 247 .Claonaboth, 179 A' Chathair Dhubh, 246 Clàran, 144 Chipeanoch, 227 Clare, 89 A' Chraileag, 174 Clashna.buiac, 77 .Chulash, 29 Clasin.ore, 50 Cill .Chaointeort, 172 Clasna.muiach, 41 Cill .Fhearchair, 175 Clay.pots, 131 Cillean . Helpak, 49 .Cleibiegeir, 271 Cinn Liath, 197 .Cleitshal, 267 Clach Airigh a' Mhin-Clerk Island, 39 istir, 84 Cliff, 240 - a' Mhèirlich, 69 Cliff House, 240 - an .Fheadain, 29 .Clisgro, 268 Clootie Well, 60 - an .Tiompain, 99 .Bhenneit, 133 Clyne, 91 - Ceann.a.Mheòir, 278 Cnaigean na Leathrach. - .Charaidh, 56 155 Cnoc a' Bhoth, 80 - . Cheannli, 248 - a' Bhreacaich, 95 — Goil, 277 - Meadhon .Latha, 33 - Alasdair, 80 — a' .Mhargadaidh, 91 — a' .Mhinistir, 152 - na .bogairie, 25 - na .Comhalach. 258 - na h-Annaid, 155 - a' Mhòid, 62 — nam Ban, 278 - an .Araid, 119 - nan Con Fionn, 199 - an .Eireach, 145 - Ruaraidh Mhóir 'ic - an .Liathbhaid, 29 Caoigean, 202 Cnocan . Mealbhain, 35 - Seipeil Odhair, 276 Cnoc an dir, 107 - .Sgoilte, 165 - an Ruigh Ruaidh, 29 toll, 106 — an Sgàth, 222 Clach.uil, 106 - an Teampuill, 88 .Clachan .Biorach, 88 - an t-Sabhail, 23 — an t-Seilich, 73 Dhu, 106 - Dubhthaich, 179 - an t-Sithean, 73, 159 - Loch Bhraoin, 241 - an .Tuairneil, 180 Cladh a' Bhord Bhuidhe, - an .Tubaist, 16 248 - Bad a' Bhacaidh, 29 a' Chlachain, 192 - .Bealaidh, 46 - Ceann Loch .Beann-– Céislein, 83, 279 - Chlachain, 30 acharan, 156 - Chill Donnain, 248 Chòis, 119 .Churadain, 78 - Chroisg, 80 - Eilein Mhartainn, 255 .Chuireadair, 82 - Ma-Bhrl, 86 Coille .Bhrianain, 79. Mèinn, 156

- Inbhir-shannda, 238

- na h-Annait, 155, 249

Druima.langaidh, 48 - Dubh, 48 .Duchary, 83 .Ghaisgeach, 52 - Gille-.churdaidh, 130 - Lady, 29 — .le**a, 81** - Léith Bhaid, 79 - na Croiche, 62, 193, 254, 257 nan .Carrachan, 155, 222 - na .Fanaig, 119 — na h-àthan, 197 — na h-Iolaire, 164 - na h-ùige, 155 nan Aingeal, 35, 189, - nan .Culaidhean, 236 - nan .Leacachan, 81 — nam Mult, 195 - na Struidh, 28 — na .Tuppet, 12 Cnoc.navie, 71, liii. Cnoc Buigh Griag. 4 — Still, 67 Thorcaill, 30 — ùdais, 111. - .Vabin, 89 Coag, 61 Coast, 230 Cobhan, 224 .Cobhasgeir, 271 Cocked Hat Wood, 119 Cocklikinich, 50 .Coigach, 257 .Coileachan, 168 Coille .Eagascaig, 235 Coille-gillie, 203 Coille-righ, 181 Coillen, 49 Coilly.more, 70 Na .Coineasan, 212 Coir' a' Chonachair, 17 Coir' an t-Seilich, 16 - a' .Ghrianain, 165 Coire Attadale, 205 - an Fhamhair, 213 - Bhànaidh, 200 - Bheag, 167 - Bog, 11 Ceud Chnoc, 215, 216 .Dhomhain, 176 .Dhuinnid. 179

Feòil, 110

- .Fionnarach, 199

Coille na .Tobarach,

51, 54

- .Harail, 54

Coire . Ghoibhnidh, 72 - Lair, 196 - Mhàileagan, 7, 175 - Mhie Cròmuill, 211 Mhie Nòbuill, 211 - Mór, 15, 167 - nam Meagh, 8 - na Sòrna, 190 - nan .Aradh, 214 - nan Laogh, 165 - Riabhach, 167 - Rol, 209 - Liridh, 199 .Sgamadail, 204 - .Thollaidh, 73 - na Feòla, 213 - na Poite, 213 - nam Mang, 167 nan Each, 213 Còis Mhic' ille Riabhaich, 236 Cois na .Pollacharach, 238 Cold.home, 135 Cold.wells, 139 .Colington, 144 Colly, Cowie, 103 Colony, 126 .Comar, 149 .Commonty, 38 .Comrie, 149 Comunn nan Caochan. 167 .Conachreig, 91, 76 .Conaglen, 91 .Conaghleann, 91 .Conchra, 91, 186 Condate, 147 .Coneas, 91, 199, 242 .Conglass, 91 Connel Ferry, 185 .Conon, 149, xviii. Conon.brae, 117 .Contullich, 76, 91 .Contin, 91, 147 .Conval, 91 .Coppachy, 234 Corngrain, 145 Corn.hill, 9, 106 .Cornton, 117 .Corrachie, 133 An .Corran, 208 Corran, 82 - a' Bhaid.railleach, 248 .Corran Chill .Donnain, 248 Correbruoch, 74

Corrie.hallie, 110 Creag . Ghiuthsachan, 242 Corrie.muillie, 16, 164 Corrie.vachie, 90 Corrie.wick, 157 Corrina.gale, 115 Corry, 254 Corry.hallie, 246 Corry.halloch, 252, 257 .Corslet, 130 .Corvest, 9 Còs Dubh Bean a' Ghranndaich, 217 .Cotterton, 137 Coul, 148, xxv. .Coulags, 195 Coul.hill, 76 .Coulin, 196 Coul.more, 144 Coulna.craig, 258 Coulna.gour, 13, 119, 134 Courthill, 193 Cove, 229 .Coylum, 7 .Cracabhal, 267 .Craggan, 29, 50 .Craiceach, 207 Craig, 185, 220 Craig.breck, 139 Craig.darroch, 153 .Craigeam, 268 Craigie.how, 140 Craigpol.skavane, 22 Craig.roy, 27 Craigs, 10 Crannich, 72, 156 An Crasg, 226 Crask of .Findon, 118 Craskag, 68 An .Creachal Beag, 183 .Creachann nan .Sgadan, 84 Creag a' Bhainne, 110 - a' Bhoth, 80 - a' .Chaisil, 181 - a' Chait, 20, 61 - a' .Chaoruinn, 163 - a' Chóinneachan, 30 - a' .Chriabaill, 179 - a' Mhaim, 174 - an Dath, 218 - an .Fhithich, 101 - nan .Culaidhean, 225 - Bean an Tigh, 229 - .Challdris, 208 .Chlachach, 165 - Chomhaidh, 230 - Eabhain, 16

- Illie, 14 - Iucharaidh, 153 - Loisgte, 15 .Luathann, 221 - Mhaol, 48 .Mholach, 165 Mhór na Còigich, 258 - na .Baintighearna, 40 - na Ceapaich, 12, 248 - na Cille, 79 - na .Corcurach, 247 - na h-Uamha, 206 - nam Bord, 242 — nam .Botag, 218 — nan .Caolan, 212 - nan .Garraig, 191 - Rainich, 165 - .Raoiridh, 12 .Raonailt, 216 - Ruadh, 14 - Ruigh . Mhorgain, 220 Creagaidh-thòm, 138 Creagan na .Michomhairle, 222 Creagan nan Cudaigean, 226 .Criadhach . Alain Mhoir, Criathrach Buidhe, 218 Creed, 264 Creit a' .Chlobha, 140 Creitmantae, 47 Creitnacloyithegeill, 47 Crò of Kintail, 176 .Crochair, 117 Croftan.drum, 94 Croft.crunie, 143 Croftmatak, 38 Croftna.creich, 140 Croft.nallan, 109 Croftown, 252 Cròic Bheinn, 213 Croick, 10 Crois Cat.rion, 33 Croit .Bhreunan, 51 - na .Caillich, 5 .Cromalt, 159 .Cromarty, 124, xxiii. - Firth, 125 .Cromasag, 231 .Crombie, 125 Cromlet, 50, 70 Crom Loch, 14 Crosan, 201 .Crossbost, 265

Cross.hill, 135 Cross.hills, 71 Crostna.hauin, 115 Crownarecroft, 146 Crot Ganich, 50 — Kerk, 50 - Oich, 50 .Crowlin Islands, 216 .Crua'ruigh, 205 .Cruinn-leum, 205 Cruit Earach, 48 .Crumby, 264 Chaig, 206 Cuan Sgìth, Ixxiii. - .Uidhist, lxxiii. Cuidha.seadar, 270 Cùil a' Bhodha, 255 Cuil na . Bioraich, 262 .Cuilishie, 90 .Cuillich, 72 .Culach, 109 Cul.bin, 88 Cul.binn, 53 .Culbo, 121 Cul.bokie, 116, xxviii. Cul.cairn, 71, 92 Cul.chonich, 236 Cul.craggie, 76 Cul.duie, 203 Cul.eave, 9 Culin.ald, 52 Culin.ellan, 232 Culli.cudden, 122, xxvi. .Cullish, 50 Cul.liss, 53 Cul.muiln, 178 Culna. ba, 51 Culna.skiach, 89 Cul.pleasant, 38 Cul.rain, 20 Cul.vokie, 9 An Cumhag, 246 .Curin, 153 Currourecroft, 146 .Cuthaill Bheag, 111, 262 - Mhór, 111, 262 Cuyl.ohir, 184 Daan, 26, 1,

Daan, 25, 1.
Dabhaen .Ghruinneard, 25, 1.
Dal.breac, 156
Dal.crombie, 124
Dalna.croich, 155
Dalna.cloich, 71
Dal.navie, 71, liii.
Dal.neich, 72, 86

Dal.rannich, 61 Dail .Charmaig, 198 Dail .Mhartuinn, 198 Dal-.Bhearnaidh, 6 Dal-.Ghiuthais, 7 .Dallas, 27 Dalna.clerach, 67 Dal.reoich, 73 Dal.riada, xiv., xxiv. Dal.ziel, 277 Davach .Nachtane, 21 .Davach of .Kessock, 136 .Davidston, 125 Davoch .Carbistell, 21 .Davoch .Carn, 100 Davochma.luag, 100 Davoch.pollo, 100 .Deanich, 8 Decantae, xii., xxxi. Deidmanniscairne, 60 Dell. 265 .Delny, 65, xxv. .Diabaig, 212, 220 .Dibidale, 7, 265 .Dingwall, 93, xx. .Diollaid a' Mhill Bhric, 253 Dirrie.more, 252 .Diurinish, 188 Dóbhran, 27 Doch.carty, 100 Doch.four, 65 Dochna.clear, 101 Doir' a' .Chlaiginn, 209 — an Eala, 223 - .Aonar, 208 Doire Damh, 214 Doire .Leathann, 73 Doire Mhaol.laothaich. 219 Doire nam Fuaran, 219 - .Thao'udail, 195 Doireachan nan Gad, 224 .Dòirneag, 219 Don, l. Dorachan, 66 Dores, 135 Dorney, 259 .Dornie, 180, 259 .Dornoch, 180 Dorri.vorchie, 111 Dorry.gorrie, 164 Dorus.duan, 177 Dorus nam Bà. 50 Dos.muckaran, 161 .Douchary, 255

.Douglas Water, 90-Doune, 19 Dounie, 5, 27 .Dourag, 276 Dovaik, 21 Downilaern, 22 .Draoraig, 280 Dreim, 110 .Drienach, 256 Drimin.ault, 66 Drobhanis, 270 Drochaid Chaolaig, 7 - Faillidh, 146 - .Gharaig, 35 - na h-Uamhach, 200 - Poll .Druineachain, 200 - Cnoc a' .Chrochaire, 191 .Droitham, 110 .Drollavat, 272 Druentia, 153 .Druideig, 173 Druie, 153 Druim na . Ceardaich, 84. - na Gaoith, 68 - na h-Eige, 266 - nan Damh, 78 - nan Cnaimh, 174 Druim, 89 Drum.vaiche, 21, 83 Druman.croy, 46 Druman darroch, 154 Druman.guish, 165 Druman.riach, 155 Drum.buidhe, 165 Drum.cudden, 121 Drum.dil, 51 Drum.derfit, 133 Drum.dyre, 122 Drum.gill, 59 .Drummond, 87 Drummon.reach, 117. Drumna.marg, 143 Drum.ore, 144 Drum.runie, 256 Drum.smittal, 139 .Drymen, 87 .Drynie, 94, 138 Drynie Park, 145 .Duart, 187 .Duasdale, 256 An Dubh Loch, 233. Dubglas, 90 .Dubhag, 252 .Dubhchlais, 164 .Duchan, 89

Fasag, 211, 233

.Dugaraidh, 119 .Duich, Loch, 179 An Dùn, 61, 226 The Dun, 61, 193 Dun . Alaisgaig, 31, 275 Dun an Ruigh Ruaidh, 251 Dùnach Liath, 14 Dun.cow, 103 .Dùran Diarmid, 178 Liath, 14 Dùn . Bhorranish, 269 - .Bhuirgh, 265 - Canna, 256 Dun.riachie, 51 Dun.tuilm, 268 .Duncanston, 118 Dun.donell, 247 Dùn.gobhal, 61 - na Lagaidh, 251 Dun.more, 108 Dun.ruadh, 92 Dun.skaith, 33, 52 Dun.vornie, 115 Durna.muck, 245 .Durness, 188

Eacleit, 269

.Eaglais .Riabhachain, 172 .Eagon. 200 .Earavick, 272 .Earrabhig, 266 .Earshader, 266, 270 Eas an Tairbh, 24 Eas an .Teampuill, 195 Eas nan .Cuinneag, 213 .Easan na .Miasaich, 252 Easter Fearn, 20 Kin.kell, 115 Easter.tyre, 186 Eathie, 129 .Edderton, 23 Farm, 25 Eddirdail, xxiv. Eddirdover, 142, xviii. Eigg, 50 .Eiginn, 167, 205 Eigintol, 168 Eig.bheag, 266 Eig.mhór, 266 Eileag Bada .Challaidh, 273 Eileanach, 90 Eilean na .Cabhaig, 78

- a' Chaoil, 208

- a' Ghobhainn, 232

Eilean .Crithinn, 167 .Daraich, 247 - Druim Briste, 260 .Euord, 267 - na Beinne, 194 - na .Cairidh, 273 nan Ceap, 243
 nan Gall, 171 - Shildeig, 208 - .Thorraidh, 266 - Tioram, 189, 229 - Tioram, 228 Eilid, 244 Einig, 18 .Eirthire Donn, 236 .Eirasta, 271 .Eirera, 264, 266 Ekkjalsbakki, 18 Ellan.donan, 180 Elviemore, 49 Enaclete, 269 Enycht, 38 .Eoradale, 265 .Eoropie, 264, 266 .Erbusaig, 188 Erchite, 135 Ergadia Borealis, xv., xxiii. Erisolt, 268 .Erradale, 227

.Errogie, 101 .Essieh, 182

.Evanton, 92

.Etive, 182

Ewe, li. .Fadoch, 181 Fàillidh, 146 Fain, 247 Fàin . Braonach, 105 Faing.more, 206 .Fairburn, 105 Fairy.hill, 54 Faithche, 237 .Faithir an Roin, 230 Faithir Beag, 222, 229 Faithir Mór, 222, 229 Faithir . Mungasdale, 245 Na .Faithrichean, 248 .Fànaich, 5 .Fannich (Loch), 166 .Fannyfield, 92 Faochag, 261 Faoilinn, 204 .Farness, 125 .Farrlaraidh, 98 .Fasadh, 185

Fasa.grianach, 253 Feadan Mór, 230 readh' laichean, 260 Fearn, 30, 40 .Feannagan-Glasa, 227 Fearn.beg, 206 Fearn.more, 206 Fe.bait, 110 Fedden.hill, 131 Fedderat, 96 Fèith . Rabhain, 237 - .Chaisgein, 241 - .Chuilisg, 230 .Fendom, 5, 34 Feodhail, 237 .Feoriseadar, 267 Ferin.donald, xxiv. Ferin.tosh, 114, xxiv. Fyrnewer, .Fernewyr, XXV. .Fernaig, 185 .Feshie, 128 Fetter.angus, 96 .Fettes, 144 .Feur-lochan, 91 Feur Mor, 14 Fiaclaich, 279 .Fiaclachan, 238, xliv. .Fiddlefield, 109 .Fidegro, 268 .Fidigearraidh, 266 .Fidigeodha, 266 .Findglas, 89 .Findon, 116 .Fivig, 268 Fionn Abhainn, 199 .Fionnaltan, 197 Fionn Bheinn, 170 Fionn Loch, 239 Fireach, 163 First Coast, 238 Fisher Croft, 50 Fisherfield, 242 .Fleucherries, 123 .Flowerburn, 131 .Flowerdale, 225 House, 225 .Flodday, 266 Fluchlady, 88 Fodderletter, 96 .Fodderty, 96 Fo ais, 234 .Fordon, 96 Foreste de Rannach, xxv. Forestercroft, 145 Forsin.ain, 105

.Forsnavat, 267 For teviot, 96 .Fortrose, 128 .Foulis, 86 .Fowlis, 86 Foy Lodge, 237, 253 .Foyers, 221 Fra.watter, 21 Freuchie, 68 .Frithard, 191 Fri.vater, 12, 21 Fuaid, 213 Fuaran an dir, 28 Fuaran Bean .Mhuiristean, 60 Fuaran Bod-muice, 278 Fuaran.buy, 89 - Dhà' idh, 38 - Seachd-goil, 278 .Fuar-tholl, 197 .Fuartholl Beag, 168 - mór, 168 .Fura İsland, 228 Furene, 66 .Furness, 234 .Fyrish, 77, 277 Gad.caiscaig, 254 Gaineamhach Smiùthaig. 220

Gairbhe, 232 .Gairloch, 220 - Hotel, 226 .Galanaich, 24 Gallow Hill, 48, 126, 145 Gallows Hill, 117 .Gamhnaichean, 244 .Gamrock, 131 Gar nan Aighean, 7 .Garaidh nam Broc, 218 Garbat, 26, 162 .Garbhalt, 7 .Garbhleitir, 61 .Garbhan Còsach, 173 .Garbhlainn, 197 Gareloch, 220 .Garguston, 144, 183 .Garrabost, 264 .Garraran, 74 .Garrick Burn. 35 .Garty, 64 .Garvan, 252 .Garvary, 11 Garve, 161, 162 .Garvie Bay, 261 .Gasaval, 267 .Gascan, 208

Gàscleite, 267 Gàs-aker, 267 .Gaza, 46 Gead a' Chòis, 230 Gead Dubh, 230 .Geanies, 47 .Gearraidh .Phutharol, 265 .Gearrchoille, 4, 274 .Geddeston, 135 .Geelyum .Melpak, 49 a' Ghairbhe, 232 Gidhurol, 267 Gil.christ, 108 Girthcroce, 62, lxvi. .Gisla, 264 .Giùsachan, 242 .Giuthais .Mosach, 8 Giuthas Mór. 232 Giùthsach, 66 Gizzen Brigs, 37 Glac Dhubh a' Chais, 217 Glac na Senshesen, 223 Glack.our, 253 Glac.our, 155 .Glagaig, 54 Glaic an .Dubhaig, 139 Glaic an Righ .Chonanaich, 249 nan Cléireach, 79 Glaick, 72, 80, 83 Glaickar.duich, 139 Glaicker.duack, 110 Glaick.more, 137 .Glaischoille, 21 Glasbheinn, 198 .Glascarne, 74 Glas.carnoch, 165 .Glascharn, 154 .Glaschoille, 10 .Glascairn, 117 .Glas-sgeir, 217 Glass River, 90 .Glastullich, 35, 59, 255 Gleann 'a Ghràig, 273 Choilich, 183 Coire .Chaorachain. 246 .Ghleadharan, 267 Loch Ach.alla, 254 - Lic, 176 - na Speireig, 90 — na Sguab, 263 - Shiaghaidh, 182 Sgathaich, 102 .Gleanna Garbh, 242

.Gledfield, 4

Glen .Alladale, 61 - Beg, 21, 165 - .Calvie, 7 .Conrie, 152 .Docharty, 239 - Dubh, 230 .Elchaig, 181 .Evaig, 137 .Finglas, 90 Glass, 90 .Grivie, 183 Glen.iak, 107 Glen .Lyon, 199 - Mark, 86 Glen.markie, 86 - Marxie, 163 Glen.meanie, 153 Glen.moir, 21 Glen.more, 8 Glen.muick, 242 Glen of Scotsburn, 61, 62 Glen.shiel, 171 Glen.uag, 157 Glen.udalan, 187 Glen .Urquhart, 126 Globhur, 267 Glòmach, 181 Gloume, The, 182 Gluich, 24 .Glumaig, 272 .Glutan, 255, 281 Goatfell, 224 Gob-a-Chùirn, 167 Gob Hais, 268 — nan .Uisgeachan, 218 Goirtean na h-Airde, .93 Gooseburn, 132 Gorlinges, 39 .Gorstan, 196 - of Garve, 162 Gortan, 89 Gòt a' choire, 48 - nan Colman, 45 - nan Cat, 45 Gowrie, li. Gracefield, 135 .Greeba, lvii. lvix. Green Dasses, 218 Green.hill, 126 Green.leonachs, 118 Greinam, 268 Griamanais, 269 Grianbhad, 6, 274 .Grimersta, 2/1 Grimshader, 270 .Grinnabhal, 267 .Grinnavat, 272

.Grosavat, 272 Grudie, 166, 231 Gruids, 166 .Gruinard, 5

.Habost, 265 .Haclete, 269 .Haddo, 111 .Hallagro, 268 .Halloch, 153 .Hamarshader, 270 Hardnanen, 49 .Harris, 264 .Hartfield, 111, 204 .Heathfield, 68 .Hebrides, xxvi. .Hestaval, 267 .Highfield, 109 Hill of Nigg, 53 .Hillock, 131 .Hilton, 9, 27, 41, 46, 108 Horse Island, 258 - Sound, 258 .Horshader, 270 .Hughstown, 108 .Humberston, 94 .Hundagro, 268 .Hunisger, 2/1 Hunting Hill, 36 Hurdy Hill, 141

.Immer, 195 .Inbhir, 75 Inch.bae, 102 Inch.breky, 70 Inch.coulter, 279 Inch.fuir, 65 Inchin.a, 244 Inchin.down, 70 Inchin.taury, 24 Inch.lumpie, 73 Inch.nairn, 184 Inch.navie, 71 Inch.rory, 101 Inch.vannie, 100 Inish.glass, 234 Inner.athy, 33, 37 Innerladour, 49 Inner.many, 153 Innis a' Bhaird, 235 - a' Chrò, 176 Bheag, 48Lòicheil, 190 - Mhór, 36 - nan Damb, 19 Insch, 134 Inver, 38, 75 Inver.aithie, 129

Inver.alligin, 212 .Inveran, 235 Inver.arity, 107 Inver.asdale, 229, lv. Inver.bane, 208 Inver.breakie, 69 Inver.broom Lodge, 252 Inver.carron, 8 Inver.coran, 153 Inver.gordon, 70 Inver.iavenie River, 241 Inver.inate, 179 Inver.lael, 253 Inverlochslin, 58 Inver.many, 153 Inver.oykell, 18 Inver.polly, 261 Iochdar-thire, 186 Iolla Bheag, 258 Iolla Mhór, 258 Isle Ma.ree, 239 Isle Martin, 255 Isle .Ristol, 260 .Islivig, 272 Is.teane, 139

James Temple, 141 Jamestown, 105 Jamimaville, 123 .Janetown, 194 John Baptist's Well, 65

Kandig, 47, 49 .Katewell, 87 Kean.chilish, 255 .Kenmore, 207 .Keppoch, 101, 179, 248 .Kernsary, 234 Kerry River, 225 .Kerrysdale, 225 Kershader, 270 Kessock Ferry, 136 Kil.choan, 91 Kil.coy, 143 Kildary, 63 Kilder.morie, 79, 84 Kil.donan, 248 Kil.dun, 94 Kill.earnan, 142 Kill.en, 134 Killie.huntly, 148 Kill.ilan, 181 Kill.in, 94 Killochir, 184 Kilma.chalmag, 19 Kil.martin, 120

Kil.muir, 136 — Easter, 63 Kilpottis, 47, 49 Kilstane, 47 Kil.tarlity, 58 Kil.tearn, 85 Kin.beachie, 121 Kincaldrum, 100 Kin.caple, 86 Kin.cardine, 1 Kin.cora, 115 Kin.eraig, 70 Kin.curdy, 130 Kin.deace, 53, 66 Kin.ellan, 99 King's Bridge, 63 - Causeway, 36 Kin.kell, 115 Kin.loch, 80, 90 Kinn.airdie, 94, xxv. Kinna.moin, 189 Kinn.eil, xliv. Kin.nettes, 97, 111 Kin.rive, 67 Kin.sale, 178 Kin.tail, 178 Kin.veachy, 121 .Kiriwick, 272 .Kirkan, 165 Kirkchaistull, 74 Kirkin.tilloch, xlix. Kirk.michael, 121 Kirk.sheaf, 35 .Kirkton, 122, 189 Kishorn, 192 Knockan.dialtaig, 113 Knockan.toul, 89 Knockan.cuirn, 39 Knock.bain, 94, 136 Knock.breac, 35 Knock.farrel, 98 Knock.muir, 134 Knockna.cean, 35 Knockna.har, 42 Knokangirrach, 47 Knokdaill, 21 Knokderruthoill, 74 Knoknapark, 64 Knoknasteraa, 74 Kyle of Loch.alsh, 187

Lag an Dùin, 193 .Lagaidh Dhubh, 212 .Lagan na .Comraich, 203 Laid, 238 .Laikgarny, 22 Lainn, 78 .Lainnsear, 139

Laimishader, 270 An Lair, 233 Lair, 196, 212 Lairg, 36 Lambton, 126 Lamentation Hill, 20 Langadale, 266 Langavat, 272 Langwell, 9, 18, 204, 256 Larachanti.vore, 242 Lathamur, 268 Laxavat, 272 Laxavat, 272 Laxavat, 272 Laxavat, 272 Laxavat, 274 Laxavat, 275 Leab Bhàtair, 12 Leab' a' Bhruic, 14 Leac an Duine, 27 Leac Dhonn, 249 — Mhór na Clè, 254 — nan Saighead, 224 — Roithridh, 226 Leacachan, 172 Lealty, 82 Leanaid, 159 Leanaid, 159 Leanaid, 161 Learnie, 129 Leat.caum, 50 Leathad a' Bhogaraidh, 25 — .Cartach, 102 Leathad a' Chruthaich, 95 — .Chalascaig, 254
— nan Saighead, 224 — .Roithridh, 226 .Leacachan, 172 .Lealty, 82 .Leanaidh. 159
Leat.caum, 50 .Leathad a' .Bhogaraidh, 25 — .Cartach, 102 .Leathad a' Chruthaich, 95
— an aon Bhothain, 219 — .Leacachain, 252 — .Riabhach, 79 .Leault, 82 .Lechanich, 29 Leck.melm, 254 Led.gowan, 161
Leinster Wood, 61 Leiravay, 2/2 Leisgeig, 56 Leith Chreig, 230 Leithdach Mèinn, 154 Lernock, 129 Leth Allt, 179 Letteray, 22
Letter.fearn, 172 Letternaiche, 22 Letterneteane, 22 Letters, 10, 251 Lettoch, 111, 145 Leum .Ruaraidh, 167 .Leurbost, 265 Lewis, 263 .Liathach, 210

```
.Lienassie, 90, 178
 Lime.kilns, 135
 .Lingam, 268
 .Lingavat, 27
 .Linish, 269
 Linne na h-Annaid, 249
 — Ràrsach, lxxiii.
  - Sgainne, 2
  - Sgitheanach, lxxiii.
 Linnie, 145
 .Linshader, 270
 Lint Pools, 64
 Little . Daan, 26
  - .Dallas, 27

    Loch Broom, 245

  – Minch, lxxiii.
Little Sand, 227
 Loan.dhu, 42
Loan.reoch, 72
 Loan.roidge, 81
Loanteanaquhatt, 48
Loch Ach.all, 254
 - Achilty, 163

Airigh 'ic Criadh, 226
Ala, 133

 - Alsh, 184
— Anna,
— a' .Bhadaidh .Shamh-
    raidh, 230
  - a' Bharranaich, 197
- a' .Bhealaich, 176
- a' Bhràghad, 242
— a' .Chapuill, 78
 - a' Chlàrain, 163
- a' Chràicich, 207
— a' Chroisg, 256
- a' Chuilinn, 150
- a' .Gharbharain, 169
- a' Mhàgraidh, 79
 — a' .Mhuilinn, 154, 204

    an .Airceil, 247

— an .Arbhair, 262
- an Droma, 163
- an Eich Bhain, 163
- an Eilich, 244
— an Lòin, 214
 - an Turaraich, 215
Loch Bad a' Bhàthaich, 84
--- a' Ghaill, 261
— — na h-Achlaise, 223
— — na Sgalag, 225
- Battachan, 261
- Bealach nan Cuilean,
   91
  .Beannacharan, 152
— Bhùra, 230
- Broom, 241
- Buidhe, 61
```

```
Loch Call nan Uidhean.
    262
   Calvie, 190
— Carron, 192
- Carron Village, 194
— a'.Chlaiginn, 257
  - Clair, 197, 223

    Clais na Cré, 47

  - Cluaine, 176

    Coireag nam Mang,

    159
- Coire .Feuchain, 91
- Coire Fionnaraich.
    199
-- Coire Làir, 169
- Coir' na Meidhe, 17
- .Coulin, 196
   .Coultrie, 214
- Craiceach, 207
- Cran, 161
- Cruoshie, 191
- Damh, 214
- Doire na h-Eirbhe.
    239, 262
 - Dring, 228
— .Droma, 169
— .Dughall, 196, 215
 - Eadar da Bheinn, 257
- .Eiginn, 246
— Eye, 42
 - .Fannich, 166
- Feadhal Feas, 239
— Fyne, xii.
— .Gaorsaig, 182
 - Garve, 162
— Ghiùragartaidh, 235
- a' .Ghlobhuir, 267
— Glass, 90

    Gobach, 214

- Gobhlach, 91

    Hamasord, 26?

  .Kanaird, 256
- Laichley, 135
- Lapagial, 35
— Ligh, 135, 168
- Long, 183
- Loyne, 177
  Luichart, 164
— .Lundie, 213

    Lungard, 182

  .Lurgainn, 257

    Maoil na h-. Eileig,

   239
 – Ma.ree, 239
 - .Meiklie, 157
 - .Mheathacleit, 219
 - Mhio .Mharsaill, 19
- .Mhileavat, 272
```

- Lunndaidh, 158

Buidhe, 181

Maravaig, 272 Maravat, 272

Marecroft, 146

Marybank, 60

- Diabaig, 207

.Mashie, 128

.Mas-sgeir, 271

Meaghlaich, 8

Mealasta, 271

245

Mealasbhal, 267

Meathacleit, 269

Meathadal, 269

Meathanish, 269

Meall na h-Airde, 194

- a' Bhuirich, 256

- a' .Chaisteil, 102

- a' .Chaoruinn, 249

a' .Chrasgaidh, 252
a' .Chrimeig, 279

- a' .Ghrianain, 102

- nam .Madadh, 15

— an t-.Sithidh, 246 — an .Torcain, 165

.Meallan .Udrigle, 238

Meall an Tuirc, 78, 83,

- nam .Peithirean, 168

- na .Rainich, 14

- a' Ghuail, 90

xxxii.

Mas Aird.hesleig, 207

- na h-. Araird, 207

Mas . Phutharol, 265

na h-Eirbhe, 250

Maoil an .Tiompain, 247

.Mealbhan .Mungasdail,

- .Chalascaig, 254

Maol an Uillt Mhóir, 205

.Cheanndearg, 174, 197

Loch . Mhiosaraidh, 91 - Moir, 84 .Monar, 190 - na .Cabhaig, 218 - na .Cathrach Duibhe, 238 na Cléire, 244 - na .Coireig, 248 - na Croic, 163 - na .Fideil, 239 na h-Airbhe, 250 - na h-Oidhche, 214, 225 - na h-Uidhe, 42, 248 - na .Lagaidh, 247 - na Làrach Blàire, 154 - na .Leitreach, 181 - na .Maola .Fraochaich, 214 - va Saile, 261 - na Sealg, 245 - na .Shanish, 223 - na Still, 169 - nam Breac Athair, 223 - nam Buaineachan, 225 - nam .Frianach, 215 - nan Amhaichean, 91 - nan Còrr, 178 - nan .Cuigeal, 46 - nan Dailthe.an, 235 - nan .Druidean, 91 - nan Eun, 22 nan .Tunnag, 26 Neimhe, 210 - Osgaig, 261 - Prille, 169 - Raa, 261 - Rahacleit, 269 Reraig, 194 Rosque, 160 .Seaforth, 267 .Sgamhain, 196 .Sgolbaidh, 154 Sguata Beag, 223 .Sheriff, 118 .Sianascaig, 261 Slin, 42 Still, 67 Struaban, 15 .Thamnabhaigh, 272 .Thealasbhaigh, 272 .Totaig, 261 Tuath, 170 Uaill, 215 .Uanaidh, 35 .Urradhag, 271

.Veyatie, 262

Lochaidh Bhraoin, 241 .Mhuireagain, 183 Nid, 243 Lochan a' Chlaidheimh, 60 - an Diabhaidh, 243 - an. .Iasgaich, 197 - Giuthais, 242 - Gobhlach, 197 - Mealaich, 228 - na Bearta, 242 - na .Caoirilt, 244 - na .Fuaralaich, 174 - nan .Tunnag, 57 - Phoil, 18 - .Sgeireach, 14 .Logie, 58, 251 Logie.side, 119 Lon.ban, 205 Lòn Coire . Chràbaidh. 196 Dialtaig, 5 Lone.more, 227 Lone.vine, 65 Lon nam Ban, 60 Lonteana.quhatt, 48 Longa Island, 227 Lorg.buie, 78 .Luachar Mhór, 23 Lùb a' . Chlaiginn, 102 Lùb a' .Ghargainn, 144 Lub .Coinnich, 10 Lub.croy, 17 Lub.fearn, 165 Lub.riach, 165 Lugi, xii. Luib, 160 Lum.lair, 81, 85 Lundale, 265 Lundie, 158, 189

Maoil, lxxiii.

Maoil . Choinnl'mas, 159

- .Aoghaireachaidh, 213 .Lundin, 158 - Aundrary, 225 Mac us .Mathair, 246 - .Bheithinnidh, 234 - .Bhenneit, 11 .Macan .Earach, 203 Machair Rois, xi. - .Dheirgidh, 20 Màileagan, 172 - .Gainmheach, 205 Main, 153 - Gorm, 218 - Leacachain, 252 Mam, 153 - Loch Uaill, 215 Mal.ruba, lxi. - Mhic .Iomhair, 165 Mamag, 183 - na .Cliubha, 240 Màm a' .Ghiuthais, 232 Mulcanan, 215 - na Cuachaige, 11, 274 - nan .Doireachan, 213 Màm .Sabhal, 183 Manachainn Ross, 110 - nam Bó, 79 - na . Mocheirigh, 255 'Ic .Shimidh, 40 Mangarsta, 271 - nam .Fuaran, 15

Meall na .Sgriodan, 259 - na .Siorramachd, 30 - na .Speireig, 90, 95 - na .Teanga .Fiadhaich, 219 - nan Laogh, 165 - nan Sac, 102 .Meddat, 62 Meig, 156 Meikle .Allan, 43 - .Daan, 26 - Dallas, 27 — **F**erry, 33 - Gluich, 24 - Kin.deace, 53 - Pit.calzean, 51 — .Rhynie, 41 .Tarrel, 47 Mekle . Methat, 62 .Melbost, 264 .Mellon Charles, 236 .Melvaig, 227 Meòir Langwell, 19 A' .Mhaighdean, 239 A' .Mhullagraich, 260 .Miagro, 269 .Mial, 226 .Miasaid, 269, 271 .Miavaig, 272 Mickle Oxgate, 178 Mid Fearn, 30 Mid Ross, xi. Mid.oxgate, 43 Mill.craig, 71 .Milltoun, 123 .Milltown, 81, 123, 156 .Milntown, 63 .Milton, 110, 144, 204 Minch, xiv., lxxiii. Mincius, 157 .Miotag, 244 .Mircavat, 269 .Mircol, 269 Mòin' a' Chrèathair, 199 Mòinteach Eileag, 17 Mol Mór, 217 Mol .Scoraig, 249 .Molagro, 268 Moothill of Cromarty, 126 - .Dingwall, 93 - .Ormond, 133 .Morall, 2 Morangie, 34 Morefield, 255 .Morel, 2 .Mormhoich a' Choire.

219

Mor'oich Cinn-déis, 53, 171 Morrich.more, 36 .Moruisg, 200 Morvich, 171 Moss.end, 119 Mount.eagle, 42 Mount.gerald, 92 Mount.rich, 91 Moy, 105 .Muckernich, 143 .Muckovie, 83 Muie.blaire, 28 Muileann Ach-ràilein, 53 - a' .Chlagain, 277 - an t-Sàil, 139 .Muileann .Luathaidh. 38 Muilt, 222 Muir.alehouse, 133 Muir.ends, 138 .Muirtown, 115, 126, 138 Muiry.den, 131 Mul.buie, 47 .Mulcanan, 215 Mul.chaich, 115 Mul.dearg, 43 .Mullach, 22 Chadha .Mullach a' Bhuidhe, 16 Mulna.fua, 71 .Multovy, 83, xlviii. .Mungasdale, 245 Mun.lochy, 141 Muren, 138 .Naast, 230 .Naidaval, 270 .Nasabhig, 272 .Navity, 125, lxiii. Nead an Eòin, 224 .Neadaclif, 270 Neadavat, 270 Neclacanalych, 38 Nedd, 167 Neidalt, 268 Neidelan, 270 .Neidal, 270 .Neilston, 126 Neimhidh, lxii. Nemetomarus, lxiii. New Tarbat, 63 New.more, 70, lxiii. Newton, 126, 134 New Kelso, 198 Nighean Liath, 220 Nigg, 50, 66 Nigg Rocks, 56, 71 Nona.kiln, 70

.Nostie, 186 No.var, 77 Oape, 19 Ob an Duine, 189 Ob Cheann an t-Saile. 223 Ob.gorm beag, 209
— Làghaich, 217 — mór, 209 Ob na h-.acairseid. 208 - na .Caillich, 217 - na h-.uamha, 206 - .mheallaidh, 209 .Oban, 188 Obbe, 188 .Obbenin, 237 .Obsdale, 71, 78 .Ochil, 103, 148 Ochto.beg, 89 .Ochtow, 19, 89 Oir na Poit, 49 .Oirthir an .Rudha, 220 Dhiabaig, 220 Oitir, 53 .Oitrichean, 38 .Onich, 189 .Openham, 222 Orasay, 266 Ord, 69, 110 Ordan, 5 Ord.hill, 135, 141 Ore, R., 111 .Ormiscaig, 236 Orrin River, 111 Oure Lady Heavin, 43 Oure Lady Well, 43 Our Ladyis Chapell, 43 .Oykell, 17, 103

.Nonach, 189

North .Erradale, 227

.Pabay, 266
.Pabbay, 270
Pàire .Alanais, 75
— a' Bhord Bhuidhe, 248
— an .Leothaid, 132
.Paiteachan, 174
.Palascaig, 189
Parishes, xxvi.
Park, 100
Park.hill, 62
.Parktown, 144
Patt, 189
.Paulfield, 141
.Peallaidh, 88
.Peddieston, 125

.Peiteachan, 144 Peitneane, 200 .Pelaig, 88 Peloponnesus, xxiv. Pentland Firth, xlvi. .Peterburn, 227 Petgerello, 38 Petkenney, 87, xxv. .Petley, 47 Petty, xlvii. Pettyslanis, Petslaw, Piddslaw, 131 Phenish, 269 .Phipsfield, 59 Picts, xlv. Pit.almit, 200 Pit.calnie. 51, 276 Pit.connoquhy, 131 Pit.culzean, 51 Piteng.lassie, 94 Pit.faed, 46 Pit.fuir, 65, 135 Pit.glassie, 94 Pit.hogarty, 34 Pit.kerrie, 41 Pit.lundie, 140 Pitma.duthy, 59 Pit.nellies, 33 .Pladaig, 188 Pladda, 189 Plaids, 34 Platach-Nast, 230 Platach Thuirneig, 235 Plat.chaig, 129 .Platcock, 129 Ploc, 211 Ploc an Doire, 211 .Plockton, 187 Plotcok, 129 .Ploverfield, 145 .Plubag, 276 .Plucaird, 235 Pol.bain, 259 Pol.glass, 258 Polin.turk, 28 .Pollachar Mór, 238 Beag, 238 Poll a' . Bhàthaidh, 62 - a' Bhior, 204 - a' Chapuill, 2 - a' Choire, 112, 256 - a' .Mhucainn, 77, 83 - an Doirbh, 226 - an .Donnaidh, 2 - -an-.tarie, 189 an t-Slugaid, 2 - Bhócaidh, 9 - Cas.gaibhre, 20

Poll .Chreadhaich, 203 - .Druineachen, 200 - Da.ruigh, 254 - na Clàr, 82, 89 na Cuile, 80, 83 - na Muic, 2 nam morbh, 82 .Pollag .Aitionn, 82 Polla.gharry, 26, 274 .Pollo, 65 Pollograyscheak, 74 Poll Ruadh, 82 Poll Uidhe a' Chrò, 234 Pol.nicol, 64 Poltak, 38 Pookan.draw, 134 Pool.ewe, 230 .Porin, 155 Port a' .Chaisteil, 48 — a' Bhaist, 49 - a' Chait, 45 - a' Chuilinn, 187 an Ab, 41 - an Druidh, 57 - an Eòrna, 187 an. Fhaithir Mhóir, 221 an t-Saoir, 216 an t-. Seobhaig, 217 - Buckie, 45 - Henderson, 222 'ie Ghille Chaluim Ràrsaidh, 210 - na .Baintighearna, 44 Lair, 212 Portin.coulter, 279 Port.lich, 65 Portma.homack, 46 Port na Cloiche, 49 - na h-Eile, 226 - Nach.breacaidh, 276 Portna.grigack, 49 nan Amall, 228 Portarecroft, 146 Portnawest, 49 Port Uilleim, 46 Poul.fock, 42 .Poyntzfield, 123 Preas, liii. Preas Ma-Ruibh, lxi. Preas Mor. 232, 247 nam Bodach, 247 Preis.chachleif, 59 Priest.hill, 65 Priest Island, 39, 260 .Putharam, 265 Putharamar, 265 .Putharol, 265

Quarryfield, 139 .Queebec, 38

Raanich, 23 Raddery, 130 Raitts, 172 Ra.more, 23 .Ranish, 269 .mannoch, 101 Raoideas, 140 Raoinavat, 272 Raon a' Chlaidh, 248 Raona.chroisg, 253 .Raonadail, 265 Raon na . Ceapaich, 248 .Rapag, 256 Ra.richie, 51 Rasay, 161 Rassel, 216 Ratagan, 172 Rathan, 210 .Rathanan, 211, xxxii. Rawcharrache, 74 .Redburn, 78 Red.castle, 142, xviii. .Redfield, 136 Red Point, 220 Reiff, 260 Renmasrycshe, 47 Re.quill, 26 Reraig, 188 Re.solis, 120 Re.vochan, 198 Rewchlaschenabad, 74 Rhi.dorroch, 254 Rhein.down, 107 Rhi.reavach, 248 Rhi.cullen, 70 Rhi.breac, 24 Rhi.dorach, 53, 61, 89 Rhi.lonie, 21 Rhi.roy, 251 Rhives, 64, 134 Rhu.roin, 208 Rhynie, 41 Riask.more, 70 Ri.fleuche, 61 Righ an .Talla Dheirg. Ki.gollachy, 234 Ri.harrald, 59, 60 Rihindow, 50 .Rinavie, xlviii. Riochan, 182 Ri.saurie, 74 Risay, 266

River Bran, 165

- Mhaôil Mhoire, 228

River Creed, 264 Ruigh . Dreighean, 80 – na Mèinn, 5 - Lair, 196 Ling, 183 Ruigh.grianach, 262 Kirkaig, 262 Ru.nos, 231 - Polly, 261 Rochani, 49 .Russel, 216 .Ryefield, 117, 144 .Rockfield, 46 Rye.flat, 131 .Rogie, 101, l. .Roineval, 267 Sàil Liath, 243 Roinn an Fhaing Mhóir, - Marcasaidh, 163 na Beinne Bige, 218 206 Roishnish, 269 St Duthus' Well, 127 St John's Port, 49 .Rona, 266 Ros . Muileach, xx. St Martins, 120 Rose.bank, 70 .Salachar, 187, 205 Rose.farm, 126 Sale, 171 Rose.haugh, 131 .Sallachy, 8, 187 Rose markie, 128 .Saltburn, 69 .Rosgil, 269 .Sanachan, 193 Rosie, 161 Sand, 205, 238 .Roskill, 138 .Sandavat, 272 Ross.keen, 69 .Sandwick, 270 Rostabrichty, 123 .Saothair, 238, 255 .Sardale, 204 .Saraig, 172, 220 .Rosaidh, 266 Rosmul, 268 .Rosnavat, 268 Sasan, 229 Ros.neath, lxiii. Sauchieburn, 8 Rosnish, 268 .Scailleir, 271 Ross, xxi. .Scalpaidh, 188 Rossay, 268 .Scaravat, 272 Scardroy, 156 Scarista, 271 Rossol, 268 Rowna, karne, 47 Rownaknoksenidis, 47, Scatwell, 149 49 Scone, 148 Royeindavoir, 47 .Scotsburn, 67 .Ruadh-stac, 197 Seafield, 46, 193 .Ruarach, 178 Seanachreag, 187, 244 Rudh' Ard a' .Chadail, .Sean-bhaile, 227, 243 255 Seann Bhraigh, 170 a' .Chamais Ruaidh, .Seansgeir, 228 206 .Searrach, 233 an Dùnain, 258 Seavat, 272 Rudha an t-Sàsain, 229, Second Coast, 238 280 .Seilibhig, 272 Seipeil Donnain, 193 Dubhard, 258 - na Cóigich, 261 - .Odhar, 94 — na Fearna, 206 Seòlaid, 221 Sergandcroft, 146 - na Guaille, 205 — na Mòine, 205, 245 .Sgaoman, 169 .Sgaothach, 15 – na Sgarbh, 26 - nan .Uamhag, 203 .Sgarbh-sgeir, 271 Sgàrdan nan Cùileag, 195 Nòis - Réidh, 228 Sgeir an Edin, 206 - Robhanish, 270 - an t-Salainn, 216 an .Trithinn, 220 Rue.more, 187 Ruigh Breac, 27, 191 - Bhùra, 230

Ruigh Cruaidh, 20

Sgeir Neo.ghluasadach, 260 .Ribhinn, 260 .Sgianalt, 268 Sgiobacleit, 268 .Sgiobadal, 271 .Sgiopa-geodha, 271 .Sgiogarsta, 271 egire Mhartuinn, 120 Sguataig, 229 .Sgonnan Mor, 17 Sgor a' .Chaoruinn, 79 .Sgoraig, 249 Sgorr a' .Chadail, 211 - a' Chléi', 89 Sgùman, 222 Sgurr a' .Bhealaich Dheirg, 174 Sgurra'. Chaorachain, 213 - a' .Chaoruinn, 159
- a' Ghlas .Leathaid, 160 — a' .Mhuilinn, 160 — an .Airgiod, 178 - an .Lochain, 174 - Beag, 174 - nan .Cisteachan Dubh, 173 Coire na Fèinne, 174 .Gaorsaig, 182 - 'Ic . Mharrais, 175 _ .Marcasaidh, 163 - Mór. 168 - Ruadh, 197 _ nam .Feartag, 200 _ na .Bana-mhorair, 215 ... na .Mor'oich, 173 - nan Càrnach, 173 - nan .Ceannaichean, 159 .Cisteachan າາຂກ Dubh, 173 nan .Conbhair, 159 - nan .Saighead, 173 — na' Spàinnteach, 173 _ nan .Conbhairean, 174 — nan Clach, 168 - Ouran, 173 .Ronnaich, 160 - Udhran, 173 Sgurra .Fiona, 243 Ruadh, 243 .Shadir, 270 Shantullich, 138 Shandwick, 50, 62 Shaw Park, 135

.Shawbost, 264

Sron a' Charr, 222

.Shenavall, 243 .Shetland, lx. .Sheshader, 270 .Shiant Isles, lxiv. .Shildinish, 271 .Shieldaig, 208, 225 .Shoais, 270 Sian na h-Eileig, 237 Sildam, 271 .Sithean .Ruarach, 16 - a' Choin Bhain, 73 Skardy, 38 Skiach, 89 .Skibberscross, lv. .Skinnertown, 48 Skotlandfjordr, xiv. Slaga.harn, 139 .Slaggan, 237 .Slattadale, 231 .Sligo, 140 Slioch, 233 Sloggake, 22 Sludach, 127 .Slugan .Domhain, 136 .Slumbay, 194 Smertae, xii. .Smithstown, 227 Smithycroft, 146 .Smiuig, 272 .Smiuthaig, 229 .Smiorsair, 233 .Socach, 14, 78, 90 .Soray, 270 Souter Head, 126 .Souters, 126 South .Erradale, 221 Soval, 270 Sovat, 270 Sow of Athole, 83 .Spardan nan Gobhar, 57 .Spean, I. Spey, l. .Spidean a' Choire Leith, 211 .Spidean a Ghlais-tuill, 243 Spittal, 144 Spuic .Nighean .Thormaid, 218 Srath-.cuillionach, 11 - -. fhliuchaidh, 139 - Maol-.Chaluim, 202 - na .Frangach, 72 - na Sealg, 243 - Phollaidh, 261

- Seasgaich, 16

- a' Mhàis, 207 - an .Iarruinn, 206 -gorm, 165 Gun .Aran, 14 - na .Ceannmhoir, 207 - na Coite, 9 - na .Frianaich, 158 - nam Mult, 222 na .Saobhaidhe, 11, 111 - 'n .ùgaidh, 8 Sruth na .Lagaidh, 251 .Stacsavat, 272 .Stattic Point, 245 .Stangraidh, 266 .Staonag, 213 .Stathanis, 269, 271 Stavek, xviii. .Steinish, 269 Steollaidh, 45 Stirk.hill, 229 Stirrup Mark, 219 .Stittenham, 72 Stockford, xx. Stoney. blather, 46 Stoneyfield, 70 Stornoway, 272 Stac .Chaoruinn, 249 Straith.fairne 22 Strandavat, 272 Strath, 226 - a' .Bhathaich, 215 Strathan, 195 Strathan.more, 236 Strath.asgag, 189 Strath.beg, 246 Strath.bogie, 209 Strath Bran, 165 - Conon, 149 - Cromble, 169 - .miglo, 157 - More, 251 - na Sealg, 243 Strath.peffer, 98 Strath of Pit.calme, 52 .Rannoch, 101 Strath.rory, 68, 84 Strath.rusdale, 73, 84 - .Terry, 162 vaich, 164
Strathy, 72, 187
Strome, 194, xix. Strome.ferry, 188 Strona.chro, 107 Strone, 80, 163 Strone.more, 50

Stron.garve, 89
Struie, 28
"Suaineagadail, 265
"Suaineagadail, 267
"Suardal, 267
"Suardal, 265
"Suddy, 136, xliv.
Suidh Ma-Ruibh, lxii.
"Sulven, lvi.
"Suidheachan Fhinn, 243
Sh il. Bh, 54
— Mill a' Chrò, 235
"Sulishader, 270
Sulven, lvi.
Summer Isles, 259
Sunny Brae, 119
"Swanibost, 265
"Swordale, 87, 269
"Syal, 9
"Tabac, 264
"Tabost, 265

.Taclete, 269 .Tagan, 231, lvi. Tain, 32 .Talich, 42 .Talla, 250 Talladale, 231 Tally.sow, 77 .Tanera, 259, 2 Tannray, 259, 268. Tao'udal, 195 .Tarbat, 45 - Ness,, 45 Tarbh, 221 .Tarlogie, 33 Tarradale, 103 Tarrayay, 272 Tarrel, 47 .Tarstavat, 272 Tarvie, 162 Tea.blair, 137 Tea.chatt, 89 .Teallach, 243 .Teampall .Earach, 48 .Teamradal, 197 Teana.callich, 154 Teana.criech, 110 Teana.fruich, 106 Teana.gairn, 117 Teana.huig, 143 Teana.lick, 111 Tean.dallan, 92 Tean.dalloch, 107 Tean.dore, 117, 137, 140 .Teanga .Fhiadhaich, 194 Tean.ord, 87 Tean.inich, 76

Tea.wig, 137 Tea.set, 116 Templand, 135 Tens.field, 111 Thesklaris, 38 Three Kings, 54 Tigh a' .Mholain, 178 _ a' Mhuilinn, 136 - an t-Sluic, 139 .Tighearna, 271 Tighernach, 85 Tigh.mhadaidh, 4 Tighna.filine, 236 Tigh na h-.Irich, 140 Tighn.innich, 122 Tigh na h-Innse, 119 — na .Plucaird, 235 .Tobar a' Bhaile Dhuibh, 40 a' Bhaistidh, 55 _ a' .Chlaidheimh, 56 - a' Chòirnell, 55 _ .Alaidh .Bhodhsa, 55 - an Tuire, 176 Cadh' an Ruigh, 56 _ .Chragag, 133 - .Cormaig. 54 - Cnoc .Coinnich, 54 .Dringaig, 228 - Dùn Agath, 56 _ .Eathain Bhaist, 55 _ Mo-.Chalmaig, 46 _ Mhoire, 79 - na .Baintighearna, 44 _ na Coille, 51, 55 — na h-éiteachan, 56 - na h-Iù, 54 — nan Geala móra, 55 nan .Gobhar, 42 Tobarnaya.gor, 42 .Tobar na' Muc, 56 - nam Puill Lin, 55 _ na Slainte, 50, 56 — Séin .Sutharlain, 55 - Suardalain, 40 Tober.churn, 123 Toberinteir, 74 Tokach, 22 Toll, 268 .Tollaidh, 73, 105, 180, 231

.Tollar, 268 .Tollie, 73, 105, 180, 231 Toll Ligh, 168 Toll Muic, 165 Toll nam Biast, 218. Toll .Raoiridh, 49 Tollie Mylna, 73 Tolly, 73, 105, 180, 231 Tolsta, 271 Tom.ban, 165 Tom .Phutharol, 265 .Tomich; 70 .Torastaigh, 271 Tore, 118, 143 Tore. lean, 60 Tor.mulick, 111 Torna.brock, 65 Torna.press, 192 Torr & Bhil, 27 _ a' Bhiod, 230 _ na h-. Iolaire, 198 . — nan Clàr, 194 Torra Cadaidh, 244 Torran, uti Torran .Cuilinn, 197 — na Clè, 230 — Shios, 51 - Shuas, 51 Тоггау, 264 Torridon, 210 Torr.luinnsich, 171 Torr.michaell, 21 Torr na .Cathrach, 247 - Fhionnlaidh, 216 Torr .Oigean, 8 Torris Trean, 109 Toscaig, 203 .Totaig, 173 Toul.vaddie, 47 .Tourie.lum, 135 Traigh .Chumil, 269 .Triubhais, 77 .Tromie, 128 Tulach .Ard, 178 Tulchainn, 198 .Tullich, 41, 66, 141, 198 .Tulloch, 94 Tunna Bheag, 218 .Tungavat, 272 Turnaig, 235 .Tympane Myln, 99

.Uags, 203 Unimh Shianta, 206 Uaimn .Ulabha, 187 Uamh .Fhreacadain, 222 Uchdan, 80 Uchd an to.Sat.ail, 171 .Udsle, 125 .Udrigle, 238 Uidh, 223 · Uidh .Phlubach, 225 Uig, 78 Uisge Dubh, 24 .Ulladale, 61, 67, 100, 266 Ullapool, 254 Ullava, 187 .Ullavat, 272 .Ungashader, 270 .Urard, 212 Urquhart, 113 .Urranan, 271 .Urray, 104 .Ussie, 105

.Valasay, 266 Varar, xii. .Vatersay, 266 .Vatisker, 271 Vernemetis, lxii. .Vuya, 266

Walter's Seat, 50 Wardlaw, xix. Wellhouse, 145 Wester Ballano, 123 Wester Fearn, 30 Wester Ross, xi. .Weston, 131 Westray, 23 White.bog, 126 Whitegate, 137 Whiteness, 36 White.wells, 144 Wilk.haven, 45 Williamstown, 125 Wood.head, 122 .Woodlands, 279 Wood.side, 131


Yair.head, 139

	·	

. . . .







DATE DUE				

STANFORD UNIVERSITY LIBRARIES STANFORD, CALIFORNIA 94305-6004

